

COUNTY OF HUMBOLDT

PLANNING AND BUILDING DEPARTMENT CURRENT PLANNING DIVISION

3015 H Street, Eureka CA 95501 Phone: (707)445-7541 Fax: (707) 268-3792

Hearing Date:	October 21, 202	1
---------------	-----------------	---

To: Humboldt County Planning Commission

From: John H. Ford, Director of Planning and Building Department

Subject: McGuire, Coastal Development Permit

Application Number PLN-2021-17292

Assessor's Parcel Number (APN) 306-024-004

6766 West Avenue, Fields Landing

Table of Contents		Page
Agenda Item Transmitto Recommended Action Draft Resolution	al and Executive Summary	2 3 4
Maps Location Map		7
Attachments		
Attachment 1: Rec	ommended Conditions of Approval	8
Attachment 2: App	olicant's Evidence in Support of the Required Findings	11
A S	iite Plan	12
B F	Floor Plan with Elevations	13
Attachment 3: Refe	erral Agency Comments and Recommendations	16

Please contact Logan Shine, Contract Planner, at 707-671-6844 or by email at Logan@landlogistics.com, if you have any questions about the scheduled public hearing item.

AGENDA ITEM TRANSMITTAL

Hearing Date	Subject	Contact
October 21, 2021	Coastal Development Permit	Logan Shine,
		Contract Planner

Project Description: Coastal Development Permit for the demolition of an existing 1,700 square-foot residence, existing fence, and the construction of a new residence. The new 2-story residence would consist of a 788 square foot garage with a 788 square foot 1 bedroom accessory dwelling unit above. This new structure will be built adjoining an existing 960 square-foot garage/shop which will remain on site.

Project Location: The project is located in the Fields Landing area of Humboldt Bay, on the west side of West Avenue, approximately 40 feet from the intersection of Central Avenue and West Avenue, on the property known as 6766 West Avenue.

Present Plan Land Use Designations: Residential Low Density (RL). Humboldt Bay Area Plan, 2017 General Plan. Density: 1-8 units per acre, Slope Stability: Relatively Stable (0).

Present Zoning: Residential Single Family (RS-5).

Record Number: PLN-2021-17292

Assessor's Parcel Number: 306-024-004

ApplicantOwnerAgentsGerald McGuireGerald McGuireMarvin Chapman PE1545 PeninsulaP.O. Box 322P.O. BOX 2756Arcata, CA 95521Fields Landing, CA 95537McKinleyville, CA 95519

Environmental Review: Project is exempt from environmental review per Section 15303(a) – New Construction or Conversion of Small Structures, of the CEQA Guidelines.

State Appeal Status: Project is appealable to the California Coastal Commission.

Major Issues: None

MCGUIRE COASTAL DEVELOPMENT PERMIT

Record Number: PLN-2021-17292 Assessor's Parcel Number: 306-024-004

RECOMMENDED COMMISSION ACTION:

- 1. Describe the application as part of the Consent Agenda.
- 2. Survey the audience for any person who would like to discuss the application.
- 3. If no one requests discussion, make the following motion to approve the application as a part of the consent agenda:

Find the project exempt from environmental review pursuant to Section 15303(a) of the State CEQA Guidelines, make all of the required findings for approval of the Coastal Development Permit, based on evidence in the staff report, and adopt the Resolution approving the McGuire project subject to the recommended conditions.

Executive Summary: Coastal Development Permit for the demolition of an existing 1,700 square-foot residence, existing fence, and construction of a new residence. The new 2-story residence would consist of a 788 square foot garage with a 788 square foot 1 bedroom accessory dwelling unit above. This new structure will be built adjoining an existing 960 square-foot garage/shop which will remain on site.

RECCOMENDATION: Based on a review of Planning Division reference sources and comments from all involved referral agencies, Planning staff believes that the applicant has submitted evidence in support of making all of the required findings for approval of the Coastal Development Permit.

ALTERNATIVES: Several alternatives may be considered:

1) The Planning Commission could elect to add or delete conditions of approval; 2) The Planning Commission could recommend denial of the proposed Coastal Development Permit if it finds that the submitted evidence does not support making all of the required findings. Planning Division staff is confident that the required findings can be made based on the submitted evidence and subject to the recommended conditions of approval. Consequently, planning staff does not recommend further consideration of these alternatives.

RESOLUTION OF THE PLANNING COMMISSION OF THE COUNTY OF HUMBOLDT

Resolution Number 21-Record Number PLN-2021-17292 Assessor's Parcel Number: 306-024-004

Resolution by the Planning Commission of the County of Humboldt certifying compliance with the California Environmental Quality Act and conditionally approving the McGuire Coastal Development Permit.

WHEREAS, Gerald McGuire submitted an application and evidence in support of approving a Coastal Development Permit for the demolition of an existing 1,700 square-foot residence, existing fence, and construction of a new residence, and accessory dwelling unit and garage. (APN 306-024-004); and

WHEREAS, the County Planning Division has reviewed the submitted application and evidence and has referred the application and evidence to involved reviewing agencies for site inspections, comments and recommendations; and

WHEREAS, the project is categorically exempt from environmental review pursuant to Section 15303 (e) of the California Environmental Quality Act (CEQA) Guidelines; and

WHEREAS, the Humboldt County Planning Commission held a duly-noticed public hearing on October 21, 2021, and reviewed, considered, and discussed the application for a Coastal Development Permit and considered all evidence and testimony presented at the hearing.

Now, THEREFORE BE IT RESOLVED, that the Planning Commission makes all the following findings:

1. **FINDING**: **Project Description**: The application is a Coastal Development Permit for the

demolition of an existing 1,700 square-foot residence, existing fence, and construction of a new residence. The new 2-story residence would consist of a 788 square foot garage with a 788 square foot 1 bedroom accessory dwelling unit above. This new structure will be built adjoining an existing 960 square-foot garage/shop which will remain on site.

NCE: a) Project File: PLN-2021-17292

EVIDENCE:

2. FINDING: CEQA. The requirements of the California Environmental Quality Act have

been complied with.

EVIDENCE: a) Project is exempt from environmental review per Section 15303(a) - New

Construction or Conversion of Small Structures, of the CEQA Guidelines

FINDINGS FOR THE COASTAL DEVELOPMENT PERMIT

3. FINDING The proposed development is in conformance with the 2017 County

General Plan and Humboldt Bay Area Plan.

EVIDENCE

This designation, RL, is used for areas suitable for residential use where urban services are available or are anticipated to be available. Single family units on individual lots are the dominant use, but the designation can accommodate a mix of housing types including townhouses and commonwall clustered units, as well as the proposed accessory dwelling unit. The current use is primarily residential. The proposed demolition and development will allow for continued residential use at the project site. Therefore, the project is in conformance with the County General Plan.

4. FINDING

The proposed development is consistent with Humboldt Bay Area Plan (HBAP).

EVIDENCE

- a) The land use designation for the parcel within the HBAP conforms with the General Plan land use designation.
- b) HBAP Section 4.10(A) states the purpose of the RL urban land use designation is to maximize effective use of limited urban lands and promote concentration of urban residential use where public services and overall community design make this both feasible and desirable.

5. FINDING

The proposed development is consistent with the purposes of the existing Residential Single Family (RS-5) zone in which the site is located, or when processed in conjunction with a zone reclassification, is consistent with the purposes of the proposed zone.

EVIDENCE

- a) The parcel currently includes existing residential use. The proposed development to occur after the demolition of an existing residence, fencing surrounding the project parcel, and construction of a new residence, will continue residential use of the parcel.
- b) The proposed residential development will conform with all required setbacks and maximum building height standards of the RS-5 zone, with respect to ground coverage (maximum is 35%), the project reduces the percentage of structural ground coverage from approximately 74% to 48% total coverage.

6. FINDING

The demolition of an existing 1,700 square-foot residence, existing fence, and construction of a new residence will not be detrimental to the public health, safety, or welfare or materially injurious to properties or improvements in the vicinity.

EVIDENCE

- a) Construction of the new residences and garage structure will be required to comply with all applicable County-adopted building codes.
- b) Demolition of an existing fence in the County Road easement will comply with the Public Works memo dated June 29, 2021, to address fencing constructed in the right-of-way.

7. FINDING

The proposed development does not reduce the residential density for any parcel below that utilized by the Department of Housing and Community Development in determining compliance with housing element law.

EVIDENCE

a) The parcel's General Plan land use designation Residential Low Density (RL) and zoning Residential Single Family (RS-5) allow residential use. The RS-5 zoning only allows for single family residential use, accessory dwelling unit, and residential accessory use. The project proposes demolition of an existing residence and fence to construct a new residence that will be built adjoining an existing shop. The project will not negatively impact compliance with Housing Element law.

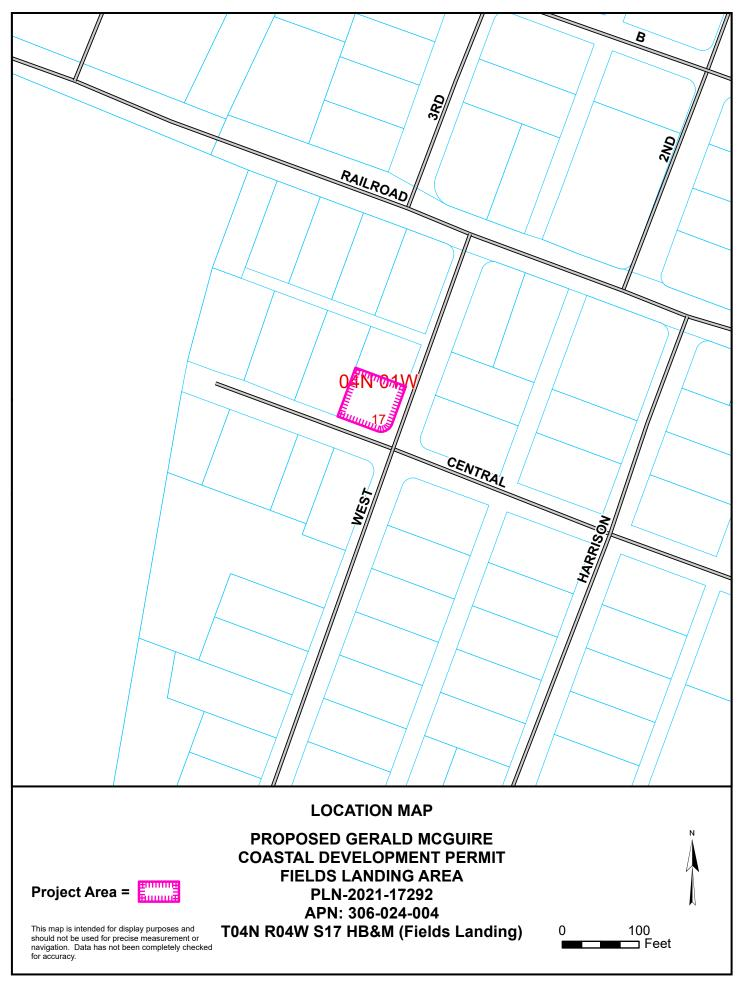
DECISION

NOW, THEREFORE, based on the above findings and evidence, the Humboldt County Planning Commission does hereby:

- Adopt the findings set forth in this resolution; and
- Conditionally approves the McGuire Coastal Development Permit, based upon the Findings and Evidence and subject to the conditions of approval attached hereto as Attachment 1 and incorporated herein by reference; and

Adopted	after review and consideration	on of all the evidenc	ce on October 21, 2021.
The motion	n was made by COMMISSIOI and the following ROLL		and second by COMMISSIONER
AYES:	COMMISSIONERS:		
NOES:	COMMISSIONERS:		
ABSENT:	COMMISSIONERS:		
ABSTAIN:	COMMISSIONERS:		
DECISION:			
foregoing	,	ord of the action ta	County of Humboldt, do hereby certify the ken on the above-entitled matter by said
	 John For	d, Director	

Planning and Building Department



ATTACHMENT 1

RECOMMENDED CONDITIONS OF APPROVAL

APPROVAL OF THE COASTAL DEVELOPMENT PERMIT IS CONDITIONED ON THE FOLLOWING TERMS AND REQUIREMENTS WHICH MUST BE SATISFIED BEFORE THE COASTAL DEVELOPMENT PERMIT CAN BE FINALIZED.

A. General Conditions

- 1. The applicant is responsible for obtaining all necessary County and State permits and licenses, and for meeting all requirements set forth by other regulatory agencies.
- 2. The applicant is required to pay for permit processing on a time and material basis as set forth in the schedule of fees and charges as adopted by ordinance of the Humboldt County Board of Supervisors. The Planning and Building Department will provide a bill to the applicant after the decision. Any and all outstanding planning fees to cover the processing of the application to decision by the Hearing Officer shall be paid to the Humboldt County Planning Division, 3015 "H" Street, Eureka.
- 3. The Applicant is responsible for costs for post-approval review for determining project conformance with conditions. A deposit is collected to cover this staff review. Permit conformance with conditions must be demonstrated prior to release of building permit or initiation of use and at time of annual inspection. A conformance review deposit as set forth in the schedule of fees and charges as adopted by ordinance of the Humboldt County Board of Supervisors (currently \$750) shall be paid within sixty (60) days of the effective date of the permit or upon filing of the Compliance Agreement (where applicable), whichever occurs first. Payment shall be made to the Humboldt County Planning Division, 3015 "H" Street, Eureka.
- 4. A Notice of Exemption (NOE) will be prepared and filed with the County Clerk for this project in accordance with the State CEQA Guidelines. Within three days of the effective date of permit approval, it is requested that the applicant submit a check or money order for the required filing fee in the amount of \$50 payable to the Humboldt County Clerk/Recorder. If this payment is not received within this time period, the Department will file the NOE and will charge this fee to the project.
- 5. Within 60 days of the effective date of permit approval, the applicant shall execute a Compliance Agreement with the Humboldt County Planning and Building Department detailing all necessary permits and infrastructure improvements. The agreement shall provide a timeline for completing all outstanding items. All activities detailed under the agreement must be completed to the satisfaction of the Planning and Building Department before the permit may be finalized and no longer considered provisional.
- 6. The approved building plans shall meet all applicable fire codes, including fire suppression infrastructure requirements deemed necessary for the project by the Building Inspection Division. Sign-off on the Occupancy Permit by the Building Division shall satisfy this requirement.

Project Specific Conditions:

- 7. Per the Department of Public Works Memo dated June 29, 2021:
 - I. Applicant must apply for and obtain an encroachment permit for the construction of a residential driveway(s) on West Road and Central Avenue. [reference: County Code section 411-11 (a)(b)]
 - II. The permit will require the existing driveway aprons to be constructed to Urban Driveway No.

 1 standards to meet ADA compliance. This may require the removal and/ or retrofit of the

PLN-2021-17292 McGuire CDP October 21, 2021 Page 8

- non-compliant aprons to meet ADA compliance. [reference: County Code sections 313-109.1.3.2.5 and 411-51 (b)(3)]. [reference: County Code section 411-1].
- III. All parking required by Code must be constructed prior to occupancy of building or "final" issued for building permit. [reference: County Code section 313-109.1 et seq.]
- IV. Site visibility must be maintained at the driveway entrance(s) and at the intersection of the two County maintained roads. [reference: County Code section 341-1 et seq.]
- V. Applicant shall be responsible to correct any involved drainage problems within the County road right of way to the satisfaction of this Department.
- VI. **FENCES/GATES:** Pursuant to County Code Section 411-11 (j) and California Streets & Highways Code Sections 1481 & 1482, fences are not allowed within the public right of way of County maintained roads. Prior to constructing any fences along (or near) the right of way line, the applicant is advised to consult with the Department of Public Works Encroachment Permit Office at 707.445.7205.

It is important to note that fences constructed outside of the public right of way are still subject to the County's visibility Ordinance (County Code Section 341-1). Fences and gates on private property may need to be setback further to comply with the County Visibility Ordinance. Fences and gates taller than 6 feet may require a building permit. The applicant is advised to consult with the Planning and Building Department - Building Division at 707.445.7245 prior to constructing any fences or gates.

- 8. Per the Humboldt Community Services District Memo dated July 7, 2021:
 - I. GENERAL:
 - 1. Water and sewer service for proposed project is available upon payment of applicable fees.
 - 2. Any existing water and sewer services that will not be utilized for this project shall be abandoned per HCSD Standards at applicant's expense.
 - 3. Any needed relocation of existing water and sewer facilities shall be at applicant's expense.
 - 4. Water and sewer services shall not be located in a driveway.
 - 5. Applicant shall provide a plumbing fixture unit count of the existing onsite structures to HCSD.

II. SEWER

- 1. Prior to any structures being demolished, they are required to be disconnected from the public sewer system. This disconnection is required to be inspected by this office.
- 2. Any new sewer connection is required to be installed per District code and be inspected by this office.
- 3. A sewer lateral clean-out is required to be brought to grade in the sidewalk area on any existing sewer lateral remaining to serve the project.

III. WATER

- 1. A privately owned, maintained, and accessible water shutoff valve is required directly behind the water meter service (behind the sidewalk) per District Standards on the existing water services that will remain.
- 2. Any required fire sprinkler plans are to be submitted to the District.
- 9. The project shall ensure compliance with County flood hazard mitigation through adherence to the project engineer's Flood Elevation Certificate dated August 8, 2021.
- 10. The applicant shall be required to submit Flood Plans for the proposed project.

Informational Notes:

1. If cultural resources are encountered during construction activities, the contractor on-site shall cease all work in the immediate area and within a 50-foot buffer of the discovery location. A qualified archaeologist and the appropriate Tribal Historic Preservation Officer(s) are to be contacted to evaluate the discovery and, in consultation with the applicant and the lead agency, develop a treatment plan in any instance where significant impacts cannot be avoided. Prehistoric materials may include obsidian or chert flakes, tools, locally darkened midden soils, groundstone artifacts, shellfish or faunal remains, and human burials.

If human remains are found, California Health and Safety Code 7050.5 requires that the County Coroner be contacted immediately at 707-445-7242. If the Coroner determines the remains to be Native American, the Native American Heritage Commission will then be contacted by the Coroner to determine appropriate treatment of the remains pursuant to Public Resources Code (PRC) Section 5097.98. Violators shall be prosecuted in accordance with PRC Section 5097.99.

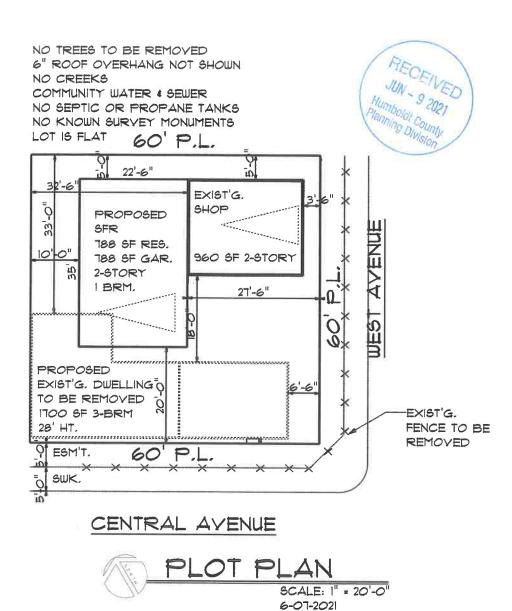
PLN-2021-17292 McGuire CDP October 21, 2021 Page 10

ATTACHMENT 2

APPLICANT'S EVIDENCE IN SUPPORT OF THE REQUIRED FINDINGS

Attachment 2 includes a listing of all written evidence which has been submitted by the applicant in support of making the required findings. The following materials are on file with the Planning Division:

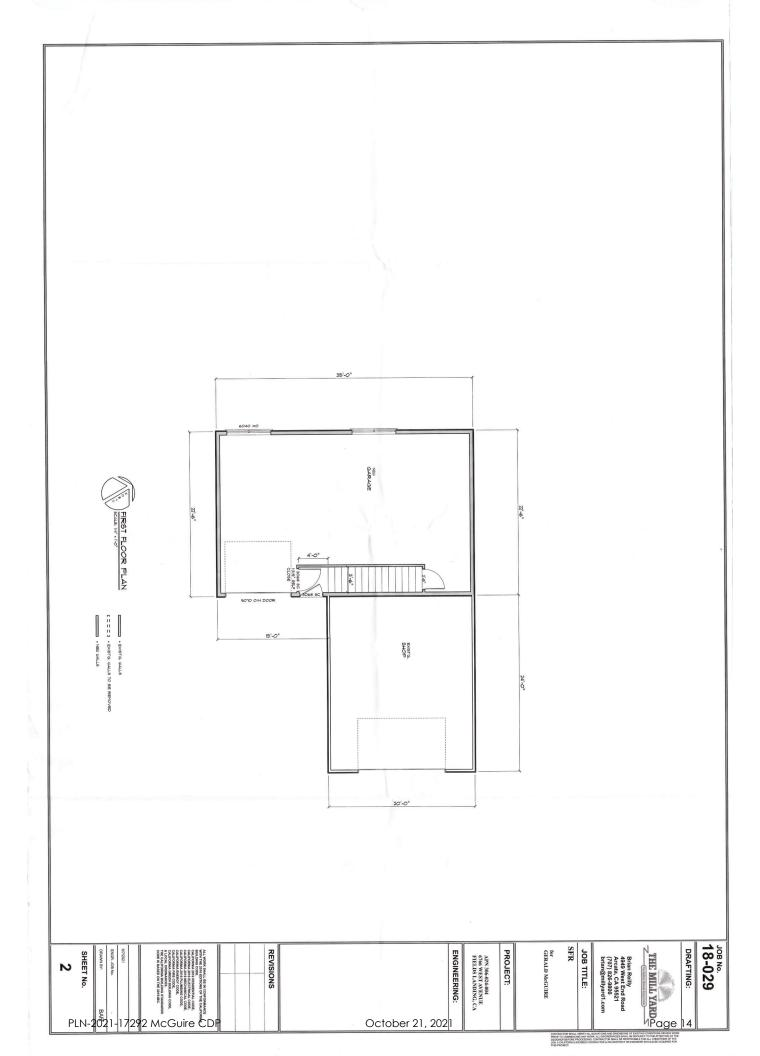
- 1. The name, contact address, and phone number(s) of the applicant. (Application form on file)
- 2. Site plan showing the entire parcel, including easements, existing structures, existing fence proposed for removal, and the location of the proposed structures.
- 3. Construction Plans including Floorplan and proposed Elevations. (Attached)
- 4. Flood Elevation Certificate. (On file)

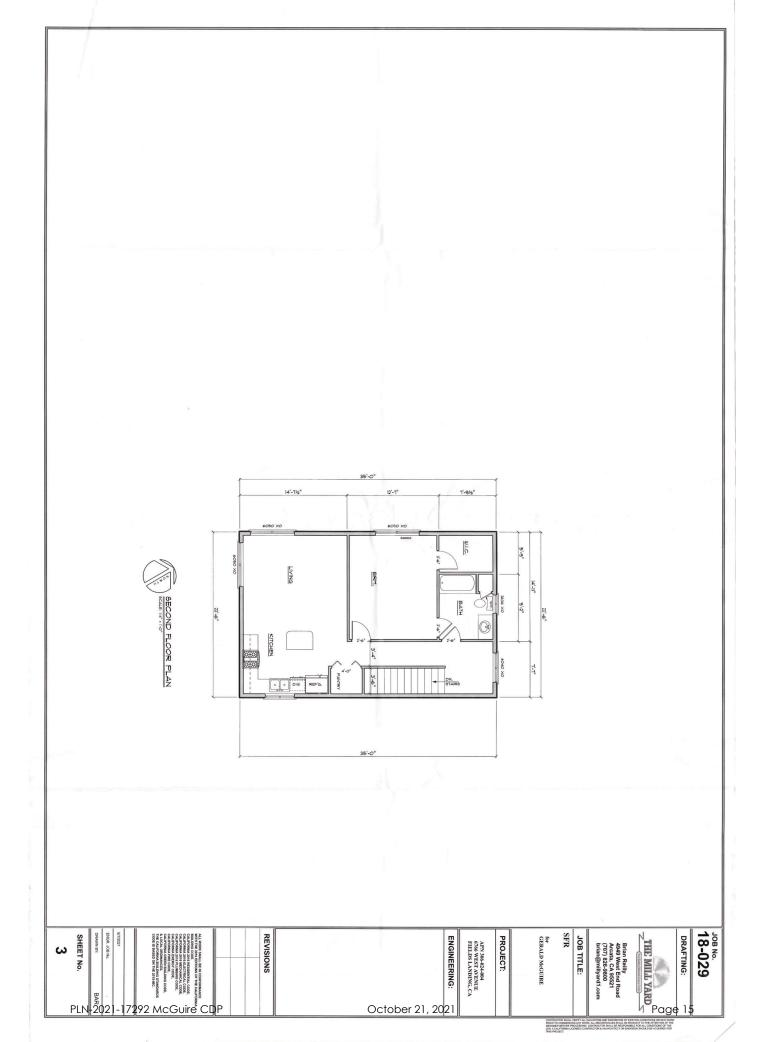


GERALD McGUIRE 1545 PENINSULA ARCATA, CA 95521 (707) 444-2135

PROJECT:
APN 306-024-004
6766 WEST AVENUE
FIELDS LANDING, CA







ATTACHMENT 3

REFERRAL AGENCY COMMENTS AND RECOMMENDATIONS

The project was referred to the following referral agencies for review and comment. Those agencies that provided written comments are checked off.

Referral Agency	Response	Recommendation	Location
Building Inspection Division	✓	Approval	On File
Division of Environmental Health	✓	Approval	On File
Public Works, Land Use Division	✓	Conditional Approval	On File
Humboldt FPD #1		No Response	
CalFire	✓	Approval	On File
Humboldt CSD	✓	Conditional Approval	On File
County Counsel		No Response	
NWIC	✓	Conditional Approval	On File
PG&E		No Response	
North Coast Unified Air Quality		No Response	
Management District California Coastal Commission		No Response	
			O. File
Bear River Band	✓	Conditional Approval	On File
Blue Lake Rancheria	✓	Conditional Approval	On File
Wiyot Tribe	√	Conditional Approval	On File
Code Enforcement	√	Approval	On File