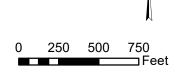


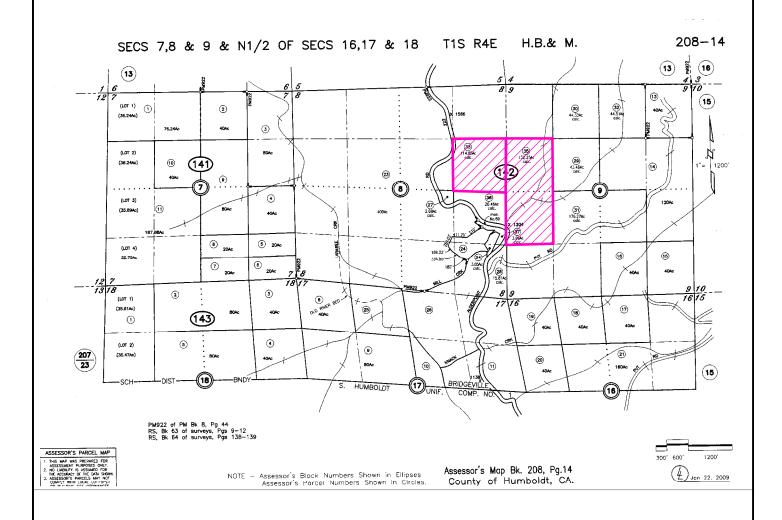
AERIAL MAP

PROPOSED MORRIS
LOT LINE ADJUSTMENT &
JOINT TIMBER MANAGEMENT PLAN
BLOCKSBURG AREA
PLN-2020-16532

This map is intended for display purposes and should not be used for precise measurement or navigation. Data has not been completely checkeT01S R04E S08 & 09 HB&M (Larabee Valley)

Project Area =





ASSESSOR PARCEL MAP

PROPOSED MORRIS LOT LINE ADJUSTMENT & JOINT TIMBER MANAGEMENT PLAN **BLOCKSBURG AREA** PLN-2020-16532

This map is intended for display purposes and should not be used for precise measurement or

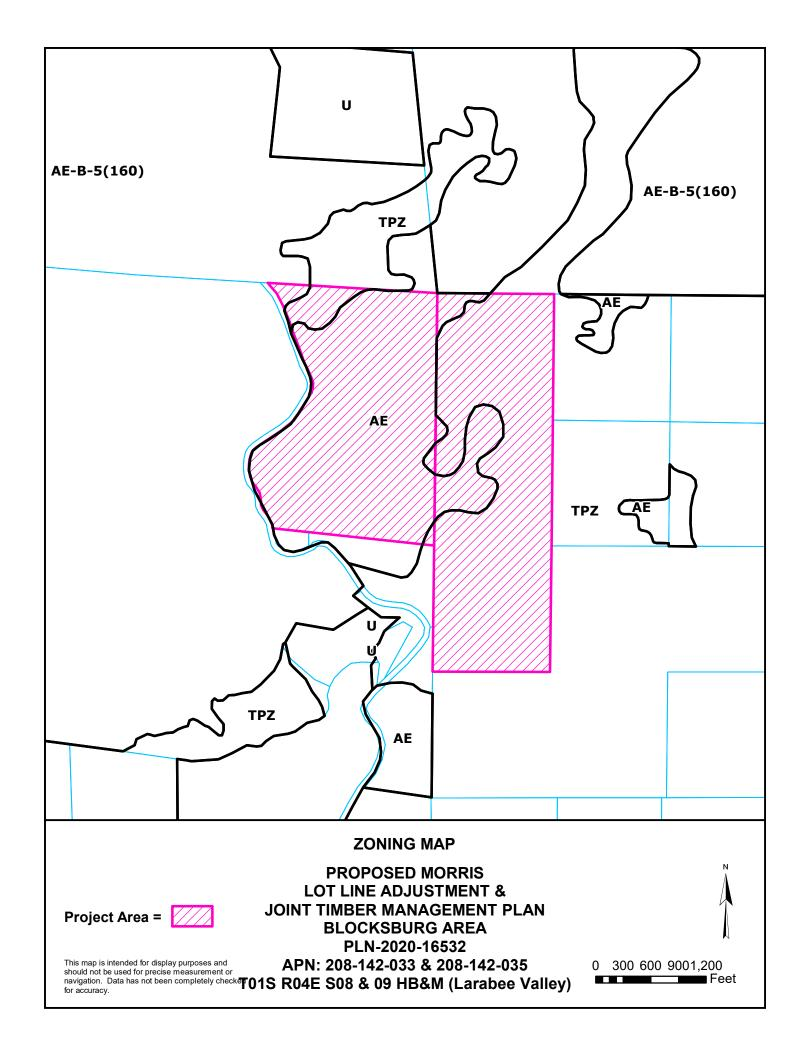
Project Area =

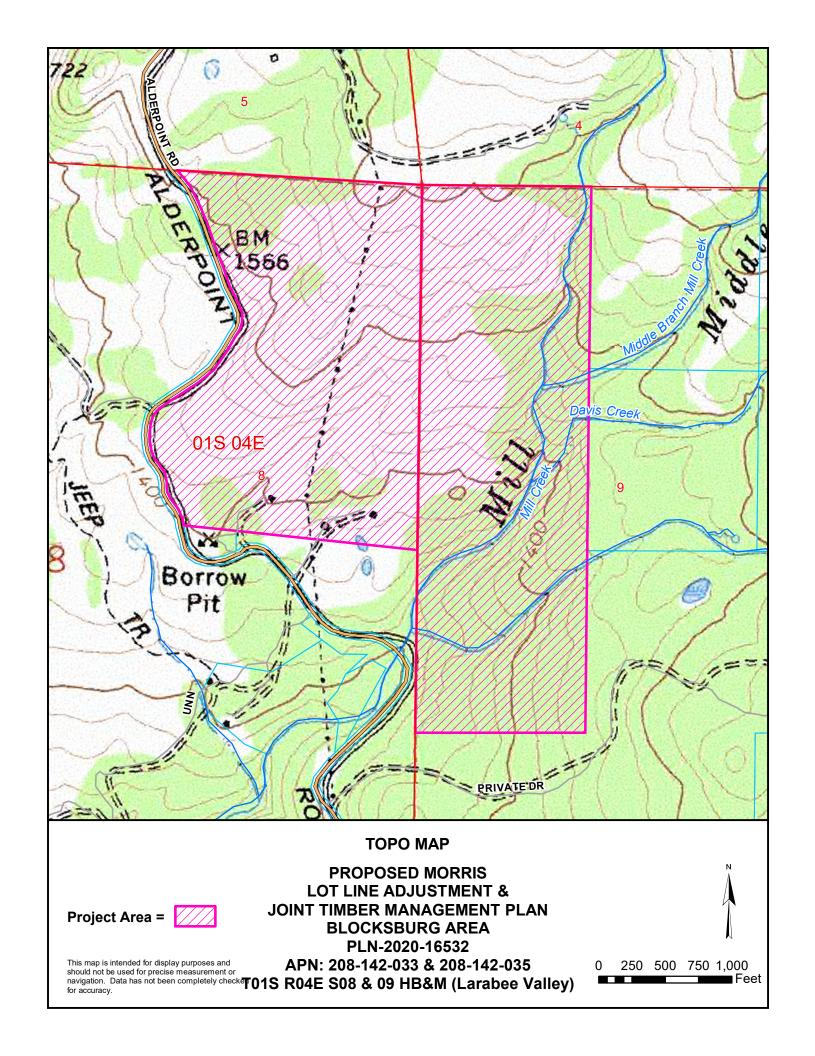
for accuracy.

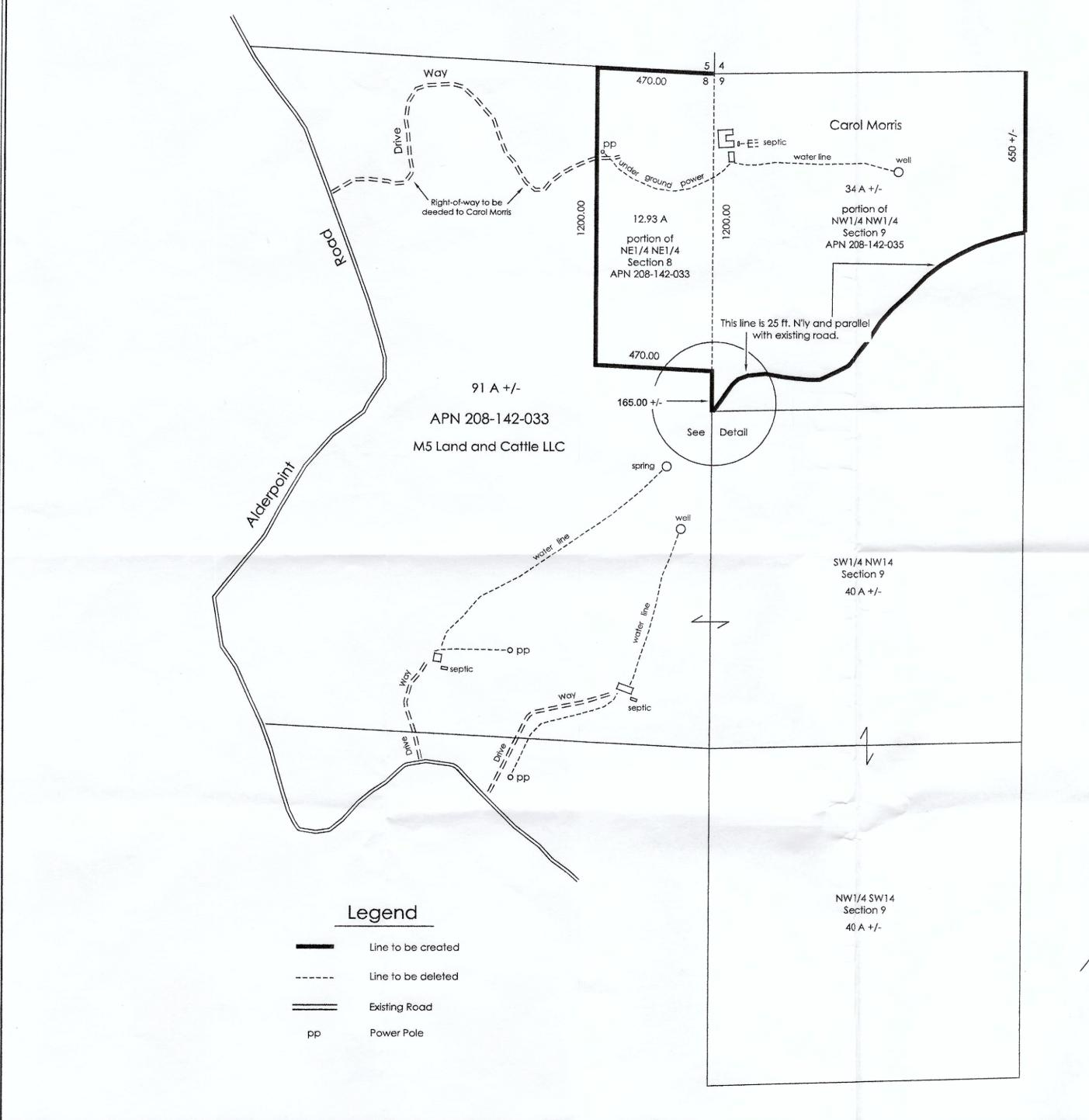
APN: 208-142-033 & 208-142-035 navigation. Data has not been completely checkeT01S R04E S08 & 09 HB&M (Larabee Valley)

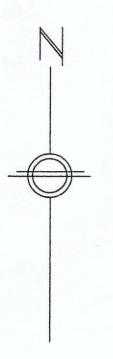


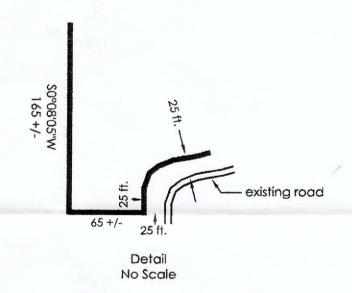
MAP NOT TO SCALE















Michael Harr

Proposed Lot Line Adjustment for Carol Morris and M5 Land and Cattle LLC in Sections 8 and 9 of Twp. 1 South, Rng. 4 East