

COUNTY OF HUMBOLDT



For the meeting of: March 6, 2018

Date:

January 10, 2018

To:

Board of Supervisors

From:

John H. Ford, Director of Planning and Building Department

Subject:

Logan Lot Line Adjustment and Zone Boundary Adjustmen

File No.: APNs 519-252-006 et seq.

Case No.: LLA-16-024, ZBA-16-003

Orick area

RECOMMENDATIONS:

That the Board of Supervisors:

- 1. Introduce Ordinance No. 2594 (Attachment A) by title and waive further reading.
- 2. Open the public hearing and receive the staff report and public comment.
- 3. Close the public hearing and deliberate.
- 4. Make the necessary findings to approve the Lot Line Adjustment (LLA) and Zone Boundary Adjustment (ZBA) and adopt Ordinance No. 2574 (Attachment A) amending Section 311-7 of the Humboldt County Code by reclassifying property in the Orick area (ZBA-16-024; Logan) from Agriculture Exclusive (AE) to Agriculture General with a combining zone specifying a five acre minimum parcel size and Design Review (AG-B-5(5)-D) to conform to the reconfigured lot lines approved with the LLA.

Prepared by	CAO Approva
Trevor Estlow, Senior Planner	
REVIEW: Auditor County Counsel Person	nel Risk Manager Other
TYPE OF ITEM: Consent Departmental X Public Hearing Other	BOARD OF SUPERVISORS, COUNTY OF HUMBOLDT Upon motion of Supervisor Fennell Seconded by Supervisor Wilson Ayes Fennell, Sundberg, Wilson Nays
PREVIOUS ACTION/REFERRAL: Board Order No	Absent Bass, Bohn and carried by those members present, the Board hereby approves the
Meeting of:	Dated: 3(co/18 By: Kathy Hayes, Clerk of the Board

- 5. Direct the Clerk of the Board to give notice of the decision to the applicant/owner, the County Assessor's Office and any other interested party, and direct Planning and Building Department to file a Notice of Exemption pursuant to California Environmental Quality Act (CEQA).
- 6. Direct the Clerk of the Board to publish a summary of the Ordinance within 15 days after adoption of the ordinance by the Board, along with the names of those Supervisors voting for and against the ordinance (Attachment B) and to post in the Office of the Clerk of the Board of Supervisors a certified copy of the full text of the adopted ordinance.

SOURCE OF FUNDING:

The applicant is responsible for all costs associated with the processing of the project. Applicant fees are deposited into Planning and Building Department Current Planning Revenue Account 1100-277-608000.

DISCUSSION:

This project consists of two parts: a Lot Line Adjustment (LLA) and a Zone Boundary Adjustment (ZBA). The LLA will adjust the boundary between four parcels to result in four parcels of 1.33 acres, 0.27 acres, 3.07 acres and 52.4 acres. The ZBA will move the boundary between the AE zone and the AG-D zone to coincide with the adjusted property line. In addition, a B-5 combining zone will be added to ensure consistency with both underlying plan designations.

Required Findings

Section 312-50 of the Humboldt County Code Zoning Regulations, *Required Findings for All Amendments*, amendments may be approved only if the following findings are made:

- 1. The amendment is in the public interest;
- 2. The amendment is consistent with the County General Plan; and
- 3. The amendment does not reduce the residential density for any parcel below that utilized by the Department of Housing and Community Development in determining compliance with housing element law.

Planning Commission Recommendation: Based on the information contained in the Planning Commission staff report (Attachment D), the Planning Commission recommended that the required findings be made and the proposed Lot Line Adjustment and Zone Boundary Adjustment be approved. Furthermore, the project was originally found consistent with the Framework General Plan. Subsequent to the decision by the Planning Commission at their July 13, 2017, the 2017 Humboldt County General Plan was adopted. The project remains consistent with the new plan designations (Attachment F) as the changes to the lands involved with the LLA did not affect the density or allowed uses. Specifically, the Planning Commission found:

- The Zone Boundary Adjustment is in the public interest, and is consistent with a comprehensive view of the General Plan; and
- That the project is exempt from environmental review per Section 15305(a) and Section 15061(b)(3) of the California Environmental Quality Act (CEQA); and

• The findings necessary for approval of the project can be made as indicated in the Planning Commission staff report.

FINANCIAL IMPACT:

There will be no impact on the General Fund. The applicant is responsible for paying all actual costs involved in the processing of the application. This action is consistent with the Board's Strategic Framework through the Board's core roles of enforcing laws and regulations to protect residents.

OTHER AGENCY INVOLVEMENT:

The project was referred to responsible agencies and all responding agencies have either recommended approval or conditional approval.

ALTERNATIVES TO STAFF RECOMMENDATIONS:

Your Board may choose not to approve the project. Planning Division staff believes that satisfactory evidence has been provided in the project record to support making the requisite findings. Therefore, further consideration of this alternative is not recommended.

ATTACHMENTS:

NOTE: The attachments supporting this report have been provided to the Board of Supervisors; copies are available for review in the Clerk of the Board's Office.

Attachment A: Resolution No. [8-18

Attachment B: Ordinance No. **2594**, Exhibit A (map), Exhibit B (legal description)

Exhibit A: Map

Exhibit B: Legal Description

Attachment C: Post-Adoption Summary of Ordinance

Attachment D: Copy of the Planning Commission Staff Report of July 13, 2017

Attachment E: Planning Commission Resolution No. 17-39

Attachment F: General Plan Findings

ATTACHMENT A

Resolution No. 18-18

Certified copy of portion of proceedings, Meeting of March 6, 2018

RESOLUTION NO. 18-18

RESOLUTION TO MAKE THE REQUIRED FINDINGS FOR CERTIFYING COMPLIANCE WITH THE CALIFORNIA ENVIRONMENTAL QUALITY ACT AND APPROVE THE ZONE BOUNDARY ADJUSTMENT TO REZONE PROPERTY IN THE ORICK AREA FROM AGRICULTURE EXCLUSIVE (AE) TO AGRICULTURE GENERAL WITH A COMBINING ZONE SPECIFYING A FIVE ACRE MINIMUM PARCEL SIZE AND DESIGN REVIEW (AG-B-5(5)-D); CASE NUMBERS LLA-16-024, ZBA-16-003 ASSESSOR PARCEL NUMBERS: 519-252-006 ET SEQ.

WHEREAS, the owners submitted an application and evidence in support of approving the Lot Line Adjustment and Zone Boundary Adjustment application; and

WHEREAS, the proposed Zone Reclassification; that is, to rezone lands from Agriculture Exclusive (AE) to Agriculture General with a combining zone for Design Review (AG-D), may be approved if it can be found that; (1) The proposed change is in the public interest; (2) The proposed change is consistent with a comprehensive view of the General Plan; and (3) The amendment does not reduce the residential density for any parcel below that utilized by the Department of Housing and Community Development in determining compliance with housing element law; and

WHEREAS, the County Planning Division has reviewed the submitted application and evidence and has referred the application and evidence to involved reviewing agencies for site inspections, comments and recommendations; and

WHEREAS, the Planning Division, the lead agency, found the project to be categorically exempt per Class 5, Section 15305(a) and Section 15061(b)(3) of the CEQA Guidelines; and

WHEREAS, Attachment 2 of Attachment D in the staff report to the Planning Commission includes evidence in support of making all of the required findings for approving the proposed Lot Line Adjustment and Zone Boundary Adjustment application for Case Nos.: LLA-16-024, ZBA-16-003; and

WHEREAS, the Planning Commission has reviewed and considered said reports and other written and spoken evidence and testimony presented to the Commission during a public hearing on July 13, 2017, and

WHEREAS, at their July 13, 2017 meeting, the Planning Commission recommended the Board make the necessary findings and approve the Lot Line Adjustment and Zone Boundary Adjustment.

NOW, THEREFORE, BE IT RESOLVED, DETERMINED AND ORDERED by the Board of Supervisors, based on Planning and Building Department staff reports, supplemental reports, testimony presented at the public hearing, and having considered the recommendation of the Planning Commission, that the Board:

Certified copy of portion of proceedings, Meeting of March 6, 2018

RESOLUTION NO. 18-18

- 1. Finds that the project to be categorically exempt per Class 5, Section 15305(a) and Section 15061(b)(3) of the CEQA Guidelines, and finds that there is no substantial evidence that the proposed project will have a significant effect on the environment; and
- 2. Makes the findings for the Lot Line Adjustment and Zone Boundary Adjustment as detailed in Attachment 2 of the Planning Commission Staff Report for Case Nos.; LLA16-024, ZBA-16-003 based on the submitted evidence; and
- 3. Approves the Lot Line Adjustment and Zone Boundary Adjustment as recommended by the Planning Commission at their July 13, 2017 meeting for Case Nos.: LLA-I6-024, ZBA-16-003; and
- 4. Adopts the Ordinance amending Section 311-7 of the Humboldt County Code to rezone property in the Orick area from Agriculture Exclusive (AE) to Agriculture General with a combining zone specifying a five acre minimum parcel size and Design Review (AG-B-5(5)-D) in conformance with the mapping prepared for ZBA-16-003 (Logan).

BE IT FURTHER RESOLVED by the Humboldt County Board of Supervisors that:

- 1. The Zone District for the subject property be amended from Agriculture Exclusive (AE) to Agriculture General with a combining zone specifying a five acre minimum parcel size and Design Review (AG-B-5(5)-D); and
- 2. Current Planning Division Staff is hereby directed to prepare and file a Notice of Exemption with the County Clerk and Office of Planning and Research; and
- 3. The Clerk of the Board is hereby directed to give notice of the decision to the applicant, the County Assessor's Office and any other interested party; and
- 4. Direct the Clerk of the Board to publish a summary of the Ordinance within 15 days after its adoption.

Certified copy of portion of proceedings, Meeting of March 6, 2018

RESOLUTION NO. 18-18

STATE OF CALIFORNIA)

)

County of Humboldt

Dated: March	6, 2018	Ryan Sundberg, Chair Humboldt County Board of Supervisors
Adopted on m	notion by Super	rvisor Fennell, seconded by Supervisor Wilson, and the following vote:
AYES: NAYS: ABSENT: ABSTAIN:	Supervisors Supervisors Supervisors Supervisors	Fennell, Sundberg, Wilson Bohn, Bass

I, KATHY HAYES, Clerk of the Board of Supervisors, County of Humboldt, State of California, do hereby certify the foregoing to be an original made in the above-entitled matter by said Board of Supervisors at a meeting held in Eureka, California.

IN WITNESS WHEREOF, I have hereunto set my hand and affixed the Seal of said Board of Supervisors.

By Ryan Sharp

Deputy Clerk of the Board of Supervisors of the County of Humboldt, State of California

ATTACHMENT B

Ordinance No. 2594 Amending Section 311-7 of the Humboldt County Code by Rezoning Property in the Orick Area

Exhibit A: Map

Exhibit B: Legal Description

Certified copy of portion of proceedings, Meeting of March 6, 2018

AMENDING SECTION 311-7 OF THE HUMBOLDT COUNTY CODE BY REZONING PROPERTY IN THE ORICK AREA [ZBA-16-003 (Logan)]

ORDINANCE NO. 2594

The Board of Supervisors of the County of Humboldt do ordain as follows:

SECTION 1. ZONE AMENDMENT. Section 311 -7 of the Humboldt County Code is hereby amended by rezoning lands in the Orick area, known as a portion of APN 520- 161-005, out of Agriculture Exclusive (AE) to Agriculture General with a combining zone specifying a five acre minimum parcel size and Design Review (AG-B-5(5)-D).

The area described is also shown on the Humboldt County zoning map for the Orick Community Plan and on the map attached as Exhibit A.

SECTION 2. EFFECTIVE DATE. This ordinance shall become effective thirty (30) days after the date of its passage.

PASSED, APPROVED AND ADOPTED this 6th day of March, 2018 on the following vote, to wit:

AYES:

Supervisors

Fennell, Sundberg, Wilson

NOES:

Supervisors

ABSENT:

Supervisors

Bohn, Bass

Ryan Sundberg, Chair

Board of Supervisors of the County of Humboldt,

State of California

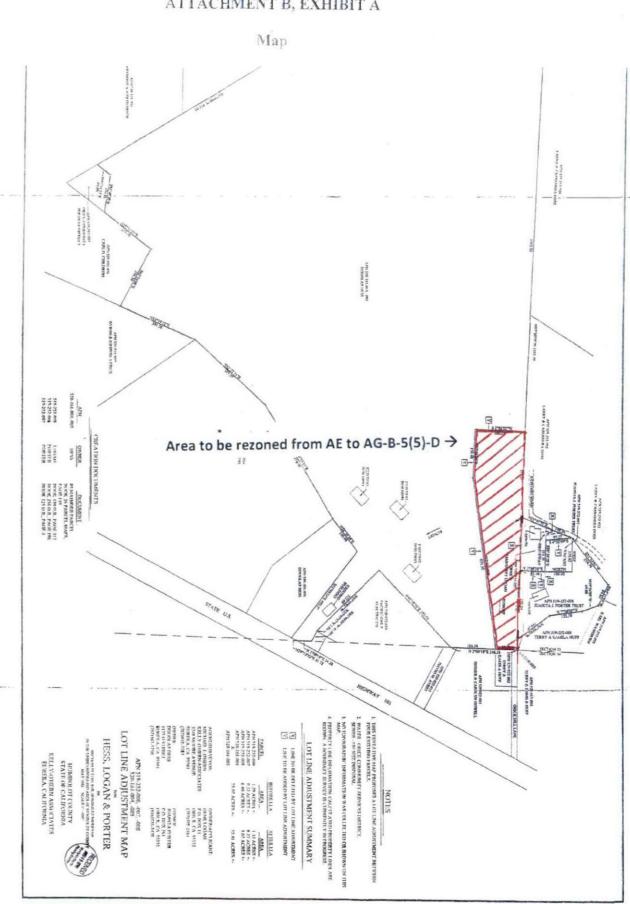
(SEAL)

ATTEST:

Kathy Hayes, Clerk of the Board of Supervisors of the County of Humboldt, State of California

By:

Ryan Sharn Denuty



ATTACHMENT B, EXHIBIT B

Legal Description

All that real property situated in the County of Humboldt, State of California, described as follows:

That portion of the Southeast Quarter of Section 33, Township 11 North, Range 1 East, Humboldt Meridian, described as follows:

BEGINNING at the Northeast corner of the Southeast Quarter of said Section 33; thence North 87 degrees 56 minutes 08 seconds West, along the North line of said Southeast Quarter, 798.88 feet;

thence South 02 degrees 03 minutes 52 seconds West, 185.39 feet; thence South 87 degrees 56 minutes 08 seconds East, 176.48 feet; thence North 82 degrees 27 minutes 18 seconds East, 631.35 feet to the East line of said Southeast Quarter;

thence North 02 degrees 00 minutes 18 seconds East, along said East line, 80.00 feet, more or less, to the POINT OF BEGINNING.

This description is based on a Record of Survey for Hess, Logan and Porter to be filed with the Humboldt County Recorder subsequent to the recordation of this document.

ATTACHMENT C

Post- Adoption Summary of Ordinance

Exhibit A: Map

POST-ADOPTION SUMMARY OF ORDINANCE

(For publication after adoption)

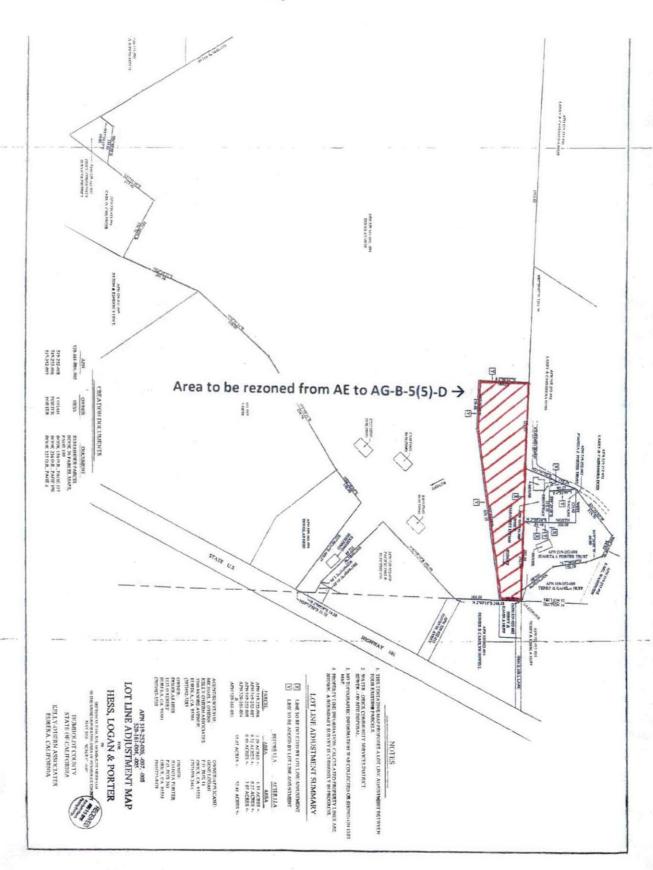
On March 6, 2018, the Humboldt County Board of Supervisors adopted Ordinance No.
, which amends the zoning of property in the Orick area, known as a portion of APN
520-161-005, out of Agriculture Exclusive (AE) to Agriculture General with a combining zone
specifying a five acre minimum parcel size and Design Review (AG-B-5(5)-D). The new zone
will become effective thirty (30) days after the date of adoption. The names of the Supervisors
voting for and against are as follows:

AYES: Supervisors:

NOES: Supervisors:

ABSENT: Supervisors:

A copy of the Ordinance is posted in the office of the Clerk of the Board of Supervisors, 825 Fifth Street, Eureka, California.



ATTACHMENT D

Copy of Planning Commission Staff Report for July 13, 2017



COUNTY OF HUMBOLDT PLANNING AND BUILDING DEPARTMENT CURRENT PLANNING DIVISION

3015 H Street Eureka CA 95501 Phone: (707)445-7541 Fax: (707) 268-3792

1.1		_	0 1	
HO	arın		nt	5
110	arin	\mathbf{y}	u	

July 13, 2017

To:

Humboldt County Planning Commission

From:

John H. Ford, Director of Planning and Building Department

SUBJECT:

Logan Lot Line Adjustment and Zone Boundary Adjustment

Application Number 10867

Case Numbers LLA-16-024, ZBA-16-003

Assessor's Parcel Numbers 519-252-006 et seq.

136 and 310 Orick Hill Lane, 121364 State Highway 101, Orick Area

Table of Contents	Page
Agenda Item Transmittal Form	2
Executive Summary	3
Draft Planning Commission Resolution	4
Maps	
Location Map	6
Zoning Maps	7
Assessor Parcel Maps	9
Aerial Map	11
Project Proposal Map	24
Attachments	
Attachment 1: Recommended Conditions of Approval	12
Attachment 2: Staff Analysis of Required Findings	15
Attachment 3: Draft Ordinance for Adoption by the Board of Supervisors	21
Attachment 4: Applicant's Evidence Supporting the Findings	22
Attachment 5: Referral Agency Comments	23

Please contact Trevor Estlow, Senior Planner, at 268-3740 or via email at testlow@co.humboldt.ca.us if you have any questions about the scheduled public hearing item.

AGENDA ITEM TRANSMITTAL

Hearing Date	Subject	Contact
July 13, 2017	Lot Line Adjustment and Zone Boundary Adjustment	Trevor Estlow

Project: A Lot Line Adjustment between four parcels to result in four parcels of approximately 1.33 acres, 0.27 acres, 3.07 acres and 52.41 acres. APN 519-252-007 is vacant and the remaining three parcels are developed with single family residences and accessory structures. Also included is a Zone Boundary Adjustment to adjust the boundary between the Agriculture General zone (AG) and Agriculture Exclusive zone (AE) to follow the new parcel boundary between APN 519-252-008 and APN 520-161-005 including the addition of a Special Building Site combining zone (specifying a five-acre minimum parcel size) to the smaller parcel to ensure consistency with both underlying plan designations. The parcels are served with community water and on-site wastewater treatment systems. No parcel lines are being adjusted within the Coastal Zone, therefore, no Coastal Development Permit is required.

Project Location: The project site is located in the Orick area, west of State Highway 101, on the south side of Orick Hill Lane, approximately 500 feet west of the intersection of State Highway 101 and Orick Hill Lane, on the properties known as 136 and 310 Orick Hill Lane and 121364 State Highway 101.

Present Plan Designation: Agriculture Rural (AR); Agriculture Suburban (AS); Commercial Recreation (CR); Orick Community Plan (OCP). Agriculture General; North Coast Area Plan (NCAP). Density: AR: one dwelling unit per 5-20 acres; AS: one dwelling unit per 2.5-5 acres; AG: one dwelling unit per 5-20 acres. Slope Stability: Low Instability and Moderate Instability.

Present Zoning: Agriculture General with Design Review (AG-D), Agriculture Exclusive (AE), Community Commercial (C-2), Rural Residential Agriculture with combining zones specifying a five-acre minimum parcel size and Coastal Elk Habitat, Manufactured Home and Design Control (RA-5/E,M,D).

Application Number: 10867 Case Numbers: LLA-16-024, ZBA-16-003

Assessor's Parcel Numbers: 519-252-006-000, 519-252-007-000, 519-252-008-000, 520-161-004-000, 520-161-005-000

Applicant	Owner(s)	Agent
Gene Logan	same and Juanita Porter	Kelly-O'Hern Associates
PO Box 11	PO Box 361	Mike O'Hern
Orick, CA 95555	Orick, CA 95555	3240 Moore Avenue
		Eureka, CA 95501
	Douglas Hess	
	Douglas Hess	Eureka, CA 95501

1135 G Street Eureka, CA 95501

Environmental Review: Project is exempt from environmental review per Section 15305(a) and Section 15061(b)(3) of the California Environmental Quality Act (CEQA).

Major Issues: None

State Appeal Status: Project is not appealable to the California Coastal Commission.

LOGAN LOT LINE ADJUSTMENT AND ZONE BOUNDARY ADJUSTMENT

Case Numbers LLA-16-024, ZBA-16-003 Assessor's Parcel Numbers 519-252-006 et seq.

RECOMMENDED COMMISSION ACTION:

- Describe the application as part of the Consent Agenda;
- 2. Survey the audience for any person who would like to discuss the application;
- 3. If no one requests discussion, make the following motion to approve the application as a part of the consent agenda:

Make all of the required findings for approval based on evidence in the staff report and public testimony, and recommend the project to the Board of Supervisors for approval as described in the Agenda Item Transmittal, subject to the recommended conditions of approval.

Executive Summary: The applicant is proposing a Lot Line Adjustment (LLA) between four parcels to result in four parcels of 1.33 acres. 0.27 acres. 3.07 acres and 52.41 acres in size. APNs 520-161-004 and 520-161-005 make up one legal parcel. APN 519-252-007 is vacant and the remaining three parcels are developed with single family residences and accessory structures. The purpose of the LLA between APNs 519-252-006, 519-252-007 and 519-252-008 is to better accommodate existing improvements. The purpose of the LLA between APNs 519-252-008, 520-161-004 and 520-161-005 is to add land to APN 519-252-008 for the construction of a shop building.

The proposed LLA also includes a Zone Boundary Adjustment to move the boundary between the Agriculture Exclusive (AE) zone and the Agriculture General (AG-D) zone as they apply to proposed adjusted APNs 519-252-008, 520-161-004 and 520-161-005. Also included is the addition of a Special Building Site combining zone specifying a five-acre minimum parcel size (B-5(5)) to the smaller parcel to ensure consistency with both underlying plan designations. As recommended, the zone boundary would be adjusted to conform to the adjusted lot lines. The current General Plan designations of Agriculture Suburban (AS) and Agriculture Rural (AR) are consistent with both zone designations and would not need to be changed.

The project site is located at the north end of Orick, on the west side of State Highway 101, at the intersection of State Highway 101 and Orick Hill Road. The parcels are varied in topography with an average slope less than 20%.

Based on the on-site inspection, a review of Planning Division reference sources and comments from all responding referral agencies, planning staff believes that the applicant has submitted evidence in support of making all of the required findings for approving the Lot Line Adjustment and Zone Boundary Adjustment.

ALTERNATIVES:

The Planning Commission could elect not to approve the project. This alternative should be implemented if your Commission is unable to make all of the required findings. Planning Division staff is confident that the required findings can be made. Consequently, planning staff does not recommend further consideration of this alternative.

RESOLUTION OF THE PLANNING COMMISSION OF THE COUNTY OF HUMBOLDT Resolution Number 17-

Case Numbers LLA-16-024, ZBA-16-003
Assessor Parcel Numbers 519-252-006-000, 519-252-007-000, 519-252-008-000, 520-161-004-000, 520-161-005-000

Makes the required findings for certifying compliance with the California Environmental Quality Act and conditionally approves the Logan Lot Line Adjustment and Zone Boundary Adjustment.

WHEREAS, Mike O'Hern, on behalf of the owners, submitted an application and evidence in support of approving the Lot Line Adjustment between four parcels, and to make a zone boundary adjustment to adjust the zone boundary between the Agriculture Exclusive (AE) and Agriculture General with a Design Review combining zone (AG-D) zone coincidental with the relocated property line including the addition of a Special Building Site combining zone (specifying a five-acre minimum parcel size) to the smaller parcel to ensure consistency with both underlying plan designations; and

WHEREAS, the proposed Zone Boundary Adjustment may be approved if it can be found that: (1) The proposed change is in the public interest; and (2) The proposed change is consistent with the General Plan: and

WHEREAS, the County Planning Commission has reviewed the submitted application and evidence and has referred the application and evidence to involved reviewing agencies for site inspections, comments and recommendations; and

WHEREAS, the project is categorically exempt per Class 5, Section 15305(a) and Section 15061(b)(3) of the California Environmental Quality Act (CEQA); and

WHEREAS, Attachment 2 in the Planning Division staff report includes evidence in support of making all of the required, findings for approving the proposed Logan Lot Line Adjustment and Zone Boundary Adjustment;

NOW, THEREFORE, be it resolved, determined, and ordered by the Planning Commission that:

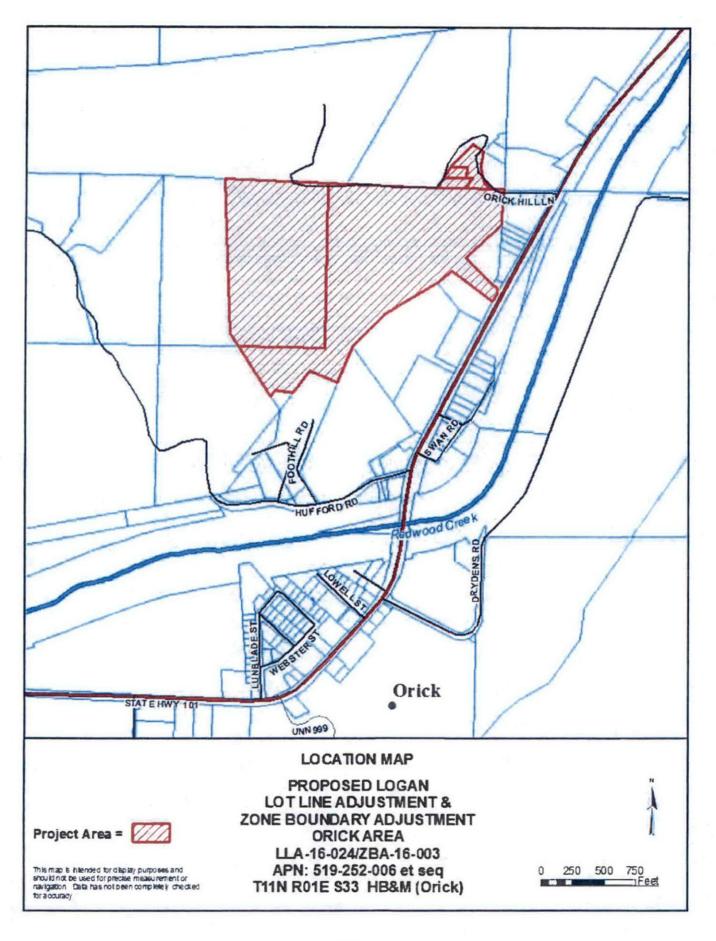
- 1. The Planning Commission finds the project to be categorically exempt per Class 5, Section 15305(a) and Section 15061(b)(3) of the CEQA Guidelines, and finds that there is no substantial evidence that the proposed project will have a significant effect on the environment; and
- 2. The proposed ZR is in the public interest;
- 3. The proposed ZR is consistent with the General Plan;
- 4. The Planning Commission makes the findings in Attachment 2 of the Planning Division staff report for Case Numbers: LLA-16-024, ZBA-16-003 based on the submitted evidence; and
- 5. The Planning Commission approves the proposed LLA, ZR application as recommended and considered in the Planning Division Staff Report for Case Numbers LLA-16-024, ZBA-16-003.

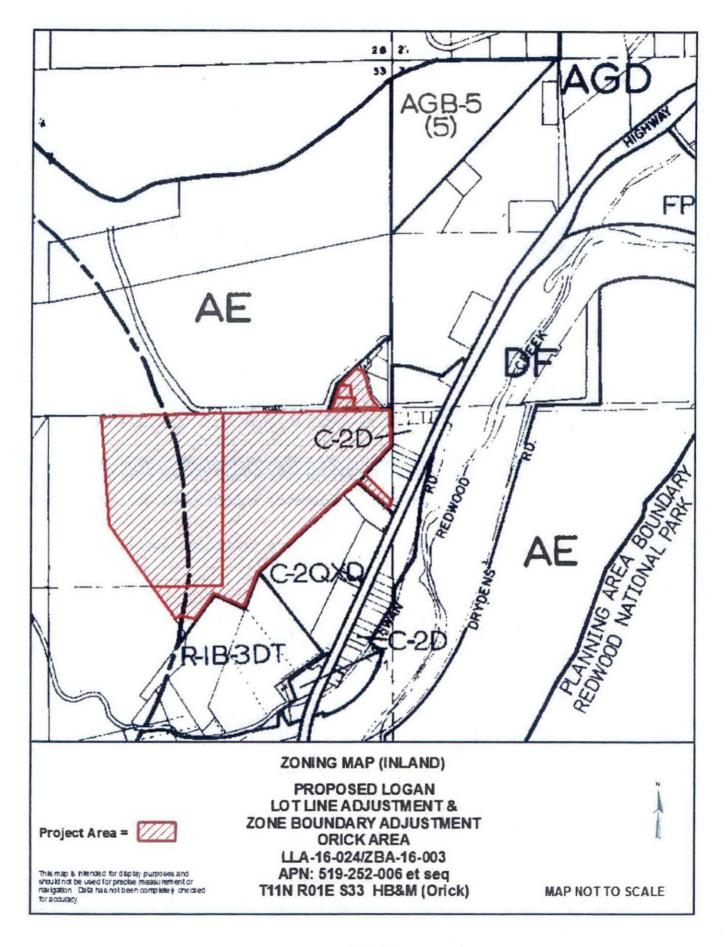
BEIT FURTHER RESOLVED that the Planning Commission recommends that the Board of Supervisors of the County of Humboldt:

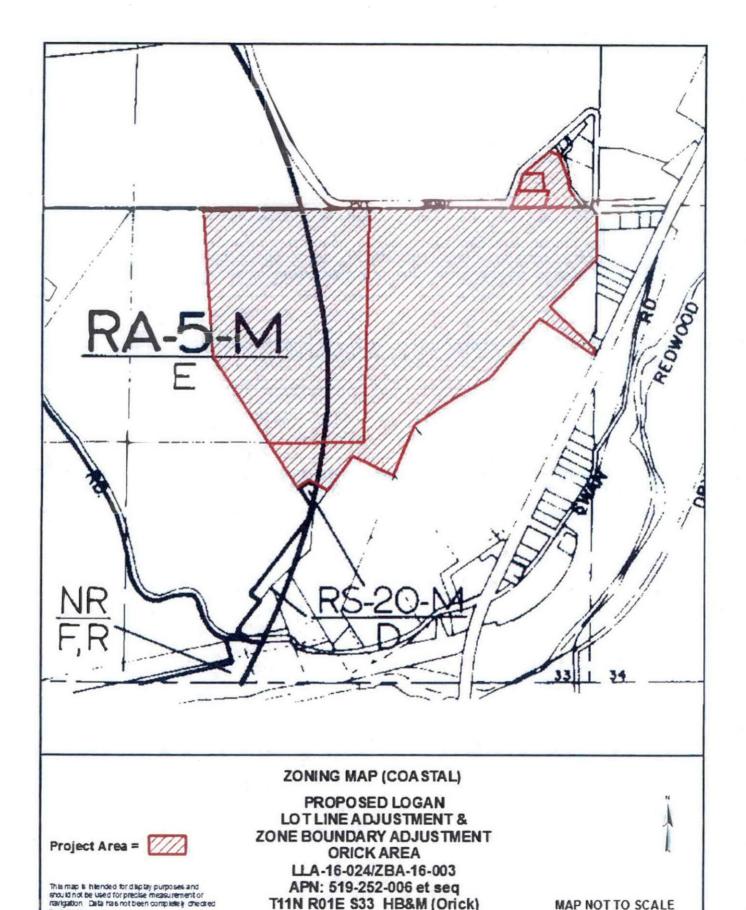
2.	Adopt the necessary findings prepared by Planning Staff.		
3.	Approve the Zone Boundary Adjustment and Lot Line Adjustment.		
4.	Adopt Ordinance No amending Section 311-7 of the Humboldt County Code by reclassifying property in the Orick area [ZBA-16-003, Logan] so that the zone boundary between AE and AG-D is coincidental with the relocated property line including the addition of a Special Building Site combining zone (specifying a five-acre minimum parcel size) to the smaller parcel to ensure consistency with both underlying plan designations.		
5.	Direct the Planning Staff to prepare and file a Notice of Exemption with the County Clerk and Office of Planning and Research.		
Adop	oted after review and consideration of all the evidence on July 13, 2017.		
	notion was made by <u>COMMISSIONER</u> and seconded by <u>COMMISSIONER</u> and the following CALL vote: Commissioners:		
NOES	S: Commissioners:		
ABST	AIN: Commissioners:		
ABSE	NT: Commissioners:		
DECI	SION:		
	Robert Morris, Chair		
	I, Suzanne Lippre, Clèrk to the Planning Commission of the County of Humboldt, do hereby certify the foregoing to be a true and correct record of the action taken on the above entitled matter by said Commission at a meeting held on the date noted above.		
	Suzanne Lippre, Clerk		

Hold a public hearing in the manner prescribed by law.

1.

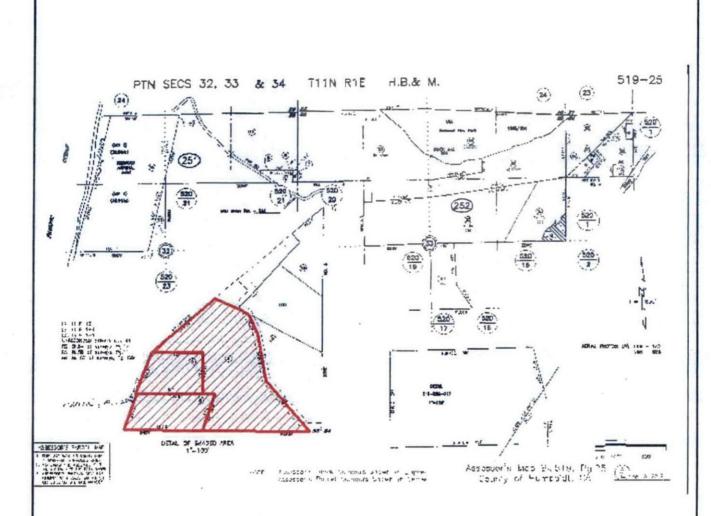






T11N R01E \$33 HB&M (Orick)

MAP NOT TO SCALE



ASSESSOR PARCEL MAP

PROPOSED LOGAN
LOT LINE ADJUSTMENT &
ZONE BOUNDARY ADJUSTMENT
ORICK AREA
LLA-16-024/ZBA-16-003

LLA-16-024/ZBA-16-003 APN: 519-252-006 et seq T11N R01E S33 HB&M (Orick)

MAP NOT TO SCALE



This map is intended for display purposes and should not be used for precise measurement or rawigation. Oata has not been completely checked for accuracy.

520-16 POR SE 1/4, SEC 33, TIIN, RIE (33) (2) (10) (ir) 98294 of PN Dr. 20, F5. NO LS 6 Pg. 70 LS 12 Pg. 140 Assessor's Maps Bk. 520-Pg. 16 County of Humboldt, Calif. NOTE - Assessor's Grock Numbers Shoen in Ellipses Assessor's Porte: Numbers Shown in Diroka

ASSESSOR PARCEL MAP

PROPOSED LOGAN
LOT LINE ADJUSTMENT &
ZONE BOUNDARY ADJUSTMENT
ORICK AREA
LLA-16-024/ZBA-16-003
APN: 519-252-006 et seq

1

Project Area =

ojest Alea - V///

This map is intended for display purposes and should not be used for precise measurement or navigation. Data has not been completely checked for accuracy.

MAP NOT TO SCALE

T11N R01E \$33 HB&M (Orick)



AERIAL MAP

Project Area =



This map is intended for display purposes and should not be used for displayed measurement or navigation. Data has not been domplets it or ecked for accuracy.

PROPOSED LOGAN LOT LINE ADJUSTMENT & ZONE BOUNDARY ADJUSTMENT **ORICK AREA** LLA-16-024/ZBA-16-003

APN: 519-252-006 et seq T11N R01E S33 HB&M (Orick)



ATTACHMENT 1 CONDITIONS OF APPROVAL (Lot Line Adjustment)

APPROVAL OF THE LOT LINE ADJUSTMENT IS CONDITIONED ON THE FOLLOWING TERMS AND REQUIREMENTS WHICH MUST BE SATISFIED BEFORE COMPLETION OF THE PROJECT:

- A Notice of Lot Line Adjustment shall be recorded for each resultant parcel. The following information must be submitted to the Planning Department for review prior to recordation:
 - a. A copy of the existing deeds and the deeds to be recorded for the adjusted parcels. If the property is not changing ownership, only the existing deeds are required.
 - b. A Preliminary Title Report regarding ownership of parcels involved. The title report documents must be current at time of submittal. Depending on the date of the report preparation, updating may be necessary.
 - c. A completed "Notice of Lot Line Adjustment and Certificate of Compliance" form for each parcel.
 - d. Document review fees as set forth in the schedule of fees and charges as adopted by ordinance of the Humboldt County Board of Supervisors (currently \$322.00 per notice plus \$211.00 for each additional legal description plus applicable recordation fees).
- 2. When the parcels being adjusted are not held in common ownership, copies of the executed deeds (signed but not recorded) prepared by a qualified individual must be submitted for review by the Planning and Public Works Departments.
- 3. A map revision fee as set forth in the schedule of fees and charges as adopted by ordinance of the Humboldt County Board of Supervisors (currently \$74.00 per parcel) as required by the County Assessor shall be paid to the County Community Development Services, 3015 "H" Street, Eureka. The check shall be made payable to the "County of Humboldt". The fee is required to cover the Assessor's cost in updating the parcel boundaries.
- 4. The applicant shall comply with the provisions of Section 321-14 of the Humboldt County Code concerning reapportionment or payment of special assessments.
- 5. Applicant shall provide documentation from the County of Humboldt Tax Collector that all property taxes for the parcels involved in the Lot Line Adjustment have been paid in full if payable, or secured if not yet payable, to the satisfaction of the County Tax Collector's Office, and all special assessments on the property must be paid or reapportioned to the satisfaction of the affected assessment district. Please contact the Tax Collector's Office approximately three to four weeks prior to filling the Notice of Lot Line Adjustment to satisfy this condition. Note: The purpose of this condition is to avoid possible title consequences in the event of a tax default and sale affecting the owner's real property interest. If property is acquired as a result of a Lot Line Adjustment and said property has delinquent taxes, the property cannot be combined for tax purposes. This means, that the owner will receive two or more tax bills, and penalties and interest will continue to accrue against the land which has

delinquent taxes. If five or more years have elapsed since the taxes on the subject property were declared in default, such property will be sold by the County Tax Collector for non-payment of delinquent taxes unless the amount required to redeem the property is paid before sale. Property combined by lot line adjustment but "divided" by tax sale will require separate demonstration of subdivision compliance of all resultant parcels prior to the County's issuance of a building permit or other grant of authority to develop the subject properties.

- 6. The property owner(s) shall execute and file with the Planning Division the statement titled "Notice and Acknowledgment Regarding Agricultural Activities in Humboldt County" as required by Section 314-43.2 of the Humboldt County Code. Contact the Planning Division for a copy of the required document.
- 7. The applicant is required to pay for permit processing on a time and material basis as set forth in the schedule of fees and charges as adopted by ordinance of the Humboldt County Board of Supervisors. The Department will provide a bill to the applicant after the Planning Commission decision. Any and all outstanding Planning fees to cover the processing of the application to decision by the Hearing Officer shall be paid to the Humboldt County Planning Division, 3015 "H" Street, Eureka.
- 8. Applicant shall obtain Board of Supervisors approval for the associated Zone Boundary Adjustment.

Informational Notes:

- 1. A Record of Survey as outlined in the Business and Professions Code of the State of California may be required pursuant to Section 8762 of the Land Surveyors Act which states in part, a Record of Survey shall be filed upon "...the establishment of one or more points or lines not shown on any subdivision map, official map, or record of survey...".
- 2. Approval of this Lot Line Adjustment does not guarantee that developable parcels will result. Final approval for any development will depend on demonstration of conformance with site suitability requirements in effect at the time development is proposed.
- 3. This permit, including the Lot Line Adjustment shall expire and become null and void at the expiration of three (3) years after all appeal periods have lapsed (see "Effective Date"). This approval may be extended in accordance with the Humboldt County Code.
- 4. The Humboldt County zoning map shall be revised to conform to the realigned zone boundary per the zone boundary determination of the Humboldt County Planning Commission (H.C.C., §311-8.2).

CONDITIONS OF APPROVAL (Zone Reclassification)

APPROVAL OF THE ZONE RECLASSIFICATION IS CONDITIONED ON THE FOLLOWING TERMS AND REQUIREMENTS WHICH MUST BE SATISFIED BEFORE THE ZONE RECLASSIFICATION CAN BE SCHEDULED FOR ACTION BY THE BOARD OF SUPERVISORS:

Conditions of Approval:

The applicant shall submit a legal description of the area to be rezoned from AE into AG-B-5(5)-D for review and approval by the County Land Surveyor. The applicable review fee (currently \$211.00) must accompany the legal description. The legal description must be approved by the County Land Surveyor prior to the Zone Boundary Adjustment being scheduled for a decision by the Board of Supervisors,

ATTACHMENT 2 Staff Analysis of the Evidence Supporting the Required Findings

Required Findings: To approve this project, the Hearing Officer shall determine that the applicants have submitted evidence in support of making all of the following required findings.

A. Lot Line Adjustment

The following tables provide evidence in support of the required findings for the Lot Line Adjustment:

- 1. The Lot Line Adjustment application is complete;
- 2. The project is consistent with the Subdivision Map Act;
- 3. The project conforms to zoning and building ordinances, and conforms to all applicable standards and requirements of the coastal zoning regulations;
- 4. The project is consistent with the General Plan; and
- 5. The project, and the conditions under which it may be operated or maintained, will not adversely impact the environment; and the required CEQA findings can be made for any development which is subject to the regulations of CEQA.
- **A.1. The application is Complete:** The following table identifies the evidence which supports the finding that the applicant has submitted the information which is required by Section 325.5-6(a) of the Humboldt County Code.

Application Requirements	Submitted
Completed and Signed Application Form	✓
Copies of Present Owners Deeds	✓
Preliminary Title Report	✓
Copy of the Creation Documents for the parcels	✓
6 Copies of a Lot Line Adjustment Plot Plan	✓
Required County Fees	✓
A Written Statement Explaining the Reasons For the Adjustment (Project	· 🗸
Description)	

A.2. Consistency with the Subdivision Map Act: The following table identifies the evidence which supports the finding that the parcels to be adjusted are found to be in compliance with the Subdivision Map Act which is required by Section 325.5-6(b) of the Humboldt County Code.

PARCELS	CREATION DOCUMENT	LEGAL STATUS
519-252-006-000	Deed, Talley to McCombs, filed in Volume 236 Official Records, page 196 on January 19, 1953.	Legal parcel
519-252-007-000	Parcel Two, Deed, Mozzini to Taggart, filed in Volume 125 Official Records, page 4 on March 22, 1950.	Legal parcel
519-252-008-000	Deed, Konrad to Henderson, filed in Volume 137 Official Records, page 317 on July 24, 1950.	Legal parcel

000	Remainder parcel of Parcel Map No. 2914 filed in Book 26 of Parcel Maps,	Legal párcel
	page 110 on September 18, 1992.	*

Based upon requirements of the County Lot Line Adjustment Ordinance, and due to requirements in the Subdivision Map Act, a Notice of Lot Line Adjustment must be recorded for each resultant parcel.

A.3. Conformance with Zoning and Building Ordinances: The following tables identify the evidence which supports the finding that the lot line adjustment neither causes non-conformance nor increases the severity of pre-existing nonconformity with zoning and building ordinances.

Zoning Section	Summary of Applicable Requirement	Evidence That Supports the Zoning Finding
Agriculture Exclusive (AE) Agriculture General (AG) Note: the C-2 and RA-5 zoned portions of APNs 520-161-004 and 520-161-005 are not affected by the LLA	General agriculture and single family residential is principally permitted in both zones.	The project will adjust the parcel lines between four parcels to accommodate existing development and provide additional area for APN 519-252-008 to construct a shop. APN 519-252-007 is vacant and the remaining three parcels are developed with single family residences and accessory structures. The parcels are served with community water and onsite wastewater treatment systems.
Development Standard	ds	-
Minimum Parcel Size	AE: 20 acres AG: 2.5 acres AG-B-5(5)	APNs 519-252-006 and 519-252-007 are nonconforming with respect to the minimum parcel size and will remain nonconforming after completion of the LLA. APN 519-252-008 is currently nonconforming with respect to parcel size and will become more conforming after completion of the LLA. APNs 520-161-004 and 520-161-005 will remain conforming to minimum parcel size before and after completion of the LLA. The LLA does not cause a nonconformance or increase the severity of the pre-existing nonconformity.
Minimum Lot Width	AE: 100 feet	All parcels comply with their respective requirements.
	AG: 60 feet	

Minimum Yard Setbacks within SRA:	30 feet from all property lines	There are several structures on the property, two of which do not meet current setback requirements. These are considered legal nonconforming as they pre-date building permit requirements. All other structures comply. Future development must comply with zone standards and building regulations.
Maximum Lot Coverage	AE: 35% AG: 35%	APN 519-252-006: ±5% APN: 519-252-007: vacant APN: 519-252-008: ±2% APN: 520-161-004, 520-161-005: ±1% Note: lot coverage calculated after adjustment

A.4. The proposed development must be consistent with the General Plan. The following table identifies the evidence, which supports finding that the proposed development is in conformance with all applicable policies and standards of the Orick Community Plan (OCP), the Framework General Plan (FRWK) and pursuant to the provisions of SB 497 (Sher) effective January 1, 2002.

Plan Section	Summary of Applicable Goal, Policy or Standard	Evidence Which Supports Making the General Plan Conformance Finding
Land Use: Agriculture Rural (AR); Agriculture Suburban (AS); Community Recreation (CR); Agriculture General (AG)(Coastal Zone) Note: the CR and AG planned portions of APNs 520-161- 004 and 520- 161-005 are not affected by the LLA	AR and AE: Both general agriculture and single family residential are allowed under these plan designations. Density: AR: one dwelling unit per 5-20 acres; AS: one dwelling unit per 2.5-5 acres	The project will adjust the parcel lines between four parcels to accommodate existing development and provide additional area for APN 519-252-008 to construct a shop. APN 519-252-007 is vacant and the remaining three parcels are developed with single family residences and accessory structures. The parcels are served with community water and on-site wastewater treatment systems. The zone boundary between APN 519-252-008 and 520-161-004 and 520-161-005 will be adjusted to follow the new property line dividing the two parcels. The current plan designation supports general agriculture and low density residential uses.
Hazards	New development shall minimize risk to life and property in areas of high geologic, flood and fire hazards.	The site is in an area of low to moderate slope instability and a low and high wildlife fire rating. The site is located outside any mapped floodplain. Redwood Creek is located just east and south of the subject property on the east side of Highway 101 and the Pacific Ocean is located approximately one and one-half miles west of the subject property.

7		
Cultural Resources	New development shall protect cultural, archaeological and paleontological resources.	The Department does not have record of any culturally sensitive sites located in or around the project location. The referral comments from NWIC indicated that their office had no record of any previous cultural resource studies and recommended a study. The Yurok Tribe was also consulted and recommended approval with no further study. Nonetheless, the standard condition regarding inadvertent discovery will be included.
Sensitive and critical habitats	New development shall protect designated sensitive and critical resource habitats.	Redwood Creek is located just east and south of the subject property on the east side of Highway 101 and the Pacific Ocean is located approximately one and one-half miles west of the subject property. No sensitive habitat was identified on site. The project was referred to the Eureka office of the California Department of Fish and Wildlife, however, they did not respond with any concerns.

A.5. and A.6. PUBLIC HEALTH SAFETY & WELFARE AND ENVIRONMENTAL IMPACT:

Code Section	Summary of Applicable Requirements	Evidence that Supports the Required Finding
§312-17.1	The proposed development will not adversely impact the environment, and will not be detrimental to the public health, safety or welfare and will not be materially injurious to properties or improvements in the vicinity.	All reviewing referral agencies have approved or conditionally approved the proposed project. The project will not result in changes in land use or density, and will not create a new parcel.
§15305(a) CEQA	Categorically exempt from State environmental review.	Based on the above discussion, the Lot Line Adjustment is categorically exempt from State environmental review per Section 15305(a).

B. Zone Boundary Adjustment

Section 312-50.3 of the Humboldt County Code (H.C.C.) specifies the findings that must be made in order to grant approval of a Zone Boundary Adjustment. The required findings needed to approve the ZBA are as follows:

1. The proposed change is in the public interest; and

2. The proposed change is consistent with the General Plan.

In addition, the California Environmental Quality Act (CEQA) states that one of the following findings must be made prior to approval of any development which is subject to the regulations of CEQA:

- 3. a) The project either is categorically or statutorily exempt; or
 - b) There is no substantial evidence that the project will have a significant effect on the environment or any potential impacts have been mitigated to a level of insignificance and a negative declaration has been prepared pursuant to Section 15070 of the CEQA Guidelines; or
 - (c) An environmental impact report (EIR) has been prepared and all significant environmental effects have been eliminated or mitigated to a level of insignificance, or the required findings in Section 15091 of the CEQA Guidelines are made.

B.1. Public Interest

The LLA involves a Zone Boundary Adjustment (ZBA) between lands zoned Agriculture Exclusive (AE) and Agriculture General with a combining zone for Design Review (AG-D). The zone boundary is proposed to be coincidental with the new lot line as adjusted and avoid a mixed-zone condition. In addition, a combining zone specifying a five acreminimum parcel size (B-5(5)) will be added to the smaller parcel to ensure consistency with both general plan densities. APN 519-252-008 is currently substandard to the zone, however, after the LLA is completed, it will become more conforming to the zone. APN 520-161-004 and 520-161-005 will remain conforming to the zone. Planning staff believes that the ZBA is in the public interest in that it supports the existing use of the land and is minor in nature.

B.2. General Plan Consistency

The properties involved in the ZBA are planned both Agriculture Suburban and Agriculture Rural by the Orick Community Plan. These designations and the implementing zoning (AE/AG-B-5(5)) support general agriculture and low density residential uses. The ZBA is consistent with General Plan policies and standards as noted in the above discussion (A.4). The adjustment supports the LLA and land exchange which results in logical use of the land.

B.3. Environmental Impact

As the principal zone and allowed uses for both parcels remain unchanged and no change to land use or density will result, the Planning Division believes that the ZBA has no potential for causing a significant effect on the environment, and that it can be seen with certainty that there is no possibility that the rezone would have a significant effect on the environment, and is exempt per Section 15061(b)(3) of CEQA.

ATTACHMENT 3

BOARD OF SUPERVISORS, COUNTY OF HUMBOLDT, STATE OF CALIFORNIA Certified copy of portion of proceedings, Meeting on _____, 2017 ORDINANCE NO. ____ AMENDING SECTION 311-7 OF THE HUMBOLDT COUNTY CODE BY REZONING PROPERTY IN THE ORICK AREA [ZBA-16-003 (LOGAN)] The Board of Supervisors of the County of Humboldt ordains as follows: SECTION 1. ZONE AMENDMENT, Section 311-7 of the Humboldt County Code is hereby amended by adjusting the zone boundary between Agriculture Exclusive (AE) and Agriculture General with a Design Review combining zone including the addition of a Special Building Site combining zone specifying a five-acre minimum parcel size (AG-B-5(5)-D) coincidental with the proposed property lines. The area described is also shown on the Humboldt County zoning map ocpz and on the map attached as Exhibit A. SECTION 2. EFFECTIVE DATE. This ordinance shall become effective thirty (30) days after the date of its passage. ___day of ______, 2017, on the PASSED, APPROVED AND ADOPTED this_ following vote, to wit: AYES: Supervisors: Supervisors: NOES: ABSENT: Supervisors: Chairperson of the Board of Supervisors of the County of Humboldt, State of California

Deputy

(SEAL)

ATTEST: Kathy Hayes

Clerk of the Board of Supervisors of the County of Humboldt, State of California

ATTACHMENT 4

Applicant's Evidence In Support of the Required Findings

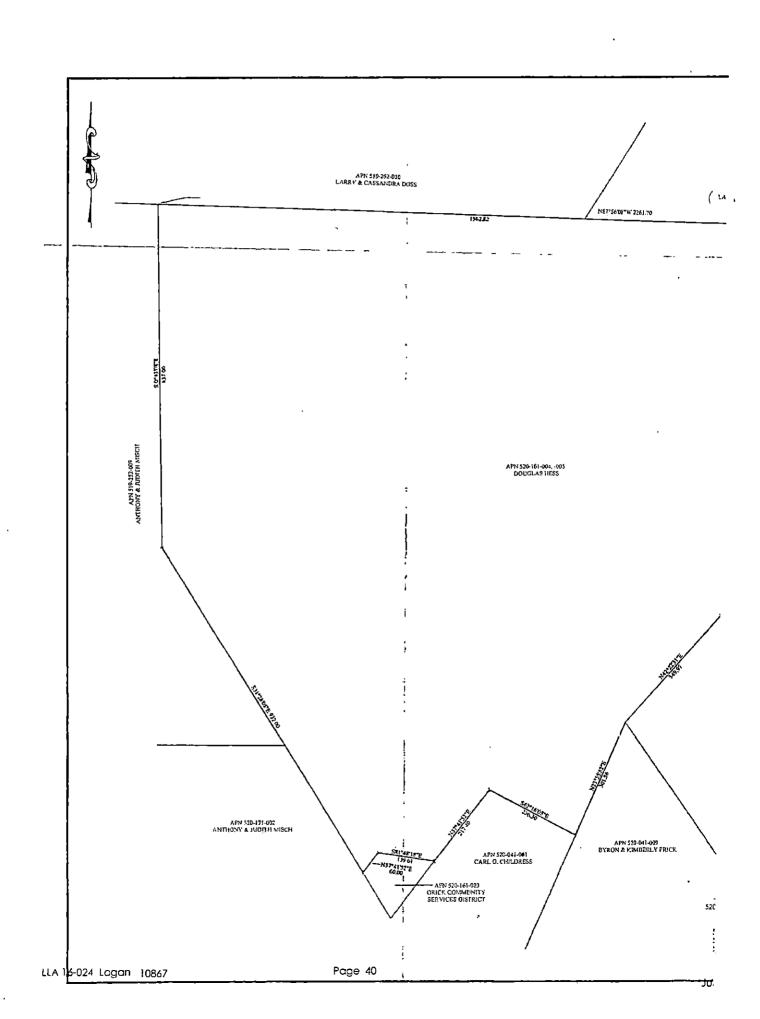
Attachment 4 includes a listing of all written evidence that has been submitted by the applicant in support of making the required findings. The following materials are on file with the Planning Division unless otherwise noted:

- Application Form (On File)
- Plot Plan/Tentative Map Checklist (On File)
- Detailed Plot Plan (Attached)
- Present Owners' Deeds (On File)
- Preliminary Title Reports (On File)
- Creation documents (On File)

ATTACHMENT 5

Referral Agency Comments

Referral Agency	Recommendation	Location
County Building Inspection Division	Approval	On file
Department of Public Works, Land Use Division	Comments	On file
Division of Environmental Health	Approval	On file
Arcata Fire Protection District	Approval	On file
Calfire	No comment	
Ca. Dept. of Fish and Wildlife	No comment	
Northwest Information Center	Recommend Study	On file
Yurok Tribe	Conditional Approval – no study required	On file



ATTACHMENT E

Planning Commission Resolution No. 17-39

RESOLUTION OF THE PLANNING COMMISSION OF THE COUNTY OF HUMBOLDT Resolution Number 17-39

Case Numbers LLA-16-024, ZBA-16-003
Assessor Parcel Numbers 519-252-006-000, 519-252-007-000, 519-252-008-000, 520-161-004-000, 520-161-005-000

Makes the required findings for certifying compliance with the California Environmental Quality Act and conditionally approves the Logan Lot Line Adjustment and Zone Boundary Adjustment.

WHEREAS, Mike O'Hern, on behalf of the owners, submitted an application and evidence in support of approving the Lot Line Adjustment between four parcels, and to make a zone boundary adjustment to adjust the zone boundary between the Agriculture Exclusive (AE) and Agriculture General with a Design Review combining zone (AG-D) zone coincidental with the relocated property line including the addition of a Special Building Site combining zone (specifying a five-acre minimum parcel size) to the smaller parcel to ensure consistency with both underlying plan designations; and

WHEREAS, the proposed Zone Boundary Adjustment may be approved if it can be found that:
(1) The proposed change is in the public interest; and (2) The proposed change is consistent with the General Plan; and

WHEREAS, the County Planning and Building Department has reviewed the submitted application and evidence and has referred the application and evidence to involved reviewing agencies for site inspections, comments and recommendations; and

WHEREAS, the project is categorically exempt per Class 5, Section 15305(a) and Section 15061(b)(3) of the California Environmental Quality Act (CEQA); and

WHEREAS, Attachment 2 in the Planning Division staff report includes evidence in support of making all of the required findings for approving the proposed Logan Lot Line Adjustment and Zone Boundary Adjustment;

NOW, THEREFORE, be it resolved, determined, and ordered by the Planning Commission that:

- 1. The proposed project is categorically exempt per Class 5, Section 15305(a) and Section 15061(b)(3) of the CEQA Guidelines, and finds that there is no substantial evidence that the proposed project will have a significant effect on the environment; and
- 2. The proposed ZR is in the public interest;
- 3. The proposed ZR is consistent with the General Plan;
- 4. The Planning Commission makes the findings in Attachment 2 of the Planning Division staff report for Case Numbers: LLA-16-024, ZBA-16-003 based on the submitted evidence; and
- 5. The Planning Commission approves the proposed LLA, ZR application as recommended and considered in the Planning Division Staff Report for Case Numbers LLA-16-024, ZBA-16-003.

BE IT FURTHER RESOLVED that the Planning Commission recommends that the Board of Supervisors of the County of Humboldt:

- 1. Hold a public hearing in the manner prescribed by law.
- 2. Adopt the necessary findings prepared by Planning Staff.

- 3. Approve the Zone Boundary Adjustment and Lot Line Adjustment.
- 4. Adopt Ordinance No.____ amending Section 311-7 of the Humboldt County Code by reclassifying property in the Orick area [ZBA-16-003, Logan] so that the zone boundary between AE and AG-D is coincidental with the relocated property line including the addition of a Special Building Site combining zone (specifying a five-acre minimum parcel size) to the smaller parcel to ensure consistency with both underlying plan designations.
- 5. Direct the Planning Staff to prepare and file a Notice of Exemption with the County Clerk and Office of Planning and Research.

Adopted after review and consideration of all the evidence on August 3, 2017.

The motion was made by Commissioner Shepherd and seconded by Commissioner McKenny.

AYES: Commissioners Bongio, Shepherd, Edmonds, Morris, McKenny, Levy and Mitchell. DECISION: Motion carries 7/0.

I, John Ford, Secretary to the Planning Commission of the County of Humboldt, do hereby certify the foregoing to be a true and correct record of the action taken on the above entitled matter by said Commission at a meeting held on the date noted above.

John H. Ford

Director, Planning and Building Department

ATTACHMENT F

General Plan Findings

General Plan Consistency. The following table identifies the evidence, which supports finding that the proposed development is in conformance with all applicable policies and standards of the Humboldt County General Plan and pursuant to the provisions of SB 497 (Sher) effective January 1, 2002.

Plan Section	Summary of Applicable Goal,	Evidence Which Supports Making the
	Policy or Standard	General Plan Conformance Finding
Land Use	Residential Estates (RE): Lands	The project will adjust the parcel lines
Chapter 4	adjacent to urban areas or rural	between four parcels to accommodate
	communities with limited public	existing development and provide
Land Use	services but suitable for single-	additional area for APN 519-252-008 to
Designations	family residential use.	construct a shop. APN 519-252-007 is
Section 4.8	Density range is 2.5 – 5 acres/unit	vacant and the remaining three parcels are developed with single family
	Residential Agriculture (RA):	residences and accessory structures.
	Large lot residential uses that	·
	typically rely upon on-site water	
	and wastewater systems.	
	Density range is 5 – 20 acres/unit	
	Mixed Use (MU): Lands in central	
	areas of urban communities where	
	the presence of public utilities and	
	a sufficient population base allows	
	the development of pedestrian-	
	oriented mixed-use (commercial,	
	office and residential)	•
	development.	
	Density: max of 16 units per acre	
	Agriculture General (AG)	
	(Coastal Zone)	
	Note: the MU and AG planned	
	portions of APNs 520-161-004	
	and 520-161-005 are not affected	
	by the LLA	

Safety Element Chapter 14 Geologic and Seismic	Goals and policies contained in this Chapter relate to communities that are designed and built to minimize the potential for loss of life and property resulting from natural and manmade hazards; and to prevent unnecessary exposure to areas of geologic instability, floodplains, tsunami run-up areas, high risk wildland fire areas, and airport areas planned and conditioned to prevent unnecessary exposure of people and property to risks of damage or injury (S-G1, S-G2)	The site is in an area of low to moderate slope instability and outside of any Alquist-Priolo Fault Hazard Area.
	Related policies: S-PX1. Site Suitability, S-P6. Structural Hazards	
Safety Element	Goals and policies contained in	According to FIRM Map Panel 150, the property is approximately 300 feet away
Chapter 14	this Chapter relate to the use of natural drainage channels and	from the nearest 100-year flood zone
Flooding	watersheds that are managed to	associated with Redwood Creek.
	minimize peak flows in order to	
	reduce the severity and frequency	
,	of flooding. (S-G3)	
	Related policies include: S-P10,	
	Federal Flood Insurance Program;	,
	S-P11, Flood Plains; S-PX3,	,
	Construction Within Special Flood Hazard Areas	
Safety Element	Goals and policies of this Chapter	The subject property is located within
Chapter 14	encourage development designed	the State Fire Responsibility Area where
	to reduce the risk of structural and	the State of California has the primary
Fire Hazards	wildland fires supported by fire	responsibility for the prevention and suppression of wildland fires. The parcel
	protection services that minimize the potential	is also within the Orick Community
		Services District who provides structural
	Polosed melicion, G P15	fire protection as well as responding to
	Related policies: S-P15, Conformance with State	medical emergencies.
	Responsibility Areas (SRA) Fire	
	Safe Regulations	

Conservation	Goals and policies contained in this	The Department does not have record of
	Chapter relate to the protection and	any culturally sensitive sites located in
and Open Space	<u>-</u>	or around the project location. The
Chapter 10	enhancement of significant cultural	referral comments from NWIC indicated
	resources, providing heritage,	
Cultural	historic, scientific, educational,	that their office had no record of any
Resources	social and economic values to	previous cultural resource studies and
Section 10.6	benefit present and future	recommended a study. The Yurok Tribe
	generations (CU-G1, Protection and	was also consulted and recommended
	Enhancement of Significant	approval with no further study.
	Cultural Resources)	Nonetheless, the standard condition
		regarding inadvertent discovery will be
	Related policies: CU-P1.	included.
	Identification and Protection, CU-	
	P2. Native American Tribal	
	Consultation	
Conservation	Goals and policies contained in	Redwood Creek is located just east and
and Open Space	this Chapter relate to mapped	south of the subject property on the east
Chapter 10	sensitive habitat areas where	side of Highway 101 and the Pacific
	policies are applied to protect fish	Ocean is located approximately one and
Biological	and wildlife and facilitate the	one-half miles west of the subject
Resources	recovery of endangered species	property. No sensitive habitat was
Section 10.3	(BR-G1, Threatened and	identified on site. The project was
	Endangered Species, BR-G2,	referred to the Eureka office of the
	Sensitive and Critical Habitat, BR-	California Department of Fish and
	G3, Benefits of Biological	Wildlife, however, they did not respond
,	Resources)	with any concerns.
	· · /	,
	Related policies: BR-P1.	
	Compatible Land Uses, BR-P5.	
	Streamside Management Areas.	