

COUNTY OF HUMBOLDT



Hearing Date:	October 17, 2017
To:	Board of Supervisors
From:	John Ford, Director, Planning and Building Department
Subject:	Cal Fire General Plan Amendment / Application Number 10873: Case Numbers GPA-16-004 Assessor Parcel Number 515-241-011: 923 Patrick's Point Road

RECOMMENDATIONS

That the Board of Supervisors:

- 1. Open the public hearing and receive the staff report and public comment.
- 2. Close the public hearing and deliberate.
- 3. Make the necessary findings to approve the General Plan Amendment and adopt Resolution No. <u>17-83</u>(Attachment A), approving the amendment of the Trinidad Area Plan, amend the Trinidad Area Plan, subject to California Coastal Commission approval to allow for a water line extension from the City of Trinidad domestic water system to serve CalFire's Trinidad Fire Station.
- 4. Adopt a Resolution of Transmittal to the California Coastal Commission for the proposed Local Coastal Plan Amendment and transmit the Local Coastal Program Amendment to the

Prepared by Micl	Muturel 2. 1 hael Wheeler, Senior Pla		elle	CAO A			
REVIEW: Auditor	County Counsel _	WE	Personnel		Risk Manager	Other	
De	nsent /	/			Upon motion of Super Seconded by Supervis	sor Fennell	
Oth	olic Hearing ner CTION/REFERRAL:				Ayes Wilson, Suna Nays Abstain Absent	aberg, Bass, Bohn, Fer	nell
Board Order Meeting of:	No. <u>L-1</u>					members present, the Board h nended action contained in th	
					Dated: 10/17/17	38	

Trinidad Area Plan text changes to the California Coastal Commission for certification in accordance with the Coastal Act.

5. Direct the Clerk of the Board to give notice of the decision to the applicant/owner, the County Assessor's Office and any other interested party, and direct Planning and Building Department – Planning Division to file a Notice of Exemption pursuant to California Environmental Quality Act (CEQA).

SOURCE OF FUNDING:

The applicant is responsible for all costs associated with the processing of the project. Applicant fees are deposited into Planning and Building Department Current Planning Revenue Account 1100-277-608000.

DISCUSSION:

Summary

The project before the Board of Supervisors is a General Plan Amendment (GPA) /Local Coastal Plan Amendment to the Trinidad Area Plan to allow for a water line extension from the City of Trinidad domestic water system to serve CalFire's Trinidad Fire Station. Cal Fire staffs the fire station year-round and responds to the City of Trinidad for all medical, traffic accident, structural and wildland fire dispatches at the same time the Trinidad Volunteer Fire Department is dispatched. Because the fire station is very close to the City of Trinidad, Cal Fire's engine is usually on-scene faster than the Volunteer response. The fire station currently uses nearby surface water from Martin Creek to supply water for drinking, equipment cleaning, irrigation, and fire suppression. Cal Fire has documented evidence that this water supply is unreliable and potentially unsafe. Therefore, the fire station is looking for an alternative potable water supply.

The CalFire property is located outside of the mapped water service area of the Trinidad area plan and so requires a Local Coastal Plan Amendment to allow for extension of domestic water service from the City of Trinidad. The approach proposed is to add language to the Trinidad Area Plan that allows for a specific exception for providing the water service only to the CalFire Trinidad Station similar to what was done in the McKinleyville Area Plan to provide service to the Coast Guard Station.

The proposed extension of City of Trinidad water service to the fire station was initiated as early as 2009, with a preliminary feasibility evaluation by then-Trinidad City Engineer Winzler & Kelly, and submitted to the Humboldt County Local Agency Formation Commission (LAFCo). Results found that the fire station's estimated peak demand of 800 gallons per day is less than 1% of the City of Trinidad's available capacity and that the City has available water supply and could provide the fire station with potable water. In May 2010, Humboldt LAFCo determined that a Cortese-Knox-Hertzberg Act, Section 56133 exemption was applicable for the water service extension, given that the service in question involves a public service provider. Therefore the proposed service extension does not require further LAFCo approval. The proposed project is concurrently undergoing a review by the City of Trinidad and requires the City also amend their general plan.

The applicant has successfully petitioned your Board to accept an applicant initiated General Plan Amendment of the subject property to facilitate the domestic water extension.

Required Findings

A. Required Findings for General Plan Amendments/Zone Reclassifications

The General Plan of Humboldt County is a dynamic document that can be modified to reflect changing social, economic or environmental conditions, or changes in state law. Per Section 1452.2, *Findings Required*, of the Trinidad Area Plan and the Framework Plan, an amendment may be approved if:

- 1. Base information or physical conditions have changed; or
- 2. Community values and assumptions have changed; or
- 3. There is an error in the plan; or
- 4. To maintain established uses otherwise consistent with a comprehensive view of the plan.

B. State Planning and Zoning Law(Government Code §65300 et seq.) and Sections 312-50.3 and 312-50.8 of the Humboldt County Code Zoning Regulations, Required Findings for All Amendments, may be approved only if the following applicable findings are made:

- 1. The amendment is in the public interest;
- 2. The amendment is consistent with the General Plan;
- 3. The amendment does not reduce the residential density for any parcel below that utilized by the Department of Housing and Community Development in determining compliance with housing element law.
- 4. Required Findings for Consistency with the Coastal Act Plan Amendments & Zone Reclassifications

Title 14, §13551 of the Coastal Commission's Administrative Regulations, and Public Resources Code, §30200 requires proposed amendments to conform to the policies contained in Chapter 3 of the Coastal Act, which sets forth policies regarding the following issues:

- Finding: Access (including provisions for access with new development projects, public facilities, lower cost visitor facilities, and public access).
- Finding: Recreation (including protection of water-oriented activities, ocean-front land protection for recreational uses, aqua- cultural uses, and priority of development purposes).
- Finding: Marine Resources (including protecting biological productivity, prevent hazardous waste spills, diking, filling and dredging, fishing, revetments and breakwaters, and water supply and flood control).
- Finding: Land Resources (including protection of environmentally sensitive habitats, agricultural lands, timberlands, and archaeological or paleontological resources)
- Finding: Development (including placing new development within or close to existing developed areas, protection of scenic resources, maintenance of public access by encouraging public transit, providing for recreational opportunities within new development, protection of public safety, expansion of public works facilities and priority of coastal dependent developments)

Finally, the California Environmental Quality Act (CEQA) states that one of the following findings must be made prior to approval of any development which is subject to the regulations of CEQA:

- The project either is categorically or statutorily exempt; or
- There is no substantial evidence that the project will have a significant effect on the environment or any potential impacts have been mitigated to a level of insignificance and a negative declaration has been prepared pursuant to Section 15070 of the CEQA Guidelines; or
- An environmental impact report (EIR) has been prepared and all significant environmental effects have been eliminated or mitigated to a level of insignificance, or the required findings in Section 15091 of the CEQA Guidelines are made.

Staff Recommendation

Planning staff supports the project because the required findings can be made. The General Plan Amendment is in the public interest; the amendment reflects the fact that the changes are necessary to maintain established uses otherwise consistent with a comprehensive view of the plan. The amendments, as supported by planning staff, are consistent with Plan policies and with the development capabilities of the property. The finding can also be made that the amendment is in conformance with the 1984 Framework General Plan, The Trinidad Area Local Coastal Plan, and the General Plan Housing Element.

Based on the on-site inspection, a review of Current Planning Division reference sources and comments from all involved referral agencies, Current Planning Staff believes that the applicant has submitted evidence in support of making all of the required findings for approving the project. The Humboldt County Planning Commission concurred, recommending approval of the project.

Evidence to support the findings

(Findings for Undertaking Plan Amendments)

A. The amendment is necessary to maintain established uses otherwise consistent with a comprehensive view of the plan.

Cal Fire staffs the fire station year-round and responds to the City of Trinidad for all medical, traffic accident, structural and wildland fire dispatches at the same time the Trinidad Volunteer Fire Department is dispatched. Because the fire station is very close to the City of Trinidad, Cal Fire's engine is usually on-scene faster than the Volunteer response. The fire station currently uses nearby surface water from Martin Creek to supply water for drinking, equipment cleaning, irrigation, and fire suppression. Cal Fire has documented evidence that this water supply is unreliable and potentially unsafe. Therefore, the fire station is looking for an alternative potable water supply.

The proposed extension of City of Trinidad water service to the fire station was initiated as early as 2009, with a preliminary feasibility evaluation by then-Trinidad City Engineer Winzler & Kelly, and submitted to the Humboldt County Local Agency Formation Commission (LAFCo). Results found that the fire station's estimated peak demand of 800 gallons per day is less than 1% of the City of Trinidad's available capacity and that the City has available water supply and could provide the fire station with potable water. In May 2010, Humboldt LAFCo determined that a Cortese-Knox-Hertzberg Act, Section 56133 exemption was applicable for the water service extension, given that the service in question involves a public service provider. Therefore the proposed service extension does not require further LAFCo approval.

The extension of water service is inconsistent with the current Local Coastal Programs (LCP) of both the City of Trinidad and Humboldt County. The project parcel is outside of (but directly adjacent to) the City of Trinidad's City service area. Therefore, amendments to the Trinidad General Plan and the County's Trinidad Area Plan first need to be locally adopted and then certified by the Coastal Commission before Coastal Development Permits for the proposed project could be found to be consistent with the LCPs. The applicant is concurrently applying to the City of Trinidad for their necessary coastal plan amendment.

The proposed water line extension will be designed and/or conditioned to serve only the fire station. Cal Fire's proposal is to request amendment to the LCP to allow the extension of water service to just this project, potentially through a targeted exception (LCP text amendment) for this project, without extending the mapped service area boundary. The application suggests that the right conditions incorporated into the LCP amendment to prevent growth inducement concerns could limit the scope of the necessary special studies and lessen potential controversy because the fire station is an essential public service facility and the proposed water line will serve only the fire station.

Staff believes that it can be demonstrated that the proposed change will maintain the established uses on the property otherwise consistent with a comprehensive view of the plan. Therefore, staff believes that the findings can be made on the basis of the submitted evidence.

(Findings for Consideration of Amendments)

1

B.1 The project is in the public interest: The site has been developed with the CalFire Trinidad Fire Station for many years. Cal Fire staffs the fire station year-round and responds to the City of Trinidad for all medical, traffic accident, structural and wildland fire dispatches at the same time the Trinidad Volunteer Fire Department is dispatched. Because the fire station is very close to the City of Trinidad, Cal Fire's engine is usually on-scene faster than the Volunteer response. The change to City of Trinidad domestic water supply will allow for this continued use.

B.2. The project is consistent with the General Plan: The following table identifies the evidence which supports finding that the proposed project is in conformance with all applicable policies and standards in Chapter 2-4 of the Framework Plan (FRWK) and Trinidad Area Plan (TAP).

Plan Section(s)	Summary of Applicable Goal, Policy or Standard	Evidence Which Supports Making the General Plan Conformance Finding
Land Use: Public Facility §4.30 (TAP)	Primary and Compatible uses: public facilities.	The existing CalFire Trinidad Fire Station is a public facility and this land use will continue.

		·
Hazards: §3100 (FMWK) §3.16 (TAP)	New development shall minimize risk to life and property in areas of high geologic, flood and fire hazards. Assure stability and structural integrity, neither create or contribute to erosion, geologic instability, or destruction of surrounding areas or in any way require construction of protective devices that would substantially alter natural landforms along bluffs or cliffs	No new development is proposed other than provision of an alternate domestic water source. The property is located within Flood Zone "C", areas outside the 100 year Flood Zone. The parcel has a high fire hazard rating and is outside of a fire protection district. CalFire provides fire protection services within County Service Area #4. This station provides year-round fire protection service. The extension of the water line will be within the existing roadway prism. No new cults or fills are necessary. An encroachment permit from County Public Works will be required. The project location is in an area of Moderate Instability (2) on lands with an average slope of less than 15%. The Building Inspection Division is recommending approval of the project.
Archaeological & Paleontological Resources §3500 §3.17 (TAP)	New development shall protect cultural, archaeological and paleontological resources.	Pursuant to SB 18 (California Government Code Section 65352.3), notice was sent on March 23, 2017 to potentially affected tribes to request consultation regarding the proposed General Plan Amendment. As of July 17, 2017 (90 day timeframe), no tribe requested a consultation. The Tribal Historic Preservation Officer (THPO) from the Cher-Ae Heights Indian Community did respond and did not request consultation or require further study, but did request that a cultural monitor be present during project construction, and this will be made a condition of approval for the Coastal Development Permit. Additionally, the standard condition regarding inadvertent discovery will be included in the conditions of approval.
Resource Protection §3400 §3.30 (TAP)	To protect designated sensitive and critical resource habitats.	The site is relatively flat and developed with public facility (fire station) uses. The fire station currently uses nearby surface water from Martin Creek to supply water for drinking, equipment cleaning, irrigation, and fire suppression. Cal Fire has documented evidence that this water supply is unreliable and potentially unsafe for human consumption. Any new development will be required to comply with the County's Streamside Management Area Ordinance (SMAO). There was no sensitive habitat identified on site. The project was referred to the California Department of Fish and Wildlife, which requested that the current diversion infrastructure be decommissioned to the extent feasible if it is no longer to be used. The proposed water line extension will serve only domestic needs of the fire station; the existing diversion will remain to provide water for fire suppression purposes.

-

•

B.3. Impact on Residential Density Target: The following table identifies the evidence which supports finding that the proposed project will not reduce the residential density for any parcel below that utilized by the Department of Housing and Community Development in determining compliance with housing element law.

Code Section	Summary of Applicable Requirement	Evidence that Supports the Required Finding
312-17.1.5 and 322-3.1 Housing Element Densities	The proposed development does not reduce the residential density for any parcel below that utilized by the Department of Housing and Community Development in determining compliance with housing element law (the mid point of the density range specified in the plan designation), except where: 1) the reduction is consistent with the adopted general plan including the housing element; and 2) the remaining sites identified in the housing element are adequate to accommodate the County share of the regional housing need; and 3) the property contains insurmountable physical or environmental limitations and clustering of residential units on the developable portions of the site has been maximized.	The proposed project is sited on lands historically utilized for public facility (fire station) uses. The parcel was not utilized by the Department of Housing and Community Development in determining compliance with housing element law.

B.4. Conformity with Chapter 3 of the Coastal Act

Section(s)	Applicable Requirements
Consistency: Administrative Regulations –	The proposed amendments must conform to the policies contained in Chapter 3 of the Coastal Act.
Title 14, § 13551 And	Access (including provisions for access with new development projects, public facilities, lower cost visitor facilities, and public access)
Public Resources Code, § 30200	
does not propos	rting Finding: The proposed amendment would not impact any existing access and e any new development other than providing for an alternative domestic water alfire Trinidad Station. The future CDP will address temporary traffic controls on.

Section(s)	Applicable Requirements	۱

Section(s)	Applicable Requirements		
Consistency: Administrative Regulations –	The proposed amendments must conform to the policies contained in Chapter 3 of the Coastal Act.		
Title 14, § 13551 And	Recreation (including protection of water-oriented activities, ocean- front land protection for recreational uses, aqua- cultural uses, and priority of development purposes).		
Public Resources Code, § 30200			

Evidence Supporting Finding: There is no evidence the proposed amendment will affect wateroriented or other recreational activities. The proposed amendment would not impact any existing areas used for recreation and is located over 3,000 feet from the ocean. The project does not propose any new development other than providing for an alternative domestic water source for the Calfire Trinidad Station.

Section(s)	Applicable Requirements
Consistency: Administrative Regulations – Title 14, § 13551 And	The proposed amendments must conform to the policies contained in Chapter 3 of the Coastal Act. Marine Resources (including protecting biological productivity, prevent hazardous waste spills, diking, filling and dredging, fishing, revetments and breakwaters, and water supply and flood)
Public Resources Code, § 30200	
Evidence Suppo	orting Finding: The property is located remotely from marine resources. There is

Evidence Supporting Finding: The property is located remotely from marine resources. There is no evidence the proposed amendment will result in any increase in hazardous waste spills. It will also not result in any diking, filling or dredging, or revetments and breakwaters. There is also no evidence the proposed amendment will affect fishing or water supply. The property would be served by public water from the City of Trinidad, which has determined that it has adequate supply of potable water to serve the domestic needs of the fire station. There are no flood hazards on the property.

Section(s)	Applicable Requirements
Consistency: Administrative Regulations – Title 14, § 13551 And	The proposed amendments must conform to the policies contained in Chapter 3 of the Coastal Act. Land Resources (including environmentally sensitive habitats, agricultural lands, timberlands, and archaeological or paleontological resources)
Public Resources Code, § 30200	

Evidence Supporting Finding: There are no mapped coastal wetland areas on the property. The change to City of Trinidad domestic water would serve to reduce water withdrawn from a local stream (Martin Creek) and would benefit the riparian corridors on the property. The extension of the future water line will cross the south tributary to Martin Creek but will be located within the road prism and will not impact the resource. The project was referred to the North West Information Center (NWIC) and the local tribes to assess the potential for cultural resources at the site. Upon a search of their maps and other information, it was determined that it is unlikely there will be cultural resources would be impacted.

Section(s)	Applicable Requirements
Consistency: Administrative Regulations – Title 14, § 13551 And Public Resources Code, § 30200	The proposed amendments must conform to the policies contained in Chapter 3 of the Coastal Act. Development (including placing new development within or close to existing developed areas, protection of scenic resources, maintenance of public access by encouraging public transit, providing for recreational opportunities within new development, protection of public safety, expansion of public works facilities and priority of coastal dependent developments)

Evidence Supporting Finding: The fire station lies approximately 1 mile north of the City of Trinidad and immediately to the north of the mapped City Service Area. This is an existing facility which provides for public safety. The proposed water line extension is to provide for the domestic water needs of the fire station facility; Martin Creek will continue to supply the water for fire suppression purposes. The City of Trinidad has determined that it has the capacity to provide for this domestic water need while maintaining the necessary reserves for development within the community. To ensure that the extension is limited to the purpose identified in the amendment, Section 3.23B.1 of the TAP will be amended to provide that the service extension is limited "to the CalFire Trinidad Fire Station located at 923 Patricks Point Drive" and "sized so as not to exceed provision of the minimum amount of water needed to serve the fire station for domestic water use only." As restricted, the proposed amendment is consistent with the Development policies of the Coastal Act.

Environmental Impact: The following table identifies the evidence which supports finding that the proposed location of the use and conditions under which it may be operated or maintained will not be detrimental to the public health, safety or welfare, or materially injurious to properties or improvements in the vicinity, and will not adversely impact the environment.

Code Section	Summary of Applicable Requirement	Evidence that Supports the Required Finding
CEQA Pub. Res. Code § 30109; Guidelines §15265; Pub. Res. Code § 21080,21	CEQA review required unless exempt.	CEQA does not apply to preparation and adoption by a local agency of local coastal plan amendments. CEQA does not apply to any project of less than one mile in length within a public street or highway for installation of a new pipeline.

FINANCIAL IMPACT:

There will be no impact on the General Fund. The applicant is responsible for paying all actual costs involved in the processing of the application. This payment is typical for all individually-initiated plan amendment and zone reclassification applications.

BOARD'S STRATEGIC FRAMEWORK:

The Local Coastal Program Amendment supports the Board's Strategic Framework through its core role of providing for and maintaining critical infrastructure.

OTHER AGENCY INVOLVEMENT:

Current Planning Staff referred the proposed General Plan Amendment to numerous agencies for comments and recommendations. All responding agencies have either recommended approval or conditional approval of the project.

ALTERNATIVES TO STAFF RECOMMENDATIONS:

The Board may choose not to approve the project. Staff does not recommend this alternative. Staff believes that satisfactory evidence has been provided in the project record to support making the required findings.

ATTACHMENTS:

NOTE: The attachments supporting this report have been provided to the Board of Supervisors; copies are available for review in the Clerk of the Board's Office.

Attachment A:	Resolution No. $17 - 83$
Attachment B:	Copy of Planning Commission Staff Report for August 24, 2017
Attachment C:	Planning Commission Resolution

Attachment D: Resolution of Transmittal to the California Coastal Commission

~

Attachment E: Notice of Exemption

ATTACHMENT A

•

.

.

.

•

,

.

.

BOARD OF SUPERVISORS, COUNTY OF HUMBOLDT, STATE OF CALIFORNIA Certified copy of portion of proceedings, Meeting of October 17, 2017

RESOLUTION NO. 17-83

RESOLUTION TO MAKE THE REQUIRED FINDINGS FOR CERTIFYING COMPLIANCE WITH THE CALIFORNIA ENVIRONMENTAL QUALITY ACT AND APPROVE THE AMENDMENT OF THE TRINIDAD AREA PLAN; CASE NUMBER GPA-16-004; ASSESSOR PARCEL NUMBER: 515-241-011

WHEREAS, CalFire Trinidad, submitted an application and evidence in support of approving the General Plan Amendment application; and

WHEREAS, the proposed General Plan Amendment/Local Coastal Program Amendment, that is, to allow for City of Trinidad domestic water extension to the CalFire Trinidad Station, may be approved if it can be found that: (1) The proposed change is in the public interest; (2) The proposed change is consistent with a comprehensive view of the General Plan; and (3) The amendment does not reduce the residential density for any parcel below that utilized by the Department of Housing and Community Development in determining compliance with housing element law; and (4) The amendment is in conformity with all the policies in Chapter 3 of the Coastal Act; and

WHEREAS, the County Planning Division has reviewed the submitted application and evidence and has referred the application and evidence to involved reviewing agencies for site inspections, comments and recommendations; and

WHEREAS, the Planning Division, the lead agency, found the project exempt from environmental review pursuant to Section 15265 the California Environmental Quality Act (CEQA); and

WHEREAS, Exhibit A includes evidence in support of making all of the required findings for approving the proposed General Plan Amendment/Local Coastal Program Amendment application for Case No.: GPA-16-004; and

WHEREAS, the Planning Commission has reviewed and considered said reports and other written and spoken evidence and testimony presented to the Commission during a public hearing on August 24, 2017, and

WHEREAS, at their August 24, 2017 meeting, the Planning Commission recommended the Board make the necessary findings and approve the amendment.

NOW, THEREFORE, BE IT RESOLVED, DETERMINED AND ORDERED by the Board of Supervisors, based on Planning and Building Department - Planning Division staff reports, supplemental reports, testimony presented at the public hearing, and having considered the recommendation of the Planning Commission, that the Board:

1. The project is exempt per Sections 21080.21 and 30109 of the Public Resources Code and Sections 15265 15282 (k) of the CEQA Guidelines.

BOARD OF SUPERVISORS, COUNTY OF HUMBOLDT, STATE OF CALIFORNIA Certified copy of portion of proceedings, Meeting of October 17, 2017

RESOLUTION NO. 17-83

- 2. Makes the findings for the General Plan amendment/Local Coastal Program Amendment for Case No.: GPA-16-004 as set forth in Exhibit A to this Resolution based on the submitted evidence.
- 3. Approves the text amendment to Section 323.B. 1 of the Trinidad Area Plan as set forth in Exhibit B to this Resolution as recommended by the Planning Commission at their August 24, 2017 meeting for Case No.: GPA-16-004.

BE IT FURTHER RESOLVED by the Humboldt County Board of Supervisors that:

- 1. Current Planning Division Staff is hereby directed to prepare and file a Notice of Exemption with the County Clerk and Office of Planning and Research.
- 2. The Clerk of the Board is hereby directed to give notice of the decision to the applicant, the County Assessor's Office and any other interested party.

Dated: October 17, 2017

Virginia Bass, Chair

Virginia Bass, Chair Humboldt County Board of Supervisors

Adopted on motion by Supervisor Sundberg, seconded by Supervisor Fennell, and the following vote:

AYES:SupervisorsBohn, Fennell, Bass, Wilson, SundbergNAYS:Supervisors--ABSENT:Supervisors--ABSTAIN:Supervisors--

STATE OF CALIFORNIA) County of Humboldt)

I, KATHY HAYES, Clerk of the Board of Supervisors, County of Humboldt, State of California, do hereby certify the foregoing to be an original made in the above-entitled matter by said Board of Supervisors at a meeting held in Eureka, California.

BOARD OF SUPERVISORS, COUNTY OF HUMBOLDT, STATE OF CALIFORNIA

Certified copy of portion of proceedings, Meeting of October 17, 2017

RESOLUTION NO. 17-83

IN WITNESS WHEREOF, I have hereunto set my hand and affixed the Seal of said Board of Supervisors.

By Ryan Sharp

Deputy Clerk of the Board of Supervisors of the County of Humboldt, State of California

ATTACHMENT B

Copy of Planning Commission Staff Report for August 24, 2017

· .

.

1

۰,

a

Exhibit A – Statement of Findings

Finding 1. The project is consistent with the General Plan.

Evidence to Support the Finding:

.

Plan Section(s)	Summary of Applicable Goal, Policy or Standard	Evidence Which Supports Making the General Plan Conformance Finding
Land Use: Public Facility §4.30 (TAP)	Primary and Compatible uses: public facilities.	The existing CalFire Trinidad Fire Station is a public facility and this land use will continue.
Hazards: §3100 (FMWK) §3.16 (TAP)	New development shall minimize risk to life and property in areas of high geologic, flood and fire hazards. Assure stability and structural integrity, neither create or contribute to erosion, geologic instability, or destruction of surrounding areas or in any way require construction of protective devices that would substantially alter natural landforms along bluffs or cliffs	No new development is proposed other than provision of an alternate domestic water source. The property is located within Flood Zone "C", areas outside the 100 year Flood Zone. The parcel has a high fire hazard rating and is outside of a fire protection district. CalFire provides fire protection services within County Service Area #4. This station provides year-round fire protection service. The extension of the water line will be within the existing roadway prism. No new cults or fills are necessary. An encroachment permit from County Public Works will be required. The project location is in an area of Moderate Instability (2) on lands with an average slope of less than 15%. The Building Inspection Division is recommending approval of the project.
Archaeological & Paleontological Resources §3500 §3.17 (TAP)	New development shall protect cultural, archaeological and paleontological resources.	Pursuant to SB 18 (California Government Code Section 65352.3), notice was sent on March 23, 2017 to potentially affected tribes to request consultation regarding the proposed General Plan Amendment. As of July 17, 2017 (90 day timeframe), no tribe requested a consultation. The Tribal Historic Preservation Officer (THPO) from the Cher-Ae Heights Indian Community did respond and did not request consultation or require further study, but did request that a cultural monitor be present during project construction, and this will be made a condition of approval for the Coastal Development Permit. Additionally, the standard condition regarding inadvertent discovery will be included in the conditions of approval.

Resource Protection §3400 §3.30 (TAP)	To protect designated sensitive and critical resource habitats.	The site is relatively flat and developed with public facility (fire station) uses. The fire station currently uses nearby surface water from Martin Creek to supply water for drinking, equipment cleaning, irrigation, and fire suppression. Cal Fire has documented evidence that this water supply is unreliable and potentially unsafe for human consumption. Any new development will be required to comply with the County's Streamside Management Area Ordinance (SMAO). There was no sensitive habitat identified on site. The project was referred to the California Department of Fish and Wildlife, which requested that the current diversion infrastructure be decommissioned to the extent feasible if it is no longer to be used. The proposed water line extension will serve only domestic needs of the fire station; the existing diversion will remain to provide water for fire suppression purposes.
--	---	--

Finding 2. The amendment is necessary to maintain established uses otherwise consistent with a comprehensive view of the plan.

Evidence to Support the Finding:

Cal Fire staffs the fire station year-round and responds to the City of Trinidad for all medical, traffic accident, structural and wildland fire dispatches at the same time the Trinidad Volunteer Fire Department is dispatched. Because the fire station is very close to the City of Trinidad, Cal Fire's engine is usually on-scene faster than the Volunteer response. The fire station currently uses nearby surface water from Martin Creek to supply water for drinking, equipment cleaning, irrigation, and fire suppression. Cal Fire has documented evidence that this water supply is unreliable and potentially unsafe. Therefore, the fire station is looking for an alternative potable water supply.

The proposed extension of City of Trinidad water service to the fire station was initiated as early as 2009, with a preliminary feasibility evaluation by then-Trinidad City Engineer Winzler & Kelly, and submitted to the Humboldt County Local Agency Formation Commission (LAFCo). Results found that the fire station's estimated peak demand of 800 gallons per day is less than 1% of the City of Trinidad's available capacity and that the City has available water supply and could provide the fire station with potable water. In May 2010, Humboldt LAFCo determined that a Cortese-Knox-Hertzberg Act, Section 56133 exemption was applicable for the water service extension, given that the service in question involves a public service provider. Therefore the proposed service extension does not require further LAFCo approval.

California Coastal Commission staff indicated in a summary email on July 11, 2014, that any such extension of water service would be inconsistent with the current Local Coastal Programs (LCP) of both the City of Trinidad and Humboldt County. The project parcel is outside of (but directly adjacent to) the City of Trinidad's City service area. Therefore, amendments to the Trinidad General Plan and the County's Trinidad Area Plan would first need to be locally

adopted and then certified by the Coastal Commission before Coastal Development Permits for the proposed project could be found to be consistent with the LCPs. The applicant is concurrently applying to the City of Trinidad for their necessary coastal plan amendment.

The proposed water line extension would be designed and/or conditioned to serve only the fire station. Cal Fire requests amending the LCPs to allow the extension of water service to just this project, potentially through a targeted exception (LCP text amendment) for this project without extending the service area boundary. The application suggests that the right conditions incorporated into the LCP amendment to prevent growth inducement concerns could limit the scope of the necessary special studies and lessen potential controversy because the fire station is an essential public service facility and the proposed water line will serve only the fire station.

Finding 3. The project is in the public interest.

Evidence to Support the Finding:

The site has been developed with the CalFire Trinidad Fire Station for many years. Cal Fire staffs the fire station year-round and responds to the City of Trinidad for all medical, traffic accident, structural and wildland fire dispatches at the same time the Trinidad Volunteer Fire Department is dispatched. Because the fire station is very close to the City of Trinidad, Cal Fire's engine is usually on-scene faster than the Volunteer response. The change to City of Trinidad domestic water supply will allow for this continued use.

Finding 4. The amendment does not reduce the residential density for any parcel below that utilized by the Department of Housing and Community Development in determining compliance with housing element law.

Evidence to Support the Finding:

The proposed project is sited on lands historically utilized for public facility (fire station) uses. The parcel was not utilized by the Department of Housing and Community Development in determining compliance with housing element law.

Finding 5. The amendment is in conformity with all the policies in Chapter 3 of the Coastal Act.

Evidence to Support the Finding:

Section(s)	Applicable Requirements
Consistency: Administrative Regulations –	The proposed amendments must conform to the policies contained in Chapter 3 of the Coastal Act.
Title 14, § 13551 And	Access (including provisions for access with new development projects, public facilities, lower cost visitor facilities, and public access)
Public	
Resources	
Code, § 30200	

Evidence Supporting Finding: The proposed amendment would not impact any existing access and does not propose any new development other than providing for an alternative domestic water source for the Calfire Trinidad Station. The future CDP will address temporary traffic controls during construction.

Section(s)	Applicable Requirements
Consistency: Administrative Regulations –	The proposed amendments must conform to the policies contained in Chapter 3 of the Coastal Act.
Title 14, § 13551 And	Recreation (including protection of water-oriented activities, ocean- front land protection for recreational uses, aqua- cultural uses, and priority of development purposes).
Public Resources Code, § 30200	
oriented activitie recreation and is	rting Finding: There is no evidence the proposed amendment will affect water- s. The proposed amendment would not impact any existing areas used for located over 3,000 feet from the ocean. The project does not propose any new er than providing for an alternative domestic water source for the Calfire Trinidad

Section(s)	Applicable Requirements
Consistency: Administrative Regulations – Title 14, § 13551	The proposed amendments must conform to the policies contained in Chapter 3 of the Coastal Act. Marine Resources (including protecting biological productivity, prevent hazardous waste spills, diking, filling and dredging, fishing, revetments and
And Public	breakwaters, and water supply and flood)
Resources Code, § 30200	

Evidence Supporting Finding: The property is located remotely from marine resources. There is no evidence the proposed amendment will result in any increase in hazardous waste spills. It will also not result in any diking, filling or dredging, or revetments and breakwaters. There is also no evidence the proposed amendment will affect fishing or water supply. The property would be served by public water from the City of Trinidad, which has determined that it has adequate supply of potable water to serve the domestic needs of the fire station. There are no flood hazards on the property.

Section(s)	Applicable Requirements
Consistency: Administrative Regulations – Title 14, § 13551 And	The proposed amendments must conform to the policies contained in Chapter 3 of the Coastal Act. Land Resources (including environmentally sensitive habitats, agricultural lands, timberlands, and archaeological or paleontological resources)
Public Resources Code, § 30200	

Evidence Supporting Finding: There are no mapped coastal wetland areas on the property. The change to City of Trinidad domestic water would serve to reduce water withdrawn from a local stream (Martin Creek) and would benefit the riparian corridors on the property. The extension of the future water line will cross the south tributary to Martin Creek but will be located within the road prism and will not impact the resource. The project was referred to the North West Information Center (NWIC) and the local tribes to assess the potential for cultural resources at the site. Upon a search of their maps and other information, it was determined that it is unlikely there will be cultural resources would be impacted.

Section(s)	Applicable Requirements
Consistency: Administrative Regulations – Title 14, § 13551 And Public Resources Code, § 30200	The proposed amendments must conform to the policies contained in Chapter 3 of the Coastal Act. Development (including placing new development within or close to existing developed areas, protection of scenic resources, maintenance of public access by encouraging public transit, providing for recreational opportunities within new development, protection of public safety, expansion of public works facilities and priority of coastal dependent developments)

Evidence Supporting Finding: The fire station lies approximately 1 mile north of the City of Trinidad and immediately to the north of the mapped City Service Area. This is an existing facility which provides for public safety. The proposed water line extension is to provide for the domestic water needs of the fire station facility; Martin Creek will continue to supply the water for fire suppression purposes. The City of Trinidad has determined that it has the capacity to provide for this domestic water need while maintaining the necessary reserves for development within the community. To ensure that the extension is limited to the purpose identified in the amendment, Section 3.23B.1 of the TAP will be amended to provide that the service extension is limited "to the CalFire Trinidad Fire Station located at 923 Patricks Point Drive" and "sized so as not to exceed provision of the minimum amount of water needed to serve the fire station for domestic water use only." As restricted, the proposed amendment is consistent with the Development policies of the Coastal Act..

Finding 6. The amendment is in conformance with the requirements of the California Environmental Quality Act.

Evidence to Support the Finding:

Code Section	Summary of Applicable Requirement	Evidence that Supports the Required Finding
CEQA Pub. Res. Code § 30109; Guidelines §15265; Pub. Res. Code § 21080,21	CEQA review required unless exempt.	CEQA does not apply to preparation and adoption by a local agency of local coastal plan amendments. CEQA does not apply to any project of less than one mile in length within a public street or highway for installation of a new pipeline.

Proposed LCP Amendment to the Trinidad Area Plan for the CalFire Trinidad Fire Station

3.23

•••

B. DEVELOPMENT POLICIES

1. Extension of Services

It is the intent of this chapter that extensive rural public service systems, such as water and sewer, not be developed. This is exclusive of such public systems such as roads, electric, gas, telephone, and fire protection systems appropriate to planned levels of development. No permit shall be issued by any agency of the County to a special district or private utility or mutual system proposing to provide such services outside an Urban Limit Line or the area identified as the Westhaven Village area; except that provision of water service shall <u>only</u> be permitted, <u>(i)</u> within the service area, if sized so as not to exceed the maximum number of residential sites and other planned uses which can be developed under the adopted plan<u>, and (ii) to the CalFire Trinidad Fire Station located</u> <u>at 923 Patricks Point Drive, if sized so as not to exceed provision of the minimum</u> <u>amount of water needed to serve the fire station for domestic water use only.</u>

In addition, extension of water service outside of the Urban Limit Line as defined in the plan to the service area or to the CalFire Trindad Fire Station shall only be permitted provided that:

- a. service along the extension will not remove capacity necessary to serve future development on undeveloped lots within the existing serviced areas, whether within the Urban Limit Line or not, to the uses permitted in the plan;
- b. developments to be serviced are compatible with the plan;
- c. the extension of water service will be paid for only by the users of that service;
- d. the existing system is in no way degraded and that fire protection services are in no way impaired; and
- e. the proposed service is found to be in conformance with the resource protection policies of this plan.



COUNTY OF HUMBOLDT Planning and Building Department Current Planning Division

3015 H Street Eureka CA 95501 Phone: (707)445-7541 Fax: (707) 268-3792

Page

2 3 4

12 14 23

25 29

Hearing Date:	August 24, 2017	
To:	Humboldt County Planning Commission	
From:	John Ford, Director, Planning and Building Department	
Subject:	CalFire Trinidad, General Plan Amendment Application Number 10873 Case Numbers GPA 16-004 Assessor's Parcel Number 515-241-011 Trinidad Area	
Table of Contents		
Agenda Item Transmi Executive Summary Draft Resolution	ittal Form	
Maps Location Map Zoning Map Assessor Parcel Map Aerial Map Project Proposal Maps Plot Plan		
Attachments Attachment 1 Recommended Conditions of Approval Attachment 2 Staff Analysis of Required Findings Attachment 3 Draft LCP text amendment for Adoption		

Attachment 4 Applicant's Evidence Supporting the Findings

Attachment 5 Referral Agency Comments

Please contact Michael Wheeler, Senior Planner at 268-3730 if you have any questions about the scheduled public hearing item.

AGENDA ITEM TRANSMITTAL

	Contact
Hearing Date Subject	Michael Wheeler
August 24, 2017 General Plan Amendment	

Project Description: A General Plan Amendment/Local Coastal Plan Amendment to the Trinidad Area Plan to allow for a water line extension from the City of Trinidad's domestic water system to serve the CalFire Trinidad Fire Station.

Project Location: The project is located in Humboldt County, in the Trinidad area, on the east side of Patrick's Point Rd, approximately 1.05 miles north from the intersection of Main Street and Patrick's Point Road, on the property known as 923 Patrick's Point Road.

Present Plan Land Use Designations: Coastal: Public Facility (PF), Density: N/A, Trinidad Area Plan (TAP); inland: Dispersed Housing (DISP HS), Density: One acre per dwelling unit, Northern Humboldt General Plan (NHGP); Slope Stability: Moderate Instability (2)

Present Zoning: (PF2/D;U) Public Facility [Rural] (PF2), Design Review (D); Unclassified (U)

Case Numbers: GPA 16-004

Application Number: 10873

Assessor Parcel Numbers: 515-241-011-000

Applicant CalFire Attn: Mike Duggan 923 Patricks Point Drive Trinidad, CA 95570	Owner		Agent SHN Consulting Engineers and Geologists Attn: Stein Coriell 812 W. Wabash Ave. Eureka, CA 95501
--	-------	--	--

Environmental Review: No. CEQA Exemption Section: 15265-CEQA does not apply to preparation and adoption of a local coastal program amendment pursuant to the Coastal Act.

State Appeal Status: Project is appealable to the California Coastal Commission

Major Issues: None

CALFIRE TRINIDAD GENERAL PLAN AMENDMENT

Case Numbers GPA-16-004 Assessor Parcel Number 515-241-011

RECOMMENDED COMMISSION ACTION:

- 1. Describe the application as part of the Consent Agenda.
- Survey the audience for any person who would like to discuss the application.
- If no one requests discussion, make the following motion to approve the application as a part of the consent agenda:

Move to adopt the exemption and make all of the required findings for approval based on evidence in the staff report and public testimony, and recommend the CalFire project to the Board of Supervisors for approval as described in the Agenda Item Transmittal, subject to the recommended conditions of approval.

Executive Summary: The project before the Planning Commission is a General Plan Amendment (GPA) /Local Coastal Plan Amendment to the Trinidad Area Plan to allow for a water line extension from the City of Trinidad domestic water system to serve CalFire's Trinidad Fire Station. Cal Fire staffs the fire station year-round and responds to the City of Trinidad for all medical, traffic accident, structural and wildland fire dispatches, at the same time the Trinidad Volunteer Fire Department is dispatched. Because the fire station is very close to the City of Trinidad, Cal Fire's engine is usually on-scene faster than the Volunteer response. The fire station currently uses nearby surface water from Martin Creek to supply water for drinking, equipment cleaning, irrigation, and fire suppression. Cal Fire has documented evidence that this water supply is unreliable and potentially unsafe. Therefore, the fire station is looking for an alternative potable water supply.

The CalFire property is located outside of the mapped water service area of the Trinidad area plan and so requires a Local Coastal Plan Amendment to allow for extension of domestic water service from the City of Trinidad. The approach proposed is to add language to the Trinidad Area Plan that allows for a specific exception for providing the water service only to the CalFire Trinidad Station similar to what was done in the McKinleyville Area Plan to provide service to the Coast Guard Station.

The proposed extension of City of Trinidad water service to the fire station was initiated as early as 2009, with a preliminary feasibility evaluation by then-Trinidad City Engineer Winzler & Kelly, and submitted to the Humboldt County Local Agency Formation Commission (LAFCo). Results found that the fire station's estimated peak demand of 800 gallons per day is less than 1% of the City of Trinidad's available capacity and that the City has available water supply and could provide the fire station with potable water. In May 2010, Humboldt LAFCo determined that a Cortese-Knox-Hertzberg Act, Section 56133 exemption was applicable for the water service extension, given that the service in question involves a public service provider. Therefore the proposed service extension does not require further LAFCo approval. The proposed project is concurrently undergoing a review by the City of Trinidad and requires the City also amend their general plan.

ALTERNATIVES: The Planning Commission could elect not to approve the project. This alternative should be implemented if your Commission is unable to make all of the required findings. Planning Division staff is confident that the required findings can be made and does not recommend further consideration of this alternative.

RESOLUTION OF THE PLANNING COMMISSION OF THE COUNTY OF HUMBOLDT Resolution Number 17-

1

ŧ

Case Numbers: GPA 16-004 Assessor Parcel Number 515-241-011

Makes the required findings for certifying compliance with the California Environmental Quality Act and conditionally approves the CalFire Trinidad General Plan Amendment/Local Coastal Plan Amendment.

WHEREAS, the applicant has submitted an application and evidence in support of approving a General Plan Amendment/Local Coastal Plan Amendment to the Trinidad Area Plan to allow for a water line extension from the City of Trinidad domestic water system to serve CalFire's Trinidad Fire Station; and

WHEREAS, the project may be approved if it can be found that: (1) The proposed change is in the public interest; and (2) The proposed change is consistent with the General Plan, (3) The proposed change does not reduce the residential density for any parcel below that utilized by the Department of Housing and Community Development in determining compliance with housing element law; and (4) The amendment is in conformity with all the policies in Chapter 3 of the Coastal Act; and

WHEREAS, the County Planning Division reviewed the submitted application and evidence and referred the application and evidence to involved reviewing agencies for site inspections, comments and recommendations; and

WHEREAS, the amendment is in conformity with all the policies in Chapter 3 of the Coastal Act; and

WHEREAS, the project is exempt per Section 15265 of the California Environmental Quality Act (CEQA); and

WHEREAS, the County Planning Department has prepared, posted for public review, and filed with the Planning Commission reports with evidence, findings, and conclusions showing that evidence does exist in support of making the required findings for granting the project (Case Nos.: GPA-16-004); and

WHEREAS, the Planning Commission has reviewed and considered said reports and other written evidence and testimony presented to the Commission; and

WHEREAS, the Planning Commission held a public hearing on this matter to receive other evidence and testimony;

NOW, THEREFORE, be it resolved, determined, and ordered by the Humboldt County Planning Commission that the following findings be and are hereby made:

- 1. The project is exempt per Section 15265 of the CEQA Guidelines;
- 2. The proposed General Plan Amendment/LCP Amendment is in the public interest;
- 3. The proposed General Plan Amendment/LCP Amendment is consistent with the General Plan:
- 4. The amendment does not reduce the residential density for any parcel below that utilized by the Department of Housing and Community Development in determining compliance with housing element law;
- 5. The amendment is in conformity with all the policies in Chapter 3 of the Coastal Act;

- 6. The Planning Commission makes the findings in Attachment 2 of the Planning Division staff report for Case Nos.: GPA-16-004 based on the submitted evidence; and
- The Planning Commission approves the proposed project as recommended and conditioned in the Planning Division Staff Report for Case Nos.: GPA-16-004.

{

BE IT FURTHER RESOLVED that the Planning Commission recommends that the Board of Supervisors of the County of Humboldt:

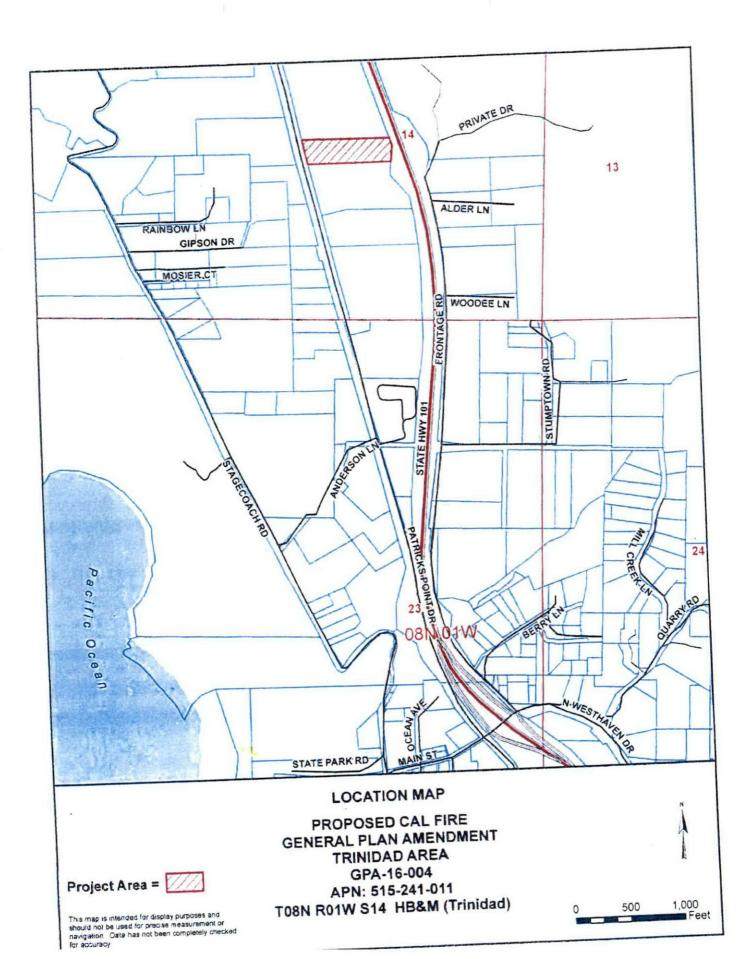
- 1. Hold a public hearing in the manner prescribed by law.
- 2. Adopt the necessary findings prepared by Planning Staff.
- 3. Approve the General Plan Amendment/LCP Amendment.
- Adopt Resolution ____ amending the text of the Trinidad Area Plan to allow for a water line extension from the City of Trinidad domestic water system to serve CalFire's Trinidad Fire Station.
- 5. Direct the Planning Staff to prepare and file a Notice of Exemption with the County Clerk and Office of Planning and Research.

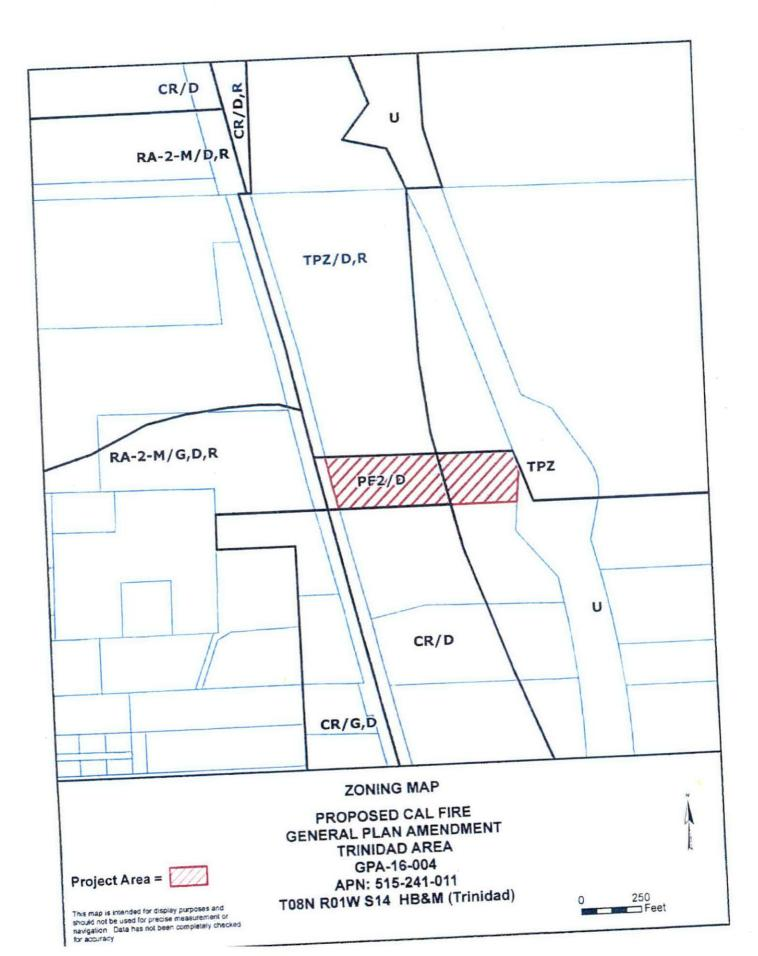
The motion was made by Commissioner _____and seconded by Commissioner _____.

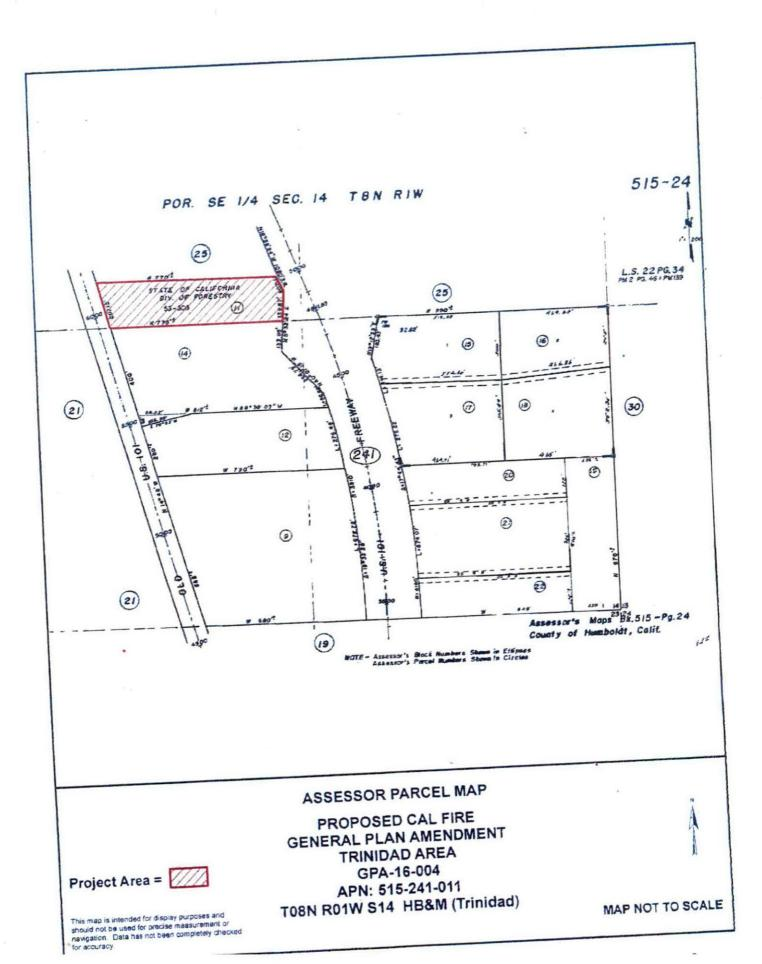
AYES: Commissioners NOES: Commissioners ABSENT: Commissioners DECISION:

I, John Ford, Secretary to the Planning Commission of the County of Humboldt, do hereby certify the foregoing to be a true and correct record of the action taken on the above entitled matter by said Commission at a meeting held on the date noted above.

> John Ford Director, Planning and Building Department



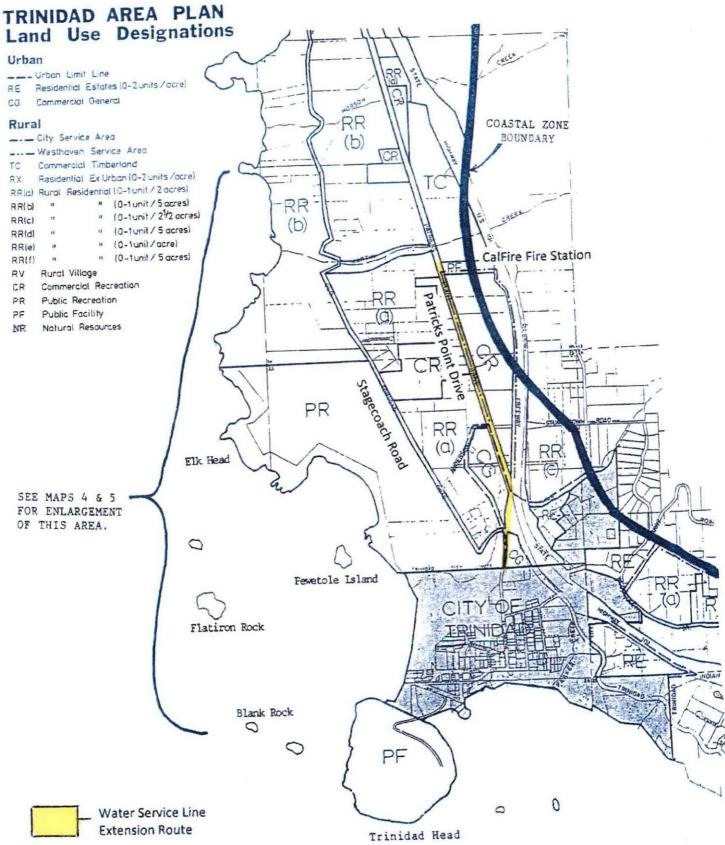


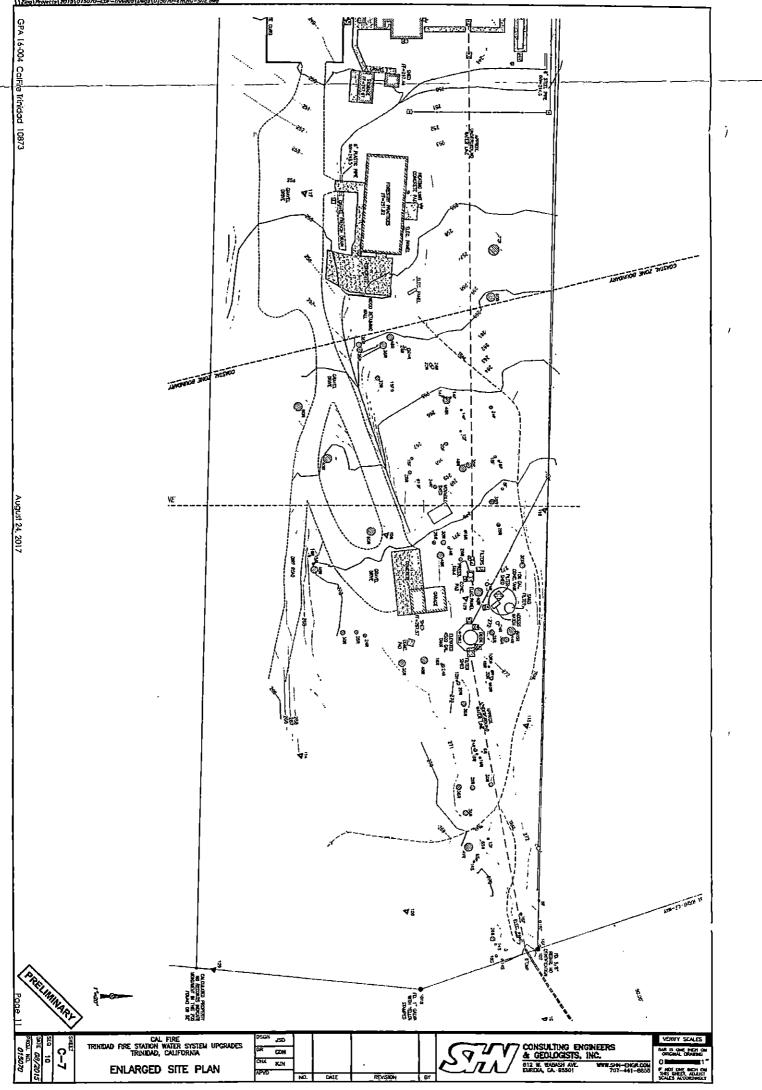




Trinidad Area Plan







SALED: 8/25/2015 11:36 AM DREWELL, PLOTED: 9/25/2015 11:36 AM OVRIS & NEWELL \\Zegq\Provers\2015\015070-CDF-Triving\Dregs\015070-ENERG-SIE dra

ATTACHMENT 1

ť

CONDITIONS OF APPROVAL

Approval of the General Plan Amendment/LCP Amendment is conditioned on the following terms and requirements that must be satisfied before the project can be scheduled for action by the Board of Supervisors.

- The applicant shall submit a check payable to Humboldt County Recorder in the amount of \$50.00. Note: If a required filing fee is not paid for the project, the project will not be operative, vested or final and any local permits issued for the project will be invalid (Section 711.4(c)(3) of the State Fish and Game Code).
- 2. The applicant is required to pay for permit processing on a time and material basis as set forth in the schedule of fees and charges as adopted by ordinance of the Humboldt County Board of Supervisors. The Department will provide a bill to the applicant upon file close out after the Planning Commission decision. Any and all outstanding Planning fees to cover the processing of the application to decision by the Hearing Officer shall be paid to the Humboldt County Planning Division, 3015 H Street, Eureka.

Informational Notes:

 The project site is not located within an area where known cultural resources have been located. However, as there exists the possibility that undiscovered cultural resources may be encountered during construction activities, the following mitigation measures are required under state and federal law:

If archaeological resources are encountered during construction activities, the contractor on site shall cease all work in the immediate area and within a 50 foot buffer of the discovery location. A qualified archaeologist as well as the appropriate Tribal Historic Preservation Officer(s) are to be contacted to evaluate the discovery and, in consultation with the applicant and lead agency, develop a treatment plan in any instance where significant impacts cannot be avoided.

The Native American Heritage Commission (NAHC) can provide information regarding the appropriate Tribal point(s) of contact for a specific area; the NAHC can be reached at 916-653-4082. Prehistoric materials may include obsidian or chert flakes, tools, locally darkened midden soils, groundstone artifacts, shellfish or faunal remains, and human burials. If human remains are found, California Health and Safety Code 7050.5 requires that the County Coroner be contacted immediately at 707-445-7242. If the Coroner determines the remains to be Native American, the NAHC will then be contacted by the Coroner to determine appropriate treatment of the remains pursuant to PRC 5097.98. Violators shall be prosecuted in accordance with PRC Section 5097.99.

- The applicant and successors are ultimately responsible for ensuring compliance with this condition.
- Upon certification of the proposed amendment to the Local Coastal Program (LCP), the Department may receive and process a coastal development permit (CDP) for the proposed water line extension project. Referral comments submitted for this LCP amendment would apply to the CDP application, including:

a. Prior to installation of the water main line, the applicant must apply for and obtain an Encroachment Permit for all work in the County maintained right-of-way of Patrick's Point Drive (3N010). Any future connections to the water line will require a separate Encroachment Permit.

ļ

t

1

- b. The water meter shall be installed outside the County right-of-way on the subject parcel, APN 515-241-011.
- c. The current stream diversion infrastructure shall be decommissioned to the extent feasible if it is no longer to be used, and riparian vegetation shall be planted onsite to mitigate for any areas of disturbance.
- d. The Trinidad Rancheria suggests that a Cultural Monitor be present during project construction.

ATTACHMENT 2

Staff Analysis of the Evidence Supporting the Required Findings

1

A. Required Findings for General Plan Amendments/Zone Reclassifications

The General Plan of Humboldt County is a dynamic document that can be modified to reflect changing social, economic or environmental conditions, or changes in state law. These changes include changing property from one plan designation or zone to another. Per Section 1452.2, *Findings Required*, of the Fortuna Area Community Plan and the Framework Plan, an amendment may be approved if:

- 1. Base information or physical conditions have changed; or
- 2. Community values and assumptions have changed; or
- 3. There is an error in the plan; or
- 4. To maintain established uses otherwise consistent with a comprehensive view of the plan.

B. State Planning and Zoning Law(Government Code §65300 et seq.) and Sections 312-50.3 and 312-50.8 of the Humboldt County Code Zoning Regulations, Required Findings for All Amendments, may be approved only if the following applicable findings are made:

- 1. The amendment is in the public interest;
- 2. The amendment is consistent with the General Plan;
- 3. The amendment does not reduce the residential density for any parcel below that utilized by the Department of Housing and Community Development in determining compliance with housing element law.
- 4. Required Findings for Consistency with the Coastal Act Plan Amendments & Zone Reclassifications

Title 14, §13551 of the Coastal Commission's Administrative Regulations, and Public Resources Code, §30200 requires proposed amendments to conform to the policies contained in Chapter 3 of the Coastal Act, which sets forth policies regarding the following issues:

Finding: Access (including provisions for access with new development projects, public facilities, lower cost visitor facilities, and public access).

- Finding: Recreation (including protection of water-oriented activities, ocean-front land protection for recreational uses, aqua- cultural uses, and priority of development purposes).
- Finding: Marine Resources (including protecting biological productivity, prevent hazardous waste spills, diking, filling and dredging, fishing, revetments and breakwaters, and water supply and flood control).
- Finding: Land Resources (including protection of environmentally sensitive habitats, agricultural lands, timberlands, and archaeological or paleontological resources)
- Finding: Development (including placing new development within or close to existing developed areas, protection of scenic resources, maintenance of public access by encouraging public transit, providing for recreational opportunities within new development, protection of public safety, expansion of public works facilities and priority of coastal dependent developments)

Finally, the California Environmental Quality Act (CEQA) states that one of the following findings must be made prior to approval of any development which is subject to the regulations of CEQA:

• The project either is categorically or statutorily exempt; or

1

• There is no substantial evidence that the project will have a significant effect on the environment or any potential impacts have been mitigated to a level of insignificance and a negative declaration has been prepared pursuant to Section 15070 of the CEQA Guidelines; or

ŧ.

1

• An environmental impact report (EIR) has been prepared and all significant environmental effects have been eliminated or mitigated to a level of insignificance, or the required findings in Section 15091 of the CEQA Guidelines are made.

Evidence to support the findings

(Findings for Undertaking Plan Amendments)

A. The amendment is necessary to maintain established uses otherwise consistent with a comprehensive view of the plan.

Cal Fire staffs the fire station year-round and responds to the City of Trinidad for all medical, traffic accident, structural and wildland fire dispatches at the same time the Trinidad Volunteer Fire Department is dispatched. Because the fire station is very close to the City of Trinidad, Cal Fire's engine is usually on-scene faster than the Volunteer response. The fire station currently uses nearby surface water from Martin Creek to supply water for drinking, equipment cleaning, irrigation, and fire suppression. Cal Fire has documented evidence that this water supply is unreliable and potentially unsafe. Therefore, the fire station is looking for an alternative potable water supply.

((

The proposed extension of City of Trinidad water service to the fire station was initiated as early as 2009, with a preliminary feasibility evaluation by then-Trinidad City Engineer Winzler & Kelly, and submitted to the Humboldt County Local Agency Formation Commission (LAFCo). Results found that the fire station's estimated peak demand of 800 gallons per day is less than 1% of the City of Trinidad's available capacity and that the City has available water supply and could provide the fire station with potable water. In May 2010, Humboldt LAFCo determined that a Cortese-Knox-Hertzberg Act, Section 56133 exemption was applicable for the water service extension, given that the service in question involves a public service provider. Therefore the proposed service extension does not require further LAFCo approval.

California Coastal Commission staff indicated in a summary email on July 11, 2014, that any such extension of water service would be inconsistent with the current Local Coastal Programs (LCP) of both the City of Trinidad and Humboldt County. The project parcel is outside of (but directly adjacent to) the City of Trinidad's City service area. Therefore, amendments to the Trinidad General Plan and the County's Trinidad Area Plan would first need to be locally adopted and then certified by the Coastal Commission before Coastal Development Permits for the proposed project could be found to be consistent with the LCPs. The applicant is concurrently applying to the City of Trinidad for their necessary coastal plan amendment.

The proposed water line extension would be designed and/or conditioned to serve only the fire station. Cal Fire requests amending the LCPs to allow the extension of water service to just this project, potentially through a targeted exception (LCP text amendment) for this project without extending the service area boundary. The application suggests that the right conditions incorporated into the LCP amendment to prevent growth inducement concerns could limit the scope of the necessary special studies and lessen potential controversy because the fire station is an essential public service facility and the proposed water line will serve only the fire station.

Staff believes that it can be demonstrated that the proposed change will maintain the established uses on the property otherwise consistent with a comprehensive view of the plan. Therefore, staff believes that the findings can be made on the basis of the submitted evidence.

(Findings for Consideration of Amendments)

B.1 The project is in the public interest: The site has been developed with the CalFire Trinidad Fire Station for many years. Cal Fire staffs the fire station year-round and responds to the City of Trinidad for all medical, traffic accident, structural and wildland fire dispatches at the same time

the Trinidad Volunteer Fire Department is dispatched. Because the fire station is very close to the City of Trinidad, Cal Fire's engine is usually on-scene faster than the Volunteer response. The change to City of Trinidad domestic water supply will allow for this continued use.

B.2. The project is consistent with the General Plan: The following table identifies the evidence which supports finding that the proposed project is in conformance with all applicable policies and standards in Chapter 2-4 of the Framework Plan (FRWK) and Trinidad Area Plan (TAP).

.

Plan Section(s)	Summary of Applicable Goal, Policy or Standard	Evidence Which Supports Making the General Plan Conformance Finding
Land Use: Public Facility §4.30 (TAP)	Primary and Compatible uses: public facilities.	The existing CalFire Trinidad Fire Station is a public facility and this land use will continue.
Hazards: §3100 (FMWK) §3.16 (TAP)	New development shall minimize risk to life and property in areas of high geologic, flood and fire hazards. Assure stability and structural integrity, neither create or contribute to erosion, geologic instability, or destruction of surrounding areas or in any way require construction of protective devices that would substantially alter natural landforms along bluffs or cliffs	No new development is proposed other than provision of an alternate domestic water source. The property is located within Flood Zone "C", areas outside the 100 year Flood Zone. The parcel has a high fire hazard rating and is outside of a fire protection district. CalFire provides fire protection services within County Service Area #4. This station provides year-round fire protection service. The extension of the water line will be within the existing roadway prism. No new cults or fills are necessary. An encroachment permit from County Public Works will be required. The project location is in an area of Moderate Instability (2) on lands with an average slope of less than 15%. The Building Inspection Division is recommending approval of the project.

Archaeological & Paleontological Resources §3500 §3.17 (TAP)	New development shall protect cultural, archaeological and paleontological resources.	Pursuant to SB 18 (California Government Code Section 65352.3), notice was sent on March 23, 2017 to potentially affected tribes to request consultation regarding the proposed General Plan Amendment. As of July 17, 2017 (90 day timeframe), no tribe requested a consultation. The Tribal Historic Preservation Officer (THPO) from the Cher-Ae Heights Indian Community did respond and did not request consultation or require further study, but did request that a cultural monitor be present during project construction, and this will be made a condition of approval for the Coastal Development Permit. Additionally, the standard condition regarding inadvertent discovery will be included in the conditions of approval.
Resource Protection §3400 §3.30 (TAP)	To protect designated sensitive and critical resource habitats.	The site is relatively flat and developed with public facility (fire station) uses. The fire station currently uses nearby surface water from Martin Creek to supply water for drinking, equipment cleaning, irrigation, and fire suppression. Cal Fire has documented evidence that this water supply is unreliable and potentially unsafe for human consumption. Any new development will be required to comply with the County's Streamside Management Area Ordinance (SMAO). There was no sensitive habitat identified on site. The project was referred to the California Department of Fish and Wildlife, which requested that the current diversion infrastructure be decommissioned to the extent feasible if it is no longer to be used. The proposed water line extension will serve only domestic needs of the fire station; the existing diversion will remain to provide water for fire suppression purposes.

.

.

. (

B.3. Impact on Residential Density Target: The following table identifies the evidence which supports finding that the proposed project will not reduce the residential density for any parcel below that utilized by the Department of Housing and Community Development in determining compliance with housing element law.

l

ł

ŧ

Code Section	Summary of Applicable Requirement	Evidence that Supports the Required Finding
312-17.1.5 and 322-3.1 Housing Element Densities	The proposed development does not reduce the residential density for any parcel below that utilized by the Department of Housing and Community Development in determining compliance with housing element law (the mid point of the density range specified in the plan designation), except where: 1) the reduction is consistent with the adopted general plan including the housing element; and 2) the remaining sites identified in the housing element are adequate to accommodate the County share of the regional housing need; and 3) the property contains insurmountable physical or environmental limitations and clustering of residential units on the developable portions of the site has been maximized.	The proposed project is sited on lands historically utilized for public facility (fire station) uses. The parcel was not utilized by the Department of Housing and Community Development in determining compliance with housing element law.

B.4. Conformity with Chapter 3 of the Coastal Act

ł

Section(s)	Applicable Requirements
Consistency: Administrative Regulations –	The proposed amendments must conform to the policies contained in Chapter 3 of the Coastal Act.
Title 14, § 13551 And	Access (including provisions for access with new development projects, public facilities, lower cost visitor facilities, and public access)
Public	· · · · · ·
Resources	
Code, § 30200	

ź

Evidence Supporting Finding: The proposed amendment would not impact any existing access and does not propose any new development other than providing for an alternative domestic water source for the Calfire Trinidad Station. The future CDP will address temporary traffic controls during construction.

Applicable Requirements
The proposed amendments must conform to the policies contained in Chapter 3 of the Coastal Act.
Recreation (including protection of water-oriented activities, ocean- front land protection for recreational uses, aqua- cultural uses, and priority of development
purposes).

Evidence Supporting Finding: There is no evidence the proposed amendme oriented activities. The proposed amendment would not impact any existing areas used for recreation and is located over 3,000 feet from the ocean. The project does not propose any new development other than providing for an alternative domestic water source for the Calfire Trinidad Station.

Section(s)	Applicable Requirements	
Consistency: Administrative Regulations – Title 14, § 13551 And Public Resources Code, § 30200	The proposed amendments must conform to the policies contained in Chapter 3 of the Coastal Act. Marine Resources (including protecting biological productivity, prevent hazardous waste spills, diking, filling and dredging, fishing, revetments and breakwaters, and water supply and flood)	
Evidence Supporting Finding: The property is located remotely from marine resources. There is no evidence the proposed amendment will result in any increase in hazardous waste spills. It will also not result in any diking, filling or dredging, or revetments and breakwaters. There is also no evidence the proposed amendment will affect fishing or water supply. The property would be served by public water from the City of Trinidad, which has determined that it has adequate supply of potable water to serve the domestic needs of the fire station. There are no flood hazards on the property.		

Section(s)	Applicable Requirements
Consistency: Administrative Regulations – Title 14, § 13551 And	The proposed amendments must conform to the policies contained in Chapter 3 of the Coastal Act. Land Resources (including environmentally sensitive habitats, agricultural lands, timberlands, and archaeological or paleontological resources)
Public Resources Code & 30200	ing Finding: There are no mapped coastal wetland areas on the property. Th

ĺ

Evidence Supporting Finding: There are no mapped coastal working arous of the property change to City of Trinidad domestic water would serve to reduce water withdrawn from a local stream (Martin Creek) and would benefit the riparian corridors on the property. The extension of the future water line will cross the south tributary to Martin Creek but will be located within the road prism and will not impact the resource. The project was referred to the North West Information Center (NWIC) and the local tribes to assess the potential for cultural resources at the site. Upon a search of their maps and other information, it was determined that it is unlikely there will be cultural resources would be impacted.

Section(s)	Applicable Requirements
Consistency: Administrative Regulations – Title 14, § 13551 And Public Resources	The proposed amendments must conform to the policies contained in Chapter 3 of the Coastal Act. Development (including placing new development within or close to existing developed areas, protection of scenic resources, maintenance of public access by encouraging public transit, providing for recreational opportunities within new development, protection of public safety, expansion of public works facilities and priority of coastal dependent developments)
and immediately provides for public needs of the fire	ting Finding: The fire station lies approximately 1 mile north of the City of Trinidad to the north of the mapped City Service Area. This is an existing facility which ic safety. The proposed water line extension is to provide for the domestic water station facility; Martin Creek will continue to supply the water for fire suppression City of Trinidad has determined that it has the capacity to provide for this need while maintaining the necessary reserves for development within the

domestic water need while maintaining the necessary reserves for development within the community. To ensure that the extension is limited to the purpose identified in the amendment, Section 3.23B.1 of the TAP will be amended to provide that the service extension is limited "to the CalFire Trinidad Fire Station located at 923 Patricks Point Drive" and "sized so as not to exceed provision of the minimum amount of water needed to serve the fire station for domestic water use only." As restricted, the proposed amendment is consistent with the Development policies of the Coastal Act.

Environmental Impact: The following table identifies the evidence which supports finding that the proposed location of the use and conditions under which it may be operated or maintained will not be detrimental to the public health, safety or welfare, or materially injurious to properties or improvements in the vicinity, and will not adversely impact the environment.

ļ

í

1

ţ

CEQACEQA review requiredCEQA does not apply to preparation and adoption by§15265unless exemptlocal agency of local coastal plan amendments.	Code Section	Summary of Applicable Requirement	Evidence that Supports the Required Finding
	CEQA	CEQA review required	CEQA does not apply to preparation and adoption by a local agency of local coastal plan amendments.

Attachment 3

ł

Draft LCP Text Amendment for Adoption

Proposed LCP Amendment to the Trinidad Area Plan for the CalFire Trinidad Fire Station

3.23

...

B. DEVELOPMENT POLICIES

{

1. Extension of Services

It is the intent of this chapter that extensive rural public service systems, such as water and sewer, not be developed. This is exclusive of such public systems such as roads, electric, gas, telephone, and fire protection systems appropriate to planned levels of development. No permit shall be issued by any agency of the County to a special district or private utility or mutual system proposing to provide such services outside an Urban Limit Line or the area identified as the Westhaven Village area; except that provision of water service shall <u>only</u> be permitted, (1) within the service area, if sized so as not to exceed the maximum number of residential sites and other planned uses which can be developed under the adopted plan, and (ii) to the CalFire Trinidad Fire Station located at 923 Patricks Point Drive, if sized so as not to exceed provision of the minimum amount of water needed to serve the fire station for domestic water use only.

In addition, extension of water service outside of the Urban Limit Line as defined in the plan to the service area or to the CalFire Trindad Fire Station shall only be permitted provided that:

- a. service along the extension will not remove capacity necessary to serve future development on undeveloped lots within the existing serviced areas, whether within the Urban Limit Line or not, to the uses permitted in the plan;
- b. developments to be serviced are compatible with the plan;
- c. the extension of water service will be paid for only by the users of that service;
- d. the existing system is in no way degraded and that fire protection services are in no way impaired; and
- e. the proposed service is found to be in conformance with the resource protection policies of this plan.
- •••

ATTACHMENT 4

ſ

...

Applicant's Evidence in Support of the Required Findings

Attachment 4 includes a listing of all written evidence that has been submitted by the applicant in support of making the required findings. The following materials are on file with the Planning Division unless otherwise noted:

Application Form (on file)

í

- Plot Plan/Tentative Map Checklist
- Present Owners' Deeds (on file)
- Applicant's request for amendment (attached)

Proposed Extension of City of Trinidad Water Service to CAL FIRE Trinidad Station

t

Project Description

Introduction

í

On behalf of CAL FIRE, SHN Engineers & Geologists has prepared this project description for the CAL FIRE Humboldt-Del Norte Unit Trinidad Fire Station, located at 923 Patrick's Point Drive (Assessor's parcel number 515-241-011), in the community of Trinidad, in Humboldt County, California (Figure 1). The fire station is located approximately 1 mile beyond (north of) the City of Trinidad sphere of influence (SOI). It is within County Service Area Number Four (CSA4), which provides year-round fire protection service from McKinleyville to Orick. The proposed project is located within the California Coastal Zone and requires coastal development permits (CDPs) from both the City of Trinidad and the County of Humboldt.

SHN has prepared this project description to provide the California Coastal Commission (CCC), Humboldt County Planning and Building Department, and the City of Trinidad's Department of Planning and Building Services with information regarding the proposed extension of the City of Trinidad's water service to the CAL FIRE Trinidad Fire Station.

Background

CAL FIRE staffs the fire station year-round and responds to the City of Trinidad for all medical, traffic accident, structural and wildland fire dispatches at the same time the Trinidad Volunteer Fire Department is dispatched. Because the fire station is very close to the City of Trinidad and is staffed, CAL FIRE's engine is usually on-scene faster than the Volunteer response. CAL FIRE is and has been providing this service at no cost to the City, clearly demonstrating a public service and public good to the City, as well as surrounding areas.

Existing site features at the CAL FIRE Trinidad Station (fire station) are shown on Figures 2a and 2b. Currently, the fire station uses nearby surface water from Martin Creek to supply water for drinking, equipment cleaning, irrigation, and fire suppression. CAL FIRE has documented evidence that this water supply is unreliable and potentially unsafe and therefore the fire station is looking for an alternative potable water supply.

The proposed extension of City of Trinidad water service to the fire station was initiated as early as 2009, with a preliminary feasibility evaluation, conducted by Trinidad City Engineer Winzler & Kelly, and submitted to Humboldt Local Agency Formation Commission (LAFCo). The evaluation was to determine the potential water demand from the fire station, the available water supply from the City of Trinidad, and the infrastructure necessary to make the connection. Results found that the fire station's estimated peak demand of 800 gallons per day is less than 1% of the City of Trinidad's available capacity and that the City has available water supply and could provide the fire station with potable water.

5.1

^{\\}Eureka\Projects\2015\015070-CDF-Trinidad\PUBS\Rpts\20150825-DraftProjectDescrip.docx

In May 2010, Humboldt LAFCo determined that a Cortese-Knox-Hertzberg Act, Section 56133 exemption was applicable for the water service extension, given that the service in question involves a public service provider. Consequently, on May 19, 2010, Humboldt LAFCo approved CAL FIRE's application, and passed and adopted Resolution 10-07 determining that a LAFCo exemption applies for the water service extension from the City of Trinidad to serve the fire station; therefore the proposed service extension does not require LAFCo approval.

However, in response to a CAL FIRE request, the CCC indicated in a summary email on July 11, 2014, that any such extension of water service would be inconsistent with the current Local Coastal Programs (LCP) of both the City of Trinidad and Humboldt County. The project parcel is outside of (directly adjacent to, on the north side of) the City of Trinidad's City service area/City service limit line (Figures 3 and 4). Therefore, amendments to the Trinidad General Plan and the Trinidad Area Plan would first need to be locally adopted and then certified by the CCC before CDPs for the proposed project could be found to be LCP-consistent and approved.

Proposed Project

The proposed water line will serve only the fire station. Once potable water has been extended to the site from City of Trinidad, the station will continue to use the existing surface water supply for equipment cleaning, irrigation, and fire suppression, thus limiting the potable water demand to indoor water use. Engineering design is required for the installation of a 1.5-inch water line along Patrick's Point Drive (PPD; approximately 5,400 linear feet), and the connection to the existing 10,000-gallon tank at the facility (approximately 600 linear feet). It is anticipated that the water line along PPD will be installed using horizontal directional drilling (HDD) to a meter at the station, and the connection from the meter at PPD to the existing facility water tank will be installed using open trenching. The project also includes the installation of a new 20,000-gallon concrete water tank for utility water/fire suppression storage; a geotechnical investigation will be needed for design purposes. The existing water supply system will be retrofitted to supply partially-treated utility water. The existing storage building will be demolished and a new building will be constructed to house the water treatment systems and pump components. New piping from the existing 10,000-gallon potable water tank to the buildings will be installed.

Design requirements for upgrading the water system at the site are expected to include design plan and profile drawings for the installation of the potable and utility water lines, including connections to the new and existing water storage tanks, the new water treatment system, and existing buildings and hose bibs. Plans will include a chlorination dosing system for the new potable water system and an evaluation of system hydraulics for the selection of adequate booster

pumps. Plans will include subsurface characterization and geotechnical investigations to provide geotechnical analysis and conclusions to aid in the design of the waterline alignment and present recommendations and design criteria. SHN will prepare initial permitting documents for review by the City of Trinidad and the County of Humboldt, including grading and encroachment permits.

CAL FIRE would like to explore the possibility of amending the LCPs to allow the extension of water service to just this project, potentially a targeted exception for this project without extending the service area boundary. With the right conditions incorporated into the LCP amendment to

\\Eureka\Projects\2015\015070-CDF-Trinidad\PUBS\Rpts\20150825-DraftProjectDescrip.docx

Page 27

Sil

prevent growth inducement concerns, this could limit the scope of necessary special studies. Potential controversy might also be lessened because the fire station is an essential public service facility and the proposed water line will serve only the fire station.

í 1

Attachments: Figure 1: Site Location Map Figures 2a and 2b: Trinidad FFS: Topographic Survey Figure 3: Trinidad General Plan Land Use Figure 4: Trinidad Area Plan Land Use Designations

Page 28

ATTACHMENT 5 Referral Agency Comments

ł

1

ł

The project was referred to the following referral agencies for review and comment. Those agencies that provided written comments are checked off.

C	igencies that provided without a		dation	Attached	On File	4
		Response	Recommendation		V	ł
ſ	Referral Agency	1	Approval] 🗸	1
		1	Comments		\	1
	County Public Works, Land Use				Ţ ✓	Ì
			Approval .			4
F	Division County Division of Environmental		1		\top	
1			Recommends	_		4
T	Health California Department of Fish and	_	decommissioning			
			Standard comments			
Ì	Wildlife California Department of Forestry		· · · · · · · · · · · · · · · · · · ·			
	and Fire Protection		1 mignitor			
	Caltrans		Recommends monitor			
	This island Rancheria					

Trinidad Rancheria

ATTACHMENT C

Planning Commission Resolution

.

.

.

.

.

.

.

RESOLUTION OF THE PLANNING COMMISSION OF THE COUNTY OF HUMBOLDT Resolution Number 17- 50

Case Numbers: GPA 16-004 Assessor Parcel Number 515-241-011

Makes the required findings for certifying compliance with the California Environmental Quality Act and conditionally approves the CalFire Trinidad General Plan Amendment/Local Coastal Plan Amendment.

WHEREAS, the applicant has submitted an application and evidence in support of approving a General Plan Amendment/Local Coastal Plan Amendment to the Trinidad Area Plan to allow for a water line extension from the City of Trinidad domestic water system to serve CalFire's Trinidad Fire Station; and

WHEREAS, the project may be approved if it can be found that: (1) The proposed change is in the public interest; and (2) The proposed change is consistent with the General Plan, (3) The proposed change does not reduce the residential density for any parcel below that utilized by the Department of Housing and Community Development in determining compliance with housing element law; and (4) The amendment is in conformity with all the policies in Chapter 3 of the Coastal Act; and

WHEREAS, the County Planning Division reviewed the submitted application and evidence and referred the application and evidence to involved reviewing agencies for site inspections, comments and recommendations; and

WHEREAS, the amendment is in conformity with all the policies in Chapter 3 of the Coastal Act; and

WHEREAS, the project is exempt per Section 15265 of the California Environmental Quality Act (CEQA); and

WHEREAS, the County Planning Department has prepared, posted for public review, and filed with the Planning Commission reports with evidence, findings, and conclusions showing that evidence does exist in support of making the required findings for granting the project (Case Nos.: GPA-16-004); and

WHEREAS, the Planning Commission has reviewed and considered said reports and other written evidence and testimony presented to the Commission; and

WHEREAS, the Planning Commission held a public hearing on this matter to receive other evidence and testimony;

NOW, THEREFORE, be it resolved, determined, and ordered by the Humboldt County Planning Commission that the following findings be and are hereby made:

- 1. The project is exempt per Section 15265 of the CEQA Guidelines;
- 2. The proposed General Plan Amendment/LCP Amendment is in the public interest;
- 3. The proposed General Plan Amendment/LCP Amendment is consistent with the General Plan;

- 4. The amendment does not reduce the residential density for any parcel below that utilized by the Department of Housing and Community Development in determining compliance with housing element law;
- 5. The amendment is in conformity with all the policies in Chapter 3 of the Coastal Act;
- 6. The Planning Commission makes the findings in Attachment 2 of the Planning Division staff report for Case Number GPA-16-004 based on the submitted evidence; and
- 7. The Planning Commission approves the proposed project as recommended and conditioned in the Planning Division Staff Report for Case Number GPA-16-004.

BE IT FURTHER RESOLVED that the Planning Commission recommends that the Board of Supervisors of the County of Humboldt:

- 1. Hold a public hearing in the manner prescribed by law.
- 2. Adopt the necessary findings prepared by Planning Staff.
- 3. Approve the General Plan Amendment/LCP Amendment.
- Adopt Resolution _____ amending the text of the Trinidad Area Plan to allow for a water line extension from the City of Trinidad domestic water system to serve CalFire's Trinidad Fire Station.
- 5. Direct the Planning Staff to prepare and file a Notice of Exemption with the County Clerk and Office of Planning and Research.

The motion was made by Commissioner Shepherd and seconded by Commissioner Edmonds.

AYES: Commissioners Mitchell, Levy, McKenny, Morris, Edmonds, Shepherd and Bongio DECISION: Motion carries 7/0.

I, John Ford, Secretary to the Planning Commission of the County of Humboldt, do hereby certify the foregoing to be a true and correct record of the action taken on the above entitled matter by said Commission at a meeting held on the date noted above.

John Ford

Director, Planning and Building Department

ATTACHMENT D Resolution of Transmittal to the Coastal Commission: Amendment to the Local Coastal Program (LCP)

,

.

L

.

BOARD OF SUPERVISORS, COUNTY OF HUMBOLDT, STATE OF CALIFORNIA Certified copy of portion of proceedings, Meeting of October 17, 2017

RESOLUTION NO. 17-97

RESOLUTION OF THE BOARD OF SUPERVISORS OF THE COUNTY OF HUMBOLDT MAKING THE REQUIRED FINDINGS FOR CERTIFYING COMPLIANCE WITH THE CALIFORNIA ENVIRONMENTAL QUALITY ACT AND DIRECTING PLANNING STAFF TO SUBMIT TO THE CALIFORNIA COASTAL COMMISSION THE PROPOSED CALFIRE AMENDMENT TO THE LOCAL COASTAL PROGRAM FOR REVIEW AND CERTIFICATION

WHEREAS, on October 17, 2017, the Board of Supervisors approved a General Plan Amendment/Local Coastal Program Amendment to amend the Trinidad Area Plan for the purpose of extending domestic water service to the CalFire Trinidad Station; and

WHEREAS, the County Planning Division reviewed the submitted applications and evidence and has referred the application and evidence to involved reviewing agencies for site inspections, comments and recommendations; and

WHEREAS, the County Planning Division caused the preparation of Notice of Exemption pursuant to the requirements of the California Environmental Quality Act (CEQA); and

WHEREAS, the County Planning Division prepared, posted for public review, and filed with the Planning Commission reports with evidence, findings, and conclusions showing that evidence does exist in support of making the required findings for approving the General Plan Amendment (Case No: GPA-16-004); and

WHEREAS, the Planning Commission reviewed and considered said reports and other written evidence and testimony presented to the Commission; and

WHEREAS, on August 24, 2017, the Planning Commission adopted Resolution No. 17-50 recommending the Board of Supervisors approve the General Plan Amendment application for the CalFire Trinidad Station domestic water extension; and

WHEREAS, on October 17, 2017, the Humboldt County Board of Supervisors adopted the Notice of Exemption for the General Plan Amendment (Case No: GPA-16-004); and

WHEREAS, on October 17, 2017, the Humboldt County Board of Supervisors approved the proposed amendment subject to California Coastal Commission review and approval, and approved a resolution of submittal to the California Coastal Commission.

BOARD OF SUPERVISORS, COUNTY OF HUMBOLDT, STATE OF CALIFORNIA Certified copy of portion of proceedings, Meeting of October 17, 2017

RESOLUTION NO. 17-97

NOW, THEREFORE, be it resolved, determined, and ordered by the Humboldt County Board of Supervisors that the following findings regarding the Samoa Pacific Group amendment be hereby made:

- 1. The Plan amendment is in the public interest because the site has been developed with the CalFire Trinidad Fire Station for many years. Cal Fire staffs the fire station year-round and responds to the City of Trinidad for all medical, traffic accident, structural and wildland fire dispatches at the same time the Trinidad Volunteer Fire Department is dispatched. Because the fire station is very close to the City of Trinidad, Cal Fire's engine is usually on-scene faster than the Volunteer response. The change to City of Trinidad domestic water supply will allow for this continued use.
- 2. The Plan amendment is necessary because base information and physical conditions have changed; i.e.

Cal Fire staffs the fire station year-round and responds to the City of Trinidad for all medical, traffic accident, structural and wildland fire dispatches at the same time the Trinidad Volunteer Fire Department is dispatched. Because the fire station is very close to the City of Trinidad, Cal Fire's engine is usually on-scene faster than the Volunteer response. The fire station currently uses nearby surface water from Martin Creek to supply water for drinking, equipment cleaning, irrigation, and fire suppression. Cal Fire has documented evidence that this water supply is unreliable and potentially unsafe. Therefore, the fire station is looking for an alternative potable water supply.

NOW, THEREFORE BE IT RESOLVED, that this Board of Supervisors hereby finds that the proposed Local Coastal Plan Amendment have been prepared in accordance with the California Public Resources Code, Division 20, California Coastal Act of 1976, as amended, and is consistent with the provisions of said Act.

BE IT FURTHER RESOLVED that this Board of Supervisors hereby intends to carry out the Local Coastal Program in a manner fully consistent with the California Coastal Act.

BE IT FURTHER RESOLVED that this Board of Supervisors hereby provides notice to the California Coastal Commission and its staff that the proposed Local Coastal Plan Amendment are adopted as amendments that will take effect 30 days after Coastal Commission approval.

BE IT FURTHER RESOLVED that this Board of Supervisors hereby directs Planning staff to submit the approved Coastal Program Amendment to the California Coastal Commission for their review and certification.

BOARD OF SUPERVISORS, COUNTY OF HUMBOLDT, STATE OF CALIFORNIA

Certified copy of portion of proceedings, Meeting of October 17, 2017

RESOLUTION NO. 17-97

Dated: October 17, 2017

Virginia Bass, Chair Humboldt County Board of Supervisors

Adopted on motion by Supervisor Sundberg, seconded by Supervisor Fennell, and the following vote:

AYES:	Supervisors	Bohn, Fennell, Bass, Wilson, Sundberg
NAYS:	Supervisors	
ABSENT:	Supervisors	
ABSTAIN:	Supervisors	
STATE OF C	ALIFORNIA)
County of Humboldt)

I, KATHY HAYES, Clerk of the Board of Supervisors, County of Humboldt, State of California, do hereby certify the foregoing to be an original made in the above-entitled matter by said Board of Supervisors at a meeting held in Eureka, California.

IN WITNESS WHEREOF, I have hereunto set my hand and affixed the Seal of said Board of Supervisors.

By Ryan Sharp Deputy Clerk of the Board of Supervisors of the County of Humboldt, State of California

Attachment E

Notice of Exemption

,

.

j

.

.

,

Notice of Exemption

.

.

Appen	dix E
-------	-------

-

••

To: Office of Planning and Research P.O. Box 3044, Room 113 Sacramento, CA 95812-3044 County Clerk	From: (Public Agency): County of Humboldt Planning and Building Department 3015 H St., Eureka, CA 95501
County of: <u>Humboldt</u>	(Address) an Amendment GPS-16-004
Project Applicant: CalFire	
Project Location - Specific:	imately 1.05 miles north from the intersection of Main Street and as 923 Patricks Point Road.
Project Location - City: Eureka area	Project Location - County: Humboldt
Description of Nature, Purpose and Benefic To allow for a water line extension from the Fire Station	iaries of Project: City of Trinidad domestic water system to serve CalFire's Trinidad
Name of Public Agency Approving Project:	Humboldt County Planning and Building Department
Exempt Status: (check one):	
 Ministerial (Sec. 21080(b)(1); 1526 Declared Emergency (Sec. 21080(l)) 	• •
 Declared Emergency (Sec. 21080() Emergency Project (Sec. 21080(b)) 	
Categorical Exemption. State type	and section number:
	number: CEQA Pub. Res. Code § 30109; Guidelines§15265; 🔒
	option by a local agency of lòcal coastal plan amendments. han one mile in length within a public street or highway for
Lead Agency Contact Person: <u>Michael Wheeler</u>	Area Code/Telephone/Extension:
If filed by applicant: 1. Attach certified document of exemption 2. Has a Notice of Exemption been filed	on finding. I by the public agency approving the project?.
Signature:	Date: Title:
□ Signed by Lead Agency □ Sig	ned by Applicant
Authority cited: Sections 21083 and 21110, Public Re Reference: Sections 21108, 21152, and 21152.1, Put	sources Code. Date Received for filing at OPR: