Initial Study/Mitigated Negative Declaration and Environmental Checklist for Cannabis Cultivation and to Establish Ancillary Processing Facilities

PLN-12265-CUP

Blocksburg Family Farms, LLC. Blocksburg, Humboldt County, California

March 10, 2022

Lead Agency: Humboldt County

Prepared by: Natural Resources Management, Inc. 1434 Third Street Eureka, CA 95501 (707) 442-1735



TABLE OF CONTENTS

2. Project Description
2.2 Proposed Project Footprint, Overview. 11 2.3 Project Timeline. 13 2.4 Existing Site Features 14 2.5 Infrastructure and Cultivation. 14 2.6 Roads and Access 17 2.7 Power. 17 2.8 Construction. 22 2.9 Project Operations 24 2.10 Employees 26 2.11 Water 26 2.12 Water Quality. 32 2.13 Hazardous Materials - Fertilizers, Pesticides, Rodenticides and Petroleum Products 33 2.14 Solid Waste. 35 2.15 Wastewater 36 3.6 Io Security. 36 3.6 Environmental Setting and Surrounding Land Uses. 40 4.1 AESTHETICS 42 4.2 AGRICULTURE AND FOREST RESOURCES. 46 4.3 AIR QUALITY. 51 4.4 BIOLOGICAL RESOURCES. 46 4.4.2 Discussion of Significance - Sensitive Wildlife 75 4.4.3 Discussion of Significance - Wetland and Riparian 115 4.4.4 Discussion of Significance - Wetland and Riparian 115 4.4.5 Biological Resources - Checklist Summary. 128 4.6 ENERGY
2.3 Project Timeline.132.4 Existing Site Features142.5 Infrastructure and Cultivation142.6 Roads and Access177.7 Power172.8 Construction222.9 Project Operations242.10 Employees262.11 Water262.12 Water Quality322.13 Hazardous Materials - Fertilizers, Pesticides, Rodenticides and Petroleum Products332.14 Solid Waste352.15 Wastewater363. Environmental Setting and Surrounding Land Uses384. Environmental Checklist and Explanatory Notes404.1 AESTHETICS424.2 AGRICULTURE AND FOREST RESOURCES464.3 AIR QUALITY514.4 Discussion of Significance - Sensitive Wildlife754.4.3 Discussion of Significance - Wetland and Riparian1154.4 Biological Resources - Checklist Summary1284.4 6 Biological Resources - Checklist Summary1284.4 6 Biological Resources - Mitigation Summary1284.5 CULTURAL RESOURCES1304.5 CULTURAL RESOURCES1324 6 ENERGY1364.7 GEOLOGY AND SOILS1404.8 GREENHOUSE GAS EMISSIONS1484.9 HAZARDS AND HAZARDOUS MATERIALS1614.11 LAND USE AND PLANNING180
2.4 Existing Site Features142.5 Infrastructure and Cultivation142.6 Roads and Access172.7 Power172.8 Construction222.9 Project Operations242.10 Employees262.11 Water262.12 Water Quality322.13 Hazardous Materials - Fertilizers, Pesticides, Rodenticides and Petroleum Products332.14 Solid Waste352.15 Wastewater362.16 Security363. Environmental Setting and Surrounding Land Uses384. Environmental Checklist and Explanatory Notes404.1 AESTHETICS424.2 AGRICULTURE AND FOREST RESOURCES464.3 AIR QUALITY514.4 BIOLOGICAL RESOURCES604.1.1 Analysis of Potential Impacts624.4 Discussion of Significance - Sensitive Wildlife754.4.5 Biological Resources - Checklist Summary1284.4.6 Biological Resources - Mitigation Summary1284.4.6 Biological Resources - Checklist Summary1284.6 ENERGY1364.7 GEOLORY AND SOILS1404.8 GREENHOUSE GAS EMISSIONS1404.8 GREENHOUSE GAS EMISSIONS1484.9 HAZARDS AND HAZARDOUS MATERIALS1614.11 LAND USE AND PLANNING180
2.5 Infrastructure and Cultivation142.6 Roads and Access172.7 Power172.8 Construction222.9 Project Operations242.10 Employees262.11 Water262.12 Water Quality322.13 Hazardous Materials - Fertilizers, Pesticides, Rodenticides and Petroleum Products332.14 Solid Waste352.15 Wastewater362.16 Security363. Environmental Setting and Surrounding Land Uses384. Environmental Checklist and Explanatory Notes404.1 AESTHETICS424.2 AGRICULTURE AND FOREST RESOURCES464.3 AIR QUALITY514.4 BIOLOGICAL RESOURCES604.4.1 Analysis of Potential Impacts624.4.2 Discussion of Significance - Sensitive Wildlife754.4.3 Discussion of Significance - Sensitive Wildlife754.4.5 Biological Resources - Checklist Summary1284.4.6 Biological Resources - Mitigation Summary1284.5 CULTURAL RESOURCES1304.5 CULTURAL RESOURCES1324.6 ENERGY1364.7 GEOLOGY AND SOILS1404.8 GREENHOUSE GAS EMISSIONS1484.9 HAZARDS AND HAZARDOUS MATERIALS1614.11 LAND USE AND PLANNING180
2.6 Roads and Access172.7 Power172.8 Construction222.9 Project Operations242.10 Employees262.11 Water262.12 Water Quality322.13 Hazardous Materials - Fertilizers, Pesticides, Rodenticides and Petroleum Products332.14 Solid Waste352.15 Wastewater362.16 Security363. Environmental Setting and Surrounding Land Uses384. Environmental Checklist and Explanatory Notes404.1 AESTHETICS424.2 AGRICULTURE AND FOREST RESOURCES464.3 AIR QUALITY514.4 BIOLOGICAL RESOURCES604.4.1 Analysis of Potential Impacts624.4.2 Discussion of Significance - Sensitive Wildlife754.4.3 Discussion of Significance - Wetland and Riparian1154.4.5 Biological Resources - Checklist Summary1284.4.6 Biological Resources - Mitigation Summary1304.5 CULTURAL RESOURCES1324.6 ENERGY1364.7 GEOLOGY AND SOILS1404.8 GREENHOUSE GAS EMISSIONS1484.9 HAZARDS AND HAZARDOUS MATERIALS1614.10 HYDROLOGY AND WATER QUALITY1674.11 LAND USE AND PLANNING180
2.7 Power172.8 Construction222.9 Project Operations242.10 Employees262.11 Water262.12 Water Quality322.13 Hazardous Materials - Fertilizers, Pesticides, Rodenticides and Petroleum Products332.14 Solid Waste352.15 Wastewater362.16 Security363. Environmental Setting and Surrounding Land Uses384. Environmental Checklist and Explanatory Notes404.1 AESTHETICS424.2 AGRICULTURE AND FOREST RESOURCES424.3 AIR QUALITY514.4 BIOLOGICAL RESOURCES604.1.4 Discussion of Significance - Sensitive Wildlife754.4.3 Discussion of Significance - Sensitive Botanical Species1044.4.4 Discussion of Significance - Wetland and Riparian1154.4.5 Biological Resources - Checklist Summary1284.4.6 Biological Resources - Mitigation Summary1304.5 CULTURAL RESOURCES1324.6 ENERGY1364.7 GEOLOGY AND SOILS1464.8 GREENHOUSE GAS EMISSIONS1484.9 HAZARDS AND HAZARDOUS MATERIALS1614.10 HYDROLOGY AND WATER QUALITY1674.11 LAND USE AND PLANNING180
2.8 Construction222.9 Project Operations242.10 Employees262.11 Water262.12 Water Quality322.13 Hazardous Materials - Fertilizers, Pesticides, Rodenticides and Petroleum Products332.14 Solid Waste352.15 Wastewater362.16 Security363. Environmental Setting and Surrounding Land Uses384. Environmental Checklist and Explanatory Notes404.1 AESTHETICS424.2 AGRICULTURE AND FOREST RESOURCES464.3 AIR QUALITY514.4 BIOLOGICAL RESOURCES604.1.1 Analysis of Potential Impacts624.4.2 Discussion of Significance - Sensitive Wildlife754.4.3 Discussion of Significance - Wetland and Riparian1154.4.5 Biological Resources - Checklist Summary1284.4.6 Biological Resources - Mitigation Summary1284.4.6 Biological Resources - Mitigation Summary1304.5 CULTURAL RESOURCES1324.6 ENERGY1364.7 GEOLOGY AND SOILS1404.8 GREENHOUSE GAS EMISSIONS1484.9 HAZARDS AND HAZARDOUS MATERIALS1614.10 HYDROLOGY AND WATER QUALITY1674.11 LAND USE AND PLANNING180
2.9 Project Operations242.10 Employees262.11 Water262.12 Water Quality322.13 Hazardous Materials - Fertilizers, Pesticides, Rodenticides and Petroleum Products332.14 Solid Waste352.15 Wastewater362.16 Security363. Environmental Setting and Surrounding Land Uses384. Environmental Checklist and Explanatory Notes404.1 AESTHETICS424.2 AGRICULTURE AND FOREST RESOURCES464.3 AIR QUALITY514.4 BIOLOGICAL RESOURCES604.4.1 Analysis of Potential Impacts624.4.2 Discussion of Significance - Sensitive Wildlife754.4.3 Discussion of Significance - Wetland and Riparian1154.4.5 Biological Resources - Checklist Summary1284.4.6 Biological Resources - Mitigation Summary1304.5 CULTURAL RESOURCES1324.6 ENERGY1364.7 GEOLOGY AND SOILS1404.8 GREENHOUSE GAS EMISSIONS1484.9 HAZARDS AND HAZARDOUS MATERIALS1614.10 HYDROLOGY AND WATER QUALITY1674.11 LAND USE AND PLANNING180
2.10 Employees262.11 Water262.12 Water Quality.322.13 Hazardous Materials - Fertilizers, Pesticides, Rodenticides and Petroleum Products332.13 Hazardous Materials - Fertilizers, Pesticides, Rodenticides and Petroleum Products332.14 Solid Waste352.15 Wastewater362.16 Security363. Environmental Setting and Surrounding Land Uses384. Environmental Checklist and Explanatory Notes404.1 AESTHETICS424.2 AGRICULTURE AND FOREST RESOURCES.464.3 AIR QUALITY514.4 BIOLOGICAL RESOURCES604.4.1 Analysis of Potential Impacts624.4.2 Discussion of Significance - Sensitive Wildlife754.4.3 Discussion of Significance - Wetland and Riparian1154.4.4 Discussion of Significance - Wetland and Riparian1154.4.5 Biological Resources - Checklist Summary1284.4.6 Biological Resources - Mitigation Summary1304.5 CULTURAL RESOURCES1324.6 ENERGY1364.7 GEOLOGY AND SOILS1404.8 GREENHOUSE GAS EMISSIONS1444.9 HAZARDS AND HAZARDOUS MATERIALS1614.10 HYDROLOGY AND WATER QUALITY1674.11 LAND USE AND PLANNING180
2.11 Water262.12 Water Quality.322.13 Hazardous Materials - Fertilizers, Pesticides, Rodenticides and Petroleum Products.332.14 Solid Waste.352.15 Wastewater362.16 Security.363. Environmental Setting and Surrounding Land Uses.384. Environmental Checklist and Explanatory Notes404.1 AESTHETICS424.2 AGRICULTURE AND FOREST RESOURCES.464.3 AIR QUALITY.514.4 BIOLOGICAL RESOURCES604.4.1 Analysis of Potential Impacts624.4.2 Discussion of Significance - Sensitive Wildlife754.4.3 Discussion of Significance - Wetland and Riparian1154.4.4 Discussion of Significance - Wetland and Riparian1154.4.5 Biological Resources - Checklist Summary.1284.6 Biological Resources - Mitigation Summary.1304.5 CULTURAL RESOURCES1324.6 ENERGY1364.7 GEOLOGY AND SOILS1404.8 GREENHOUSE GAS EMISSIONS1484.9 HAZARDS AND HAZARDOUS MATERIALS1614.10 HYDROLOGY AND WATER QUALITY1674.11 LAND USE AND PLANNING.180
2.12 Water Quality
2.13 Hazardous Materials - Fertilizers, Pesticides, Rodenticides and Petroleum Products. 33 3.14 Solid Waste 35 2.15 Wastewater 36 2.16 Security 36 3. Environmental Setting and Surrounding Land Uses 38 4. Environmental Checklist and Explanatory Notes 40 4.1 AESTHETICS 42 4.2 AGRICULTURE AND FOREST RESOURCES. 46 4.3 AIR QUALITY. 51 4.4 BIOLOGICAL RESOURCES 60 4.4.1 Analysis of Potential Impacts. 62 4.2 Discussion of Significance - Sensitive Wildlife 75 4.4 Discussion of Significance - Wetland and Riparian 115 4.4.5 Biological Resources - Checklist Summary 128 4.4.6 Biological Resources - Mitigation Summary. 130 4.5 CULTURAL RESOURCES 132 4.6 ENERGY 136 4.7 GEOLOGY AND SOILS 140 4.8 GREENHOUSE GAS EMISSIONS 148 4.9 HAZARDS AND HAZARDOUS MATERIALS 161 4.10 HYDROLOGY AND WATER QUALITY 167 4.11 LAND USE AND PLANNING 180
2.14 Solid Waste352.15 Wastewater362.16 Security363. Environmental Setting and Surrounding Land Uses384. Environmental Checklist and Explanatory Notes404.1 AESTHETICS424.2 AGRICULTURE AND FOREST RESOURCES464.3 AIR QUALITY514.4 BIOLOGICAL RESOURCES604.4.1 Analysis of Potential Impacts624.4.2 Discussion of Significance - Sensitive Wildlife754.4.3 Discussion of Significance - Sensitive Botanical Species1044.4.4 Discussion of Significance - Wetland and Riparian1154.4.5 Biological Resources - Mitigation Summary1284.4.6 Biological Resources - Mitigation Summary1304.5 CULTURAL RESOURCES1324.6 ENERGY1364.7 GEOLOGY AND SOILS1404.8 GREENHOUSE GAS EMISSIONS1484.9 HAZARDS AND HAZARDOUS MATERIALS1614.10 HYDROLOGY AND WATER QUALITY1674.11 LAND USE AND PLANNING180
2.15 Wastewater362.16 Security363. Environmental Setting and Surrounding Land Uses384. Environmental Checklist and Explanatory Notes404.1 AESTHETICS424.2 AGRICULTURE AND FOREST RESOURCES464.3 AIR QUALITY514.4 BIOLOGICAL RESOURCES604.4.1 Analysis of Potential Impacts624.4.2 Discussion of Significance - Sensitive Wildlife754.4.3 Discussion of Significance - Sensitive Botanical Species1044.4.4 Discussion of Significance - Wetland and Riparian1154.4.5 Biological Resources - Checklist Summary1284.4.6 Biological Resources - Mitigation Summary1304.5 CULTURAL RESOURCES1324.6 ENERGY1364.7 GEOLOGY AND SOILS1404.8 GREENHOUSE GAS EMISSIONS1484.9 HAZARDS AND HAZARDOUS MATERIALS1614.10 HYDROLOGY AND WATER QUALITY1674.11 LAND USE AND PLANNING180
2.16 Security363. Environmental Setting and Surrounding Land Uses384. Environmental Checklist and Explanatory Notes404.1 AESTHETICS424.2 AGRICULTURE AND FOREST RESOURCES.464.3 AIR QUALITY514.4 BIOLOGICAL RESOURCES604.4.1 Analysis of Potential Impacts624.4.2 Discussion of Significance - Sensitive Wildlife754.4.3 Discussion of Significance - Sensitive Botanical Species1044.4.4 Discussion of Significance - Wetland and Riparian1154.4.5 Biological Resources - Checklist Summary1284.4.6 Biological Resources - Mitigation Summary1304.5 CULTURAL RESOURCES1324.6 ENERGY1364.7 GEOLOGY AND SOILS1404.8 GREENHOUSE GAS EMISSIONS1484.9 HAZARDS AND HAZARDOUS MATERIALS1614.10 HYDROLOGY AND WATER QUALITY1674.11 LAND USE AND PLANNING180
3. Environmental Setting and Surrounding Land Uses 38 4. Environmental Checklist and Explanatory Notes 40 4.1 AESTHETICS 42 4.2 AGRICULTURE AND FOREST RESOURCES. 46 4.3 AIR QUALITY 51 4.4 BIOLOGICAL RESOURCES 60 4.4.1 Analysis of Potential Impacts 62 4.4.2 Discussion of Significance - Sensitive Wildlife 75 4.4.3 Discussion of Significance - Sensitive Botanical Species 104 4.4.4 Discussion of Significance – Wetland and Riparian 115 4.4.5 Biological Resources - Checklist Summary 128 4.4.6 Biological Resources – Mitigation Summary 130 4.5 CULTURAL RESOURCES 132 4.6 ENERGY 136 4.7 GEOLOGY AND SOILS 140 4.8 GREENHOUSE GAS EMISSIONS 148 4.9 HAZARDS AND HAZARDOUS MATERIALS 161 4.10 HYDROLOGY AND WATER QUALITY 167 4.11 LAND USE AND PLANNING 180
4. Environmental Checklist and Explanatory Notes 40 4.1 AESTHETICS 42 4.2 AGRICULTURE AND FOREST RESOURCES 46 4.3 AIR QUALITY 51 4.4 BIOLOGICAL RESOURCES 60 4.4.1 Analysis of Potential Impacts 62 4.4.2 Discussion of Significance - Sensitive Wildlife 75 4.4.3 Discussion of Significance - Sensitive Botanical Species 104 4.4.4 Discussion of Significance – Wetland and Riparian 115 4.4.5 Biological Resources - Checklist Summary 128 4.4.6 Biological Resources - Mitigation Summary 130 4.5 CULTURAL RESOURCES 132 4.6 ENERGY 136 4.7 GEOLOGY AND SOILS 140 4.8 GREENHOUSE GAS EMISSIONS 148 4.9 HAZARDS AND HAZARDOUS MATERIALS 161 4.10 HYDROLOGY AND WATER QUALITY 167 4.11 LAND USE AND PLANNING 180
4.1 AESTHETICS424.2 AGRICULTURE AND FOREST RESOURCES464.3 AIR QUALITY514.4 BIOLOGICAL RESOURCES604.4.1 Analysis of Potential Impacts624.4.2 Discussion of Significance - Sensitive Wildlife754.4.3 Discussion of Significance - Sensitive Botanical Species1044.4.4 Discussion of Significance - Wetland and Riparian1154.4.5 Biological Resources - Checklist Summary1284.4.6 Biological Resources - Mitigation Summary1304.5 CULTURAL RESOURCES1324.6 ENERGY1364.7 GEOLOGY AND SOILS1404.8 GREENHOUSE GAS EMISSIONS1484.9 HAZARDS AND HAZARDOUS MATERIALS1614.10 HYDROLOGY AND WATER QUALITY1674.11 LAND USE AND PLANNING180
4.3 AIR QUALITY514.4 BIOLOGICAL RESOURCES604.4.1 Analysis of Potential Impacts624.4.2 Discussion of Significance - Sensitive Wildlife.754.4.3 Discussion of Significance: Effect on Sensitive Botanical Species.1044.4.4 Discussion of Significance - Wetland and Riparian.1154.4.5 Biological Resources - Checklist Summary.1284.4.6 Biological Resources - Mitigation Summary.1304.5 CULTURAL RESOURCES.1324.6 ENERGY.1364.7 GEOLOGY AND SOILS.1404.8 GREENHOUSE GAS EMISSIONS.1484.9 HAZARDS AND HAZARDOUS MATERIALS.1614.10 HYDROLOGY AND WATER QUALITY.1674.11 LAND USE AND PLANNING.180
4.3 AIR QUALITY514.4 BIOLOGICAL RESOURCES604.4.1 Analysis of Potential Impacts624.4.2 Discussion of Significance - Sensitive Wildlife.754.4.3 Discussion of Significance: Effect on Sensitive Botanical Species.1044.4.4 Discussion of Significance - Wetland and Riparian.1154.4.5 Biological Resources - Checklist Summary.1284.4.6 Biological Resources - Mitigation Summary.1304.5 CULTURAL RESOURCES.1324.6 ENERGY.1364.7 GEOLOGY AND SOILS.1404.8 GREENHOUSE GAS EMISSIONS.1484.9 HAZARDS AND HAZARDOUS MATERIALS.1614.10 HYDROLOGY AND WATER QUALITY.1674.11 LAND USE AND PLANNING.180
4.4 BIOLOGICAL RESOURCES
4.4.2 Discussion of Significance - Sensitive Wildlife.754.4.3 Discussion of Significance: Effect on Sensitive Botanical Species.1044.4.4 Discussion of Significance - Wetland and Riparian.1154.4.5 Biological Resources - Checklist Summary.1284.4.6 Biological Resources - Mitigation Summary.1304.5 CULTURAL RESOURCES.1324.6 ENERGY.1364.7 GEOLOGY AND SOILS.1404.8 GREENHOUSE GAS EMISSIONS.1484.9 HAZARDS AND HAZARDOUS MATERIALS.1614.10 HYDROLOGY AND WATER QUALITY.1674.11 LAND USE AND PLANNING.180
4.4.3 Discussion of Significance: Effect on Sensitive Botanical Species1044.4.4 Discussion of Significance – Wetland and Riparian1154.4.5 Biological Resources - Checklist Summary1284.4.6 Biological Resources - Mitigation Summary1304.5 CULTURAL RESOURCES1324.6 ENERGY1364.7 GEOLOGY AND SOILS1404.8 GREENHOUSE GAS EMISSIONS1484.9 HAZARDS AND HAZARDOUS MATERIALS1614.10 HYDROLOGY AND WATER QUALITY1674.11 LAND USE AND PLANNING180
4.4.4 Discussion of Significance – Wetland and Riparian1154.4.5 Biological Resources - Checklist Summary1284.4.6 Biological Resources – Mitigation Summary1304.5 CULTURAL RESOURCES1324.6 ENERGY1364.7 GEOLOGY AND SOILS1404.8 GREENHOUSE GAS EMISSIONS1484.9 HAZARDS AND HAZARDOUS MATERIALS1614.10 HYDROLOGY AND WATER QUALITY1674.11 LAND USE AND PLANNING180
4.4.4 Discussion of Significance – Wetland and Riparian1154.4.5 Biological Resources - Checklist Summary1284.4.6 Biological Resources – Mitigation Summary1304.5 CULTURAL RESOURCES1324.6 ENERGY1364.7 GEOLOGY AND SOILS1404.8 GREENHOUSE GAS EMISSIONS1484.9 HAZARDS AND HAZARDOUS MATERIALS1614.10 HYDROLOGY AND WATER QUALITY1674.11 LAND USE AND PLANNING180
4.4.5 Biological Resources - Checklist Summary1284.4.6 Biological Resources - Mitigation Summary1304.5 CULTURAL RESOURCES1324.6 ENERGY1364.7 GEOLOGY AND SOILS1404.8 GREENHOUSE GAS EMISSIONS1484.9 HAZARDS AND HAZARDOUS MATERIALS1614.10 HYDROLOGY AND WATER QUALITY1674.11 LAND USE AND PLANNING180
4.4.6 Biological Resources – Mitigation Summary.1304.5 CULTURAL RESOURCES1324.6 ENERGY1364.7 GEOLOGY AND SOILS1404.8 GREENHOUSE GAS EMISSIONS1484.9 HAZARDS AND HAZARDOUS MATERIALS1614.10 HYDROLOGY AND WATER QUALITY1674.11 LAND USE AND PLANNING180
4.5 CULTURAL RESOURCES1324.6 ENERGY1364.7 GEOLOGY AND SOILS1404.8 GREENHOUSE GAS EMISSIONS1484.9 HAZARDS AND HAZARDOUS MATERIALS1614.10 HYDROLOGY AND WATER QUALITY1674.11 LAND USE AND PLANNING180
4.6 ENERGY1364.7 GEOLOGY AND SOILS1404.8 GREENHOUSE GAS EMISSIONS1484.9 HAZARDS AND HAZARDOUS MATERIALS1614.10 HYDROLOGY AND WATER QUALITY1674.11 LAND USE AND PLANNING180
4.7 GEOLOGY AND SOILS1404.8 GREENHOUSE GAS EMISSIONS1484.9 HAZARDS AND HAZARDOUS MATERIALS1614.10 HYDROLOGY AND WATER QUALITY1674.11 LAND USE AND PLANNING180
4.8 GREENHOUSE GAS EMISSIONS
4.9 HAZARDS AND HAZARDOUS MATERIALS1614.10 HYDROLOGY AND WATER QUALITY1674.11 LAND USE AND PLANNING180
4.10 HYDROLOGY AND WATER QUALITY1674.11 LAND USE AND PLANNING180
4.11 LAND USE AND PLANNING
102
4.12 MINERAL RESOURCES
4.13 NOISE
4.14 POPULATION AND HOUSING
4.15 PUBLIC SERVICES
4.16 RECREATION
4.17 TRANSPORTATION
4.18 TRIBAL CULTURAL RESOURCES
4.19 UTILITIES AND SERVICE SYSTEMS

4.20 WILDFIRE	219
4.21 MANDATORY FINDINGS OF SIGNIFICANCE	225
5. Mitigation Monitoring and Reporting Program	231
6. List of Document Preparers	
7. REFERENCES	
FIGURES	_
Figure 1. Vicinity Map; project APN 217-471-001	
Figure 2. Site Plan for Blocksburg Family Farms, LLC.; Green Road Consulting, May 2020	
Figure 3. Project Overview; NRM, June, 2020	
Figure 4. Subdivision/Reconfiguration Results of 'Glass Ranch,' Case No. DS 18-031 Figure 5a,5b. 1000-feet radius around construction areas in which noise levels may reach 60 dBA	
Figure 5a,5b. 1000-feet radius around construction areas in which hoise levels may reach 60 dBA Figure 6. Typical sound levels; retrieved 4/19 from OSHA.gov	
Figure 7. Location of proposed Multi-Use Building and distance to tree line	
Figure 8. Anticipated Project Noise- Temporary, Phase I layout.	
Figure 9. Distances between major noise sources, parcel boundaries, and nearest neighbor	
Figure 10. NSO Activity Centers in Vicinity of Survey Area	
Figure 11. Special Status Plant and Sensitive Natural Community Observations	
Figure 12. Special Status Plant and Sensitive Natural Community Protection, MM- Bio 6	
Figure 13. Pre-existing (pre 2016) cultivation area and 2019 relocation	
Figure 14a-d Wetland delineation maps; NRM 2019, 2021	
Figure 15. Wetland features and setbacks (Buffers) (APN 217-471-001)	
Figure 16. Watercourses and setbacks (protection buffers) on project parcel (APN 217-471-001)	126
Figure 17. Geology of Project Site; McLaughlin, 2000	142
Figure 18. All water resources and setbacks (buffers) on project parcel (APN 217-471-001)	
Figure 19. Projects described in Draft LSAA no. 1600-2020-0271-R1	
Figure 20. SMARA parcel located on Alderpoint Road in project vicinity	
Figure 21. Typical sound levels; retrieved 4/19 from OSHA.gov	
Figure 22. Anticipated Project Noise: Temporary Power, Phase I layout.	
Figure 23. Distances between noise sources, parcel boundaries, and nearest neighbor	
Figure 24. USDA FS wildfire hazard potential	
Figure 25. CalFire Fire Probability Map	223
TABLES	
Table 1. Blocksburg Family Farms LLC., Estimated Project Footprint	12
Table 2. Proposed Cultivation Schedule(s)*	25
Table 3. Estimated Gallons of Water Required for Project Construction Dust Prevention by Area	28
Table 4. Phase I: Expected Use (Blue) and Max/Min Range of Irrigation Water Use	
Table 5. Phase II/III/IV: Expected Use (Blue) and Max/Min Range of Irrigation Water Use	
Table 6. Sound levels for heavy equipment	
Table 7. Estimated mechanized trimmer noise (dBA) with distance attenuation	
Table 8. Snap Fan noise levels at select distances	
Table 9. Estimated generator noise (dBA) with distance and barrier attenuation	
Table 10. Estimated noise (dBA) of two (2) generators in parallel configuration	
Table 11. Adding Identical Noise Sources: Engineeringtoolbox.com Table 12. Adding Different Name Engineeringtoolbox.com	
Table 12. Adding Different Noise Sources: Engineeringtoolbox.com Table 12. Special status wildlife special suitable behist in project and actuation in project and actuation.	
Table 13. Special status wildlife species, suitable habitat in project area, and potential impacts	
Table 14. NSO Activity Centers in the vicinity of project site on APN 217-215-001 Table 15. Estimated Honda EU 7000 is generator noise (dBA) with distance and barrier attenuation	
Table 15. Estimated Honda E070001S generator holse (dBA) with distance and barrier attenuation Table 16. Summary of Botanical Survey Results for Special Status Plan Species	
Table 10. Summary of Botanical Survey Results for Special Status Fian Species	
rable 17. Special Status France Observation Data	108

Table 1	8. Geologic Log for project well - Reproduced from Well Completion Report	. 144
Table 1	9. Project Construction Estimated GHG) From Vehicle Use	.150
Table 2	0. Annual Metric Tons of CO ₂ from Propane - Propagation and Drying	.152
Table 2	1. Project Operations Estimated Annual GHG from Vehicle Use.	.154
Table 2	2. Generator CO ₂ Contribution – Propagation	. 155
Table 2	3. Generator CO ₂ Contribution - Drying	.156
Table 2	4. Projected CO ₂ Emissions for Project Operations (All Phases)	. 158
	5. BAAQMD Analysis of Significance:	
Table 2	6. Riparian Buffers from Attachment A, SWRCB WQ2019-0001-DWQ	. 169
Table 2	7. Sound levels for heavy equipment	. 189
Table 2	8. Estimated mechanized trimmer noise (dBA) with distance attenuation	. 191
	9. Snap-Fan noise levels (dBA)	
	0. Adding Identical Noise Sources: Engineeringtoolbox.com	
	1. Estimated fan noise with distance attenuation	
Table 3	2. Estimated generator noise (dBA) with distance attenuation	. 196
	3. Estimated generator noise (dBA) with distance and barrier attenuation	
	4. Estimated noise (dBA) of two (2) generators in parallel configuration	
	5. Adding Different Noise Sources: Engineeringtoolbox.com	
	6. Project Construction: Estimated Daily Trips and VMT	
Table 3	7. Project Operations: Estimated Annual Daily Trips and VMT	.210
APPEN	<u>IDICES</u>	
	Plot Plan; May 2020, Green Roads (Revised, NRM 2021)	
	Biological Resources:	
D.	Revised Biological Report, Sept 2021, NRM	
	Aquatic Resources Investigation Report, June 2019 & Sept 2019, NRM	
	Supplemental Wetland Determination Survey Report, May 2021, NRM	
	Supplemental Wetland Determination Survey Report – Pond Site, August 2021, NRM	
	Golden Eagles Survey Report, APN 217-471-001, February 2021, NRM	
	Cannabis Relocation Report [Existing Garden], Nov 2019, NRM	
	Aquatic Resources Investigation Report[Existing Garden], June 2019	
C	Snap Fan Detail	
	*	
	Multi-Use Building Plans (Draft)	
E.	Engineering-Geologist, David Lindberg Reports:	
	Prime Soil Classification, August 2016	
-	Hydrologic Isolation of Existing Well from Surface Waters, July 2021	
	Road Evaluation: Omsberg and Preston, 2019	
	Honda Generator Specifications	
Н.	Construction Plans:	
	Rainwater Catchment Tank Detail	
	Rainwater Catchment Pond Grading and Erosion Control Plans; Baird Engineering, 8/2021	
I.	Project Well: Well Report and Pump Test	
J.	Williamson Act Committee Agenda	
К.	Application and Draft Agreement: LSAA No. 1600-2020-0271-R1	
L.	Tealab Soil Analysis	
	Envirostor	
	Six Rivers Solar: Energy Compliance Workbook, Gasifier, Generator Worksheet	
	Sensitive Natural Community Mitigation and Monitoring Plan; NRM, Dec 2021	
0.	Sensitive reatural Community writigation and wiomitoring Flan, INKW, Dec 2021	

<u>1. Project Summary</u>
 Project Title: Blocksburg Family Farms, LLC.
 Assessor's Parcel Numbers APN: 217-471-001
 Humboldt County Commercial Medical Marijuana Land Use Ordinance (CMMLUO, No. 2559)
 Conditional Use Permit (CUP) Apps# 12265

Lead Agency: County of Humboldt Planning and Building Department, Cannabis Services Division 3015 H St, Eureka, CA 95501; phone 707-445-7541, fax 707-268-3792 Cannabis Services Division, 707-441-2622

Lead Agency Contact: Desmond Johnston, Senior Planner 707-441-2622; djohnston@co.humboldt.ca.us

Project Contact: Prairie Moore, Natural Resources Management Corporation, 707-442-1735, pmoore@nrmcorp.com Breeanna Kalson, Natural Resources Management Corporation, 707-442-1735, bkalson@nrmcorp.com

Project Sponsor: Blocksburg Family Farms, LLC

Project Contact: Dakota Ringo and Nancy Nunez nancynunez90@yahoo.com

Location: Humboldt County T 2S, R 5E, Sections 4 & 5, HB&M USGS Blocksburg Quadrangle

Legal Parcel See Notice of Merger(s) and Certificate of Subdivision Compliance Case No. DS 18-031 & Apps PLN-14366-DS

Cannabis Development on Parcel: APN 217-471-001 APN 217-471-001, GIS acres = 1230.9

Zoning: AE-B-5(160);TPZ

General Plan Designation: AG – Agricultural Grazing

Slope Stability Rating: APN 217-471-001: (3) High instability

Primary (not comprehensive) Permits and Approvals:

Initial Study, Blocksburg Family Farms, LLC. Humboldt County APN: 217-471-001 PLN-12265-CUP

- State Water Resources and Control Board (SWRCB)
 - Cannabis General Order (WQ-2019-0001-DWQ)
 - 401 Permit
 - Construction General Permit
- Humboldt County
 - o Conditional Use Permit CMMLUO no. 2559
 - Building & Septic Permits
 - Grading permits for proposed water tank and pond as required
- California Department of Fish and Wildlife (CDFW)
 - LSAA 1600 (Draft- CDFW holding issuance of Final for CEQA)
- California Department Cannabis Control (DCC)
 - Cultivation and Licensing (Code Regs. tit.3, § 8000 et seq.).

CEQA Requirement:

This project is subject to the requirements of the California Environmental Quality Act (CEQA). The Lead Agency is the Humboldt County. The purpose of this Initial Study is to provide a basis for deciding whether to prepare an EIR or a Negative Declaration. This Initial Study is intended to satisfy the requirements of the California Environmental Quality Act, CEQA, (Public Resources Code, Div. 13, Sec 21000-21177), the State CEQA Guidelines (California Code of Regulations, Title 14, Sec 15000-15387).

CEQA encourages lead agencies and applicants to modify their projects to avoid significant adverse impacts (CEQA Section 20180(c) (2) and State CEQA Guidelines Section 15070(b) (2)).

Section 15063(d) of the State CEQA Guidelines states that an Initial Study shall contain the following information in brief form:

- 1) A description of the project including the location of the project;
- 2) An identification of the environmental setting;
- 3) An identification of environmental effects by use of a checklist, matrix, or other method, provided that entries on a checklist or other form are briefly explained to indicate that there is some evidence to support the entries;
- 4) A discussion of the ways to mitigate the significant effects identified, if any;
- 5) An examination of whether the project would be consistent with existing zoning, plans, and other applicable land use controls
- 6) The name of the person or persons who prepared or participated in the Initial Study.

2. Project Description

2.1 Figures

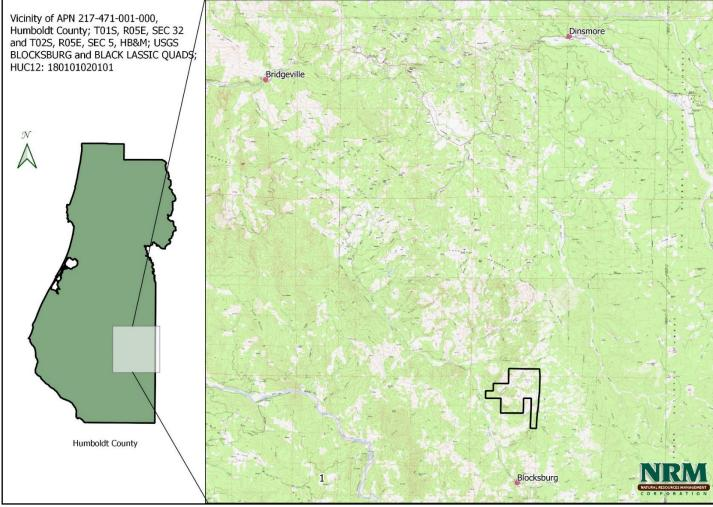


Figure 1. Vicinity Map; project APN 217-471-001

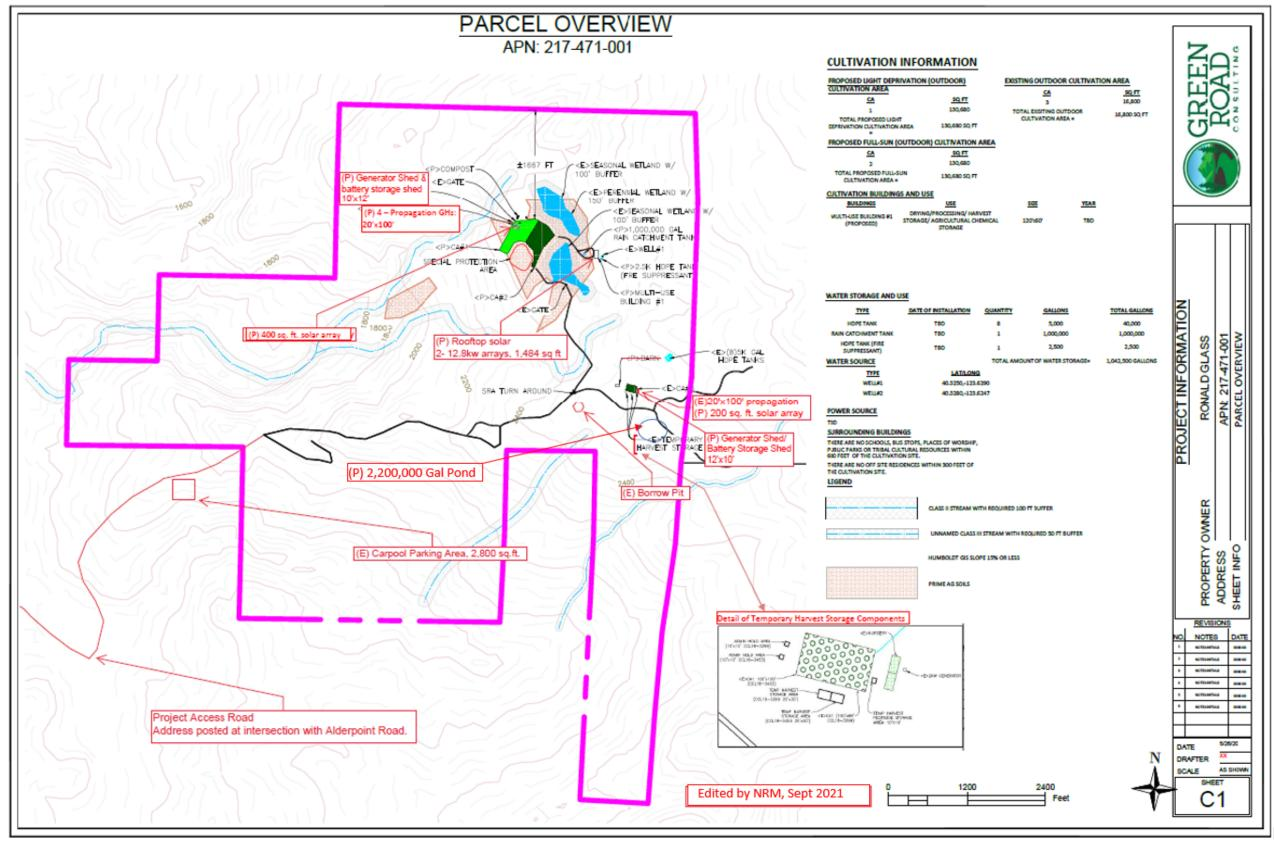


Figure 2. Site Plan for Blocksburg Family Farms, LLC.; Green Road Consulting, May 2020; Appendix A. Edited by NRM, March 2021

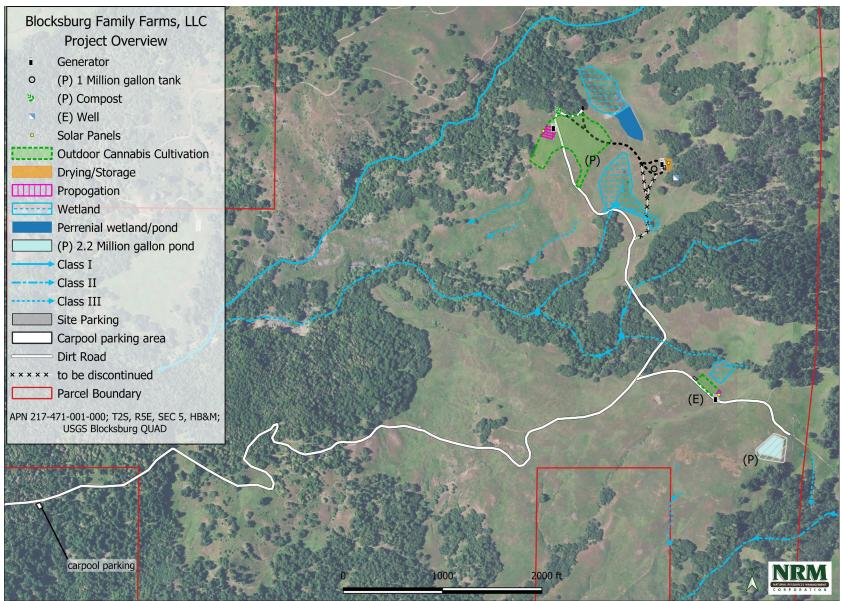


Figure 3. Project Overview; NRM, 2021

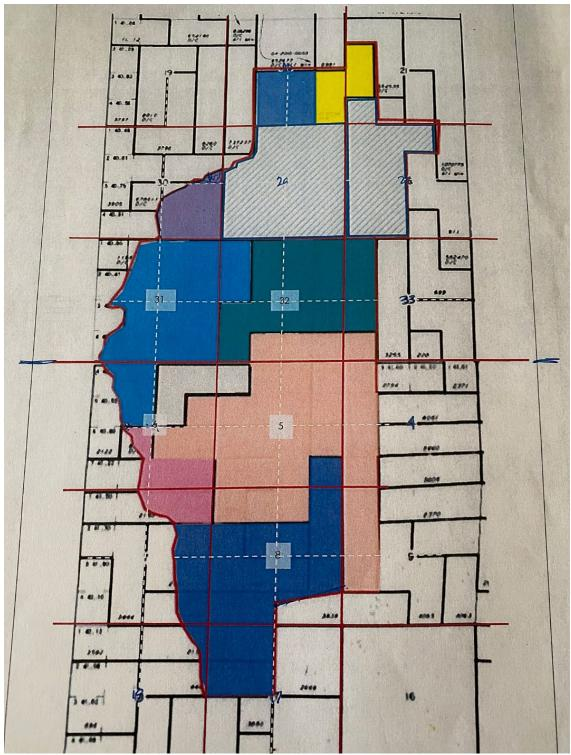


Figure 4. Subdivision/Reconfiguration Results of 'Glass Ranch,' Case No. DS 18-031 & Apps PLN-14366-DS; Project parcel is mapped Orange: APN 217-471-001.

2.2 Proposed Project Overview

The project proposes a total of 278,160 sq.ft. (6.39 acres) of outdoor cannabis cultivation and ancillary propagation and processing facilities. All cannabis development will take place on APN 217-471-001, herein known as the 'project parcel.' The project parcel is located approximately three (3) miles northwest of Blocksburg on a portion of a cattle ranch owned by Mr. Ronald Glass that is known as 'Sherman Flat.' The cannabis project is accessed from Alderpoint Road, a paved county road, and a gravel and dirt unnamed private access road. The project proponents have a signed lease agreement on file with Humboldt County.

This cannabis cultivation will consist of an existing full term outdoor garden of 16,800 sq. ft. (interim permit under Humboldt County, Ordinance 1.0, Apps# 10615 and incorporated into application #12265) and proposed expansion of an additional six (6) acres of outdoor cultivation. The proposed acreage will be divided into three acres of full term outdoor and three acres of light deprivation. Ancillary activities include propagation and processing (drying, and trimming); drying will occur primarily in a proposed steel commercial building (herein 'Multi-Use Building'), but may expand to the propagation greenhouses (one existing and four proposed) if additional space is required.

The project will be developed in stages, herein 'Phases,' in which the implementation of project components is based on a schedule of potential construction times and anticipated costs. Each Phase represents one year, or in terms of cultivation, one growing cycle (March through November). The anticipated timeline, though subject to change based on permit approvals, begins with Phase I (Spring/Summer) in 2022 and ends with Phase IV in 2025:

Phase I – Spring/Summer 2022 Phase II – Spring/Summer 2023 Phase III – Spring/Summer 2024 Phase IV – Summer 2025

Power will transition from gas generators to solar power and water storage will expand from 5,000 gallons of hard sided tanks to over 3.2 million gallons of rainwater collection and storage. See Phases in Section 2.3 below.

Employees will number between six (6) and twenty-five (25) depending on the Phase and the planting schedule. Employees will not stay onsite, but will commute daily to the site in personal vehicles or a project provided van-pool.

The total area (existing and proposed) that will be used for the cannabis project, including cultivation, ancillary buildings, and parking areas will be approximately 386,912 square feet (8.9 acres). See Table 1 below. On a parcel of 1,230 acres (HumGIS), the total cannabis footprint will constitute 0.7% of the total parcel acreage. The existing access road (and spur) are not included in Table 1 as they are used and will continue to be used by both the project and the cattle ranching operator/property owner.

All cultivation and ancillary buildings are located on agricultural lands with slopes of approximately 0-15%. The project is expected to perform minimal grading to anchor the 1 million gallon rainwater catchment tank and level the building site for the Multi-Use Building. Grading for the pond will be 6,385 cubic yards of soil cut and 6382 cubic yards of fill. No trees will be removed.

	Project Feature	Area (sq. ft.)
cillary Development Cultivation	Proposed Full Sun Outdoor	130,680
atior	Proposed Light Deprivation	130,680
ultiv	Existing Full Sun Outdoor	16,800
0	Total Cultivation Area =	278,160 square feet (6.39 acres)
	Existing Shipping Container Storage (40' x 8')	320
	Existing Generator Shed (4' x 3')	12
Ancillary Development Cultivation	Existing Propagation Greenhouse (1 – 20'x 100')	2,000
	Existing irrigation water storage tanks (2 – 2,500 gal)	100
Ancillary Development Cultivation	Proposed Emergency Fire water storage tanks (2 – 2,500 gal)	100
	Proposed Propagation Greenhouses (4 – 20' x 100')	8,000
	Proposed Rainwater Catchment Tank (1 million gal)	21,904
	Proposed Rainwater Catchment Pond (2.2 million gal)	61,756
	Proposed Generator Shed(s)	100
	Proposed Multi-Use Building (120' x 60')	7,200
	Proposed Alternative Energy System (ground mounted solar, battery storage, and earth tube)	1,240
	Proposed Shipping Container storage area (40' x 8')	320
	Proposed Compost Area	900
	Parking/carpool Area	4,800

Table 1. Blocksburg Family Farms LLC., Estimated Project Footprint

2.3 Projected Project Timeline

<u>Phase I</u>

- Improve and rock access roads
- Bring in B&Bs for employee use
- Install (or complete install) 2,200,000 gallon rainwater catchment pond
- Install 2, 2,500 gallons tanks
- Build and plant new propagation greenhouses
- Till, amend, and plant 2 acres new outdoor and 16,800 sq. ft. existing cultivation
- Set up irrigation system for new cultivation
- Establish Compost Area
- Complete septic design and install system
- Build Multi-Use Building (drying/processing/storage)
- Install propane tank

Phase II

- Complete irrigation system
- Use 2,200,000 gallon rainwater catchment pond
- Build and plant remaining propagation greenhouses
- Plant permitted acreage (up to 6.39 acres)
- Install light deprivation infrastructure

Phase III

- Install 1,000,000 gallon rainwater catchment tank
- Install/Activate Alternative Energy System*
- Review/Refine Alternative Energy System performance

Phase IV

• Implement all long term operational procedures

Note: Each Phase represents one year, or in terms of cultivation, one growing cycle (March through November). * If the project has not fully installed and/or tested the solar system by 2025, the project will, nonetheless, remove all gasoline/diesel generator support for the project and only those components that can be supported by onsite solar power and alternative energy systems will continue.

2.4 Site Selection and Standards

Per the Humboldt County Commercial Medical Marijuana Land Use Ordinance (CMMLUO) No. 2559, new cultivation must be located on Prime Agricultural Soils with slopes less than 15%; and the total cultivation area must not occupy more than 20% of the total Prime Agriculture Soils on the property. The project employed Lindberg Geologic Consulting to conduct an onsite soil review and sampling of the project area. Accordingly, the findings, described in detail in the 2016 Engineering-Geologic Review: Prime Soil Classification letter (Appendix E) describe the conclusions by the geologist that the site soils are Grade 1 (excellent) soils that should qualify as prime agricultural soils for the purposes of the Humboldt County Cannabis Cultivation Ordinance. The letter describes the apparent extent of the prime soils as an area, across the Sherman Flat prairie pastureland area, of approximately 40 acres (1,742,400 sq. ft). Therefore 20% of the Prime Ag soils, and the maximum total available area for cannabis cultivation, would be eight (8) acres (348,480 sq. ft). The project will cultivate a maximum of 278,160 sq. ft. (existing and proposed cultivation area), or around 16% of the available Prime Ag Soils; the project complies with the Humboldt County CMMLUO (No. 2559).

The slope of Sherman Flat on which the development is proposed, has been described as "nearly level to gently sloping" and as "relatively level" by the geological and archeological consultants that visited the property (Lindberg, 2017 (Appendix E); Alta, 2017) and thereby meets the siting requirements of the CMMLUO.

2.5 Infrastructure and Cultivation

2.5.1 Existing

The existing development on the project parcel is limited to one full term garden (16,800 sq. ft. canopy with 850 plants in beds), two (2) 2,500 gallon water tanks, one 20-foot by 80-foot propagation greenhouse, one (1) 8-foot by 20-foot steel shipping container, one (1) well with solar collection panels and 2,500 gallon tank. The existing shipping container is used for product storage and for overwinter storage of cultivation materials. The existing greenhouse doubles as a drying space.

The propagation greenhouse (2,000sq. ft.) was added to the cultivation site in 2019. The propagation greenhouse has steel and wood framing with polyethylene sheeting (flexible plastic). This greenhouse employs climate control devices in the form of two (2) 28-inch Snap-Fans and a propane heater. At this time, all supplemental lighting and fans are run with a Honda 3000 gasoline generator. The generator is kept in a nearby generator shed; two (2), five (5) gallon gas cans are stored in a plastic tote in the generator shed. During Phase III of the project, this existing propagation greenhouse will have a solar electric collections system with battery storage. The solar will provide all energy needs for the greenhouse and the generator will be discontinued and moved offsite.

The dirt roads and tracks on the Project Parcel are a result of decades of active cattle ranching, with road development increasing as the ranching has transitioned from horseback as the primary means of cattle management to the use of trucks and ATVs. The existing garden is accessed via established ranch roads. The access to the existing garden is approximately 0.2 miles (1056-feet) off of the main road and is herein known as the 'spur' road.

In 2019, the existing 16,800 sq. ft. garden and surrounding area was surveyed by a botanist. A seasonal wetland was located just outside (north) of the existing cultivation (Appendix B). A wetland delineation

revealed that a portion of the garden site was within the mandated riparian setback. To comply with Humboldt County Streamside Management Area ordinance and the North Coast Regional Water Resources Control Board riparian setback requirements (site was originally enrolled under R1-2015-0023), the cultivation area was shifted slightly southwest and out of the wetland setback. This area was also surveyed by an archeologist (DeGeorgey, 2019). This shift out of the wetland setback occurred in 2019, prior to planting. All pots, soil, and infrastructure has been removed from the buffer and the garden has been reestablished with plants in beds, watered with drip irrigation, and surrounded by a perimeter of 6-ft foot tall rodent-proof fencing. Water from the well is pumped into the existing water storage tanks (two (2) 2,500 gallon); gravity is used to fill the garden's irrigation system.

There are several temporary drying and harvest storage areas proposed for the existing cultivation site (insert in Figure 2) as this site is currently permitted by Humboldt county (interim permit) and is moving forward with State permitting. When the expansion is approved and the proposed Multi-Use Building constructed, the temporary drying and harvest storage areas will be removed.

Proposed Changes to Existing Garden

There will not be any significant physical changes to this garden. The garden will continue as a full-term outdoor garden with one harvest per year. There will be a difference in the management of the product produced at this location. The harvested product will be brought in a truck to the Multi-Use Building where it will be dried, processed, and held; During Phase III, the alternative power system will replace the Honda 3000iS generator.

2.5.2 Proposed

Infrastructure

The project will add four (4) fully enclosed ancillary propagation greenhouses that measure 100-feet by 20-feet (8,000 sq. ft) to support the addition of six cultivation acres to the parcel. These will be built in stages with two to four (2-4) propagation greenhouses constructed during Phase I and the remainder (0-2)built during Phase II. These four (4) greenhouses will be framed with steel and wood; the siding will be polyethylene (flexible plastic). The sides of the greenhouses will be flush with the ground and the floors will be surfaced with permeable landscape matting ('weed matting') and not hardened. Plants will be set on the ground. Because they are closed to the environment, the greenhouses will have climate control systems in the form of exhaust fans that will run intermittently throughout the growing season to manage airflow and temperature in the greenhouse. The project proposes to use two (2) 28-inch exhaust fans (Snap-Fans) per greenhouse (one mounted on each end of the greenhouse). These 28" fans contribute approximately 45 decibels of sound at 10-feet away from the fan and diminishes to 39 decibels at 20-feet away (Appendix C). Propane sourced heat will also be used to manage the climate in the propagation greenhouses. Each propagation greenhouse will have one (1) propane heater that is fueled with a 25gallon portable propane tank. Propagation greenhouses will have ten (10) 25-watt lights in them to maintain plant growth stages. The greenhouses will be managed to prohibit light leakage; the project will utilize blackout curtains that are manually pulled and removed as necessary to prevent light from escaping. In this way, it will conform with the lighting requirements described in the Humboldt County CCLMUO (Ordinance 2559). The cultivation gardens will not be lit at night, as any lighting could interfere with the success of the outdoor plants. The propagation greenhouses may also be used to provide

extra space for plant drying; the existing infrastructure (fans and heat) that supports propagation will be employed.

The Multi-Use Building will have storage and drying/processing areas for all cultivation, existing and proposed. It will be located on the footprint of the burned down barn and occupy 7,200 sq. ft. The Multi-Use Building will be steel (framing, roofing, siding) with a concrete slab (floor); it will have two (2) main rollup doors and several 'person doors.' See Multi-Use Building plans (draft) in Appendix D.

This building will provide propane sourced hot water and heating. The project will have a 300 to 500 gallon propane tank installed and filled by a permitted propane company (Sequoia gas or equivalent); it will be located adjacent to the Multi-Use Building on a concrete pad. All electrical will be installed by a certified electrician. Electricity needs (See section 2.7, 'Power') will be met by the proposed alternative energy source that is currently being developed by Norm Ehlrich, a mechanical engineer at Six Rivers Solar in Eureka, CA. All exterior lighting, to be placed at the entrance and exits of Multi Use Building doorways only, will minimize B.U.G (backlight, uplight, glare) and adhere to the International Dark Sky Association recommendations for Zones 0 and 1.

Water storage will be provided by a 2,200,000 gallon rainwater catchment pond and a 1,000,000 gallon rainwater catchment tank. The pond construction will result in a disturbed area of 61,756 sq.ft. with the pond surface area to be 36,500 sq.ft. The pond has been engineered and includes an overflow design and an erosion control plan. The pond will include one to two (1-2) wildlife escape ramps. The steel tank has a diameter of 167 feet and a footprint of approximately 21,904 sq. ft. See Appendix H for pond and tank details. To secure a tank of this size, the tank will be bolted to an engineered concrete slab. The large diameter and sloped roof design will allow catchment of rainwater and provide a secure and safe (for animals and from leaks/collapse) water storage option for the project.

Cultivation – Proposed Full Term Outdoor (3 acres)

Phase I of the project includes planting one to two (1-2) acres of full term outdoor plants. All plants will be planted directly in the ground in early Summer and harvested in late Fall. Drip irrigation systems will be installed to serve the additional acres of full term outdoor. Phase II ongoing will see up to three (3) acres of full term outdoor planted and drip irrigation completed.

Cultivation - Proposed Light Deprivation (3 acres)

There will not be any light deprivation cultivation during Phase I. During Phase II and ongoing, up to three (3) acres of light deprivation outdoor will be tilled and fertilized with plants in the ground by late March or early April. The light deprivation structures are composed of pvc hoops that will support light deprivation tarps. The blackout tarps will be 'panda' tarps that are white on the outside and black on the inside; these are pulled by hand. The first harvest from the light deprivation cultivation is anticipated in early July, with new plants in the ground by late July (see Table 2 below); the second harvest is anticipated in late October. All tarps will be removed and stored in the Multi-Use Building or in an additional storage container for the winter.

The entirety of the proposed cultivation area (261,360 sq. ft or six (6) acres) will be fenced with 6-foot tall rodent proof fencing.

2.6 Roads and Access

From the north (Eureka area), the route to the project parcels is primarily on Highway 36 (24 miles) and Alderpoint Road (16 miles). Traveling south on Alderpoint road, approximately three (3) miles north of Blocksburg, the route leaves public roads and turns northeast on an un-named private road for 3.2 miles. From the south (Garberville), the project parcels are accessed from Highway 101 via Alderpoint Road (31 miles). The 3.2 miles of un-named private road is composed of preexisting access roads. The project will not develop new access roads for cannabis operations. Roads were in place for cattle ranching and the property owner or ranching lessee will continue to have access to the existing roads for cattle ranching use. The Road Evaluation, performed in February 2020, found that the roads to be used by the project are in good condition with no significant sediment sources observed. The evaluation concluded that, with annual maintenance (maintenance grading, ditch upkeep, and spot rocking), the un-named private roads meet the Humboldt County Category 4 Standards (Appendix F). The project will widen gated entrances surface 100% of driving and parking surfaces with rock in order to facilitate wet season travel (early spring) and reduce fugitive dust that would be present in the late summer and early fall. The rock will be native rock sourced from a local supplier. The project will observe a 10mph speed limit; this speed limit will be posted.

The project will include three parking areas for vehicles. The existing carpool parking area located off of Alderpoint road approximately one (1) mile east on the project access road will be the primary parking area for employees, visitors, and staging area for equipment. This existing parking area is approximately 2,800 sq. ft. in size and can accommodate up to 15 standard vehicles in standard parking spaces (9ft by 20ft). This parking areas is expected to accommodate employees during Phase I as they will carpool to the project area. This parking area will be heavily graveled in order to accommodate wet weather use; gravel will eliminate splash erosion and sediment mobilization. A preexisting parking area on the northwest side of the existing cultivation area and immediately adjacent to the exiting road will also be defined and graveled. This area will accommodate up to five (5) standard parking spaces (approximately 900 sq. ft.). The project will also gravel and delineate a minimum of five (5) standard parking spaces on the west face of the proposed Multi-Use Building (approximately 900 sq. ft.). One of these spaces near the entrance to the building will be concrete and ADA compliant. The project will incorporate, at the discretion of the engineer, designated van parking adjacent to the Multi-Use Building. This space will add an additional 200 sq. ft. of gravel parking area.

2.7 Power

The project will use electric energy in the following ways: LED security lighting on the exterior of the Multi-Use Building, water pumps, supplemental lighting in propagation greenhouses, and space lighting, fans and dehumidifiers inside the Multi-Use Building.

The project intends to meet or exceed established Humboldt County (Ordinances 2559 & 2599) and upcoming CalCannabis limitations on greenhouse gas emissions (\$203(g)(1-4) and \$305(a) and (b)) and generators (\$306) by installing a solar electric system, integrated passive heating and cooling design, and support from a net zero emissions generator. To reach the desired net zero emissions, the system will be designed in stages. Phase III of the project will be a testing and monitoring phase for the alternative energy system, at the end of which the solar electric and passive heating/cooling systems will

be evaluated and improved by the engineer to meet the project's demonstrated needs. Because it is a testing phase, one or more gas generators may also be used during Phase III. If used, generators will be used at maximum efficiency to charge the electrical system (batteries); direct charging of the system will avoid losses from conversion (where DC is converted to AC). During Phase III, the project will be calibrated to produce the most efficient amount of solar and will have predictable energy demands which will allow for the successful transition from gas generator to a power generating gasifier (Energy Compliance Workbook, Appendix N).

2.7.1 Temporary Power - Generators

During the initial phases of the project, Phase I and Phase II, the project will use gasoline powered generators ((1) Honda EU3000iS and (up to 2) Honda EU7000iS) as a primary power source for both propagation fans and lighting as well as drying fans and dehumidifiers. In the event that the alternative energy system is not capable of supporting propagation and/or drying during Phase III, Phase III may also employ generators for power (Greenhouse Gas Emissions analysis, Section 4.8, assumes worst case scenario of generators use for all Phase III operations).

During full build out of the project (Phase II/III), where all 6 acres and 16,800 sq.ft are planted, generators will run propagation greenhouses for approximately 8-16 weeks. The maximum potential gasoline consumption during this time is estimated to be 196 gallons of gasoline per season. Generator support for product drying during a full build out season is estimated to take a maximum of 6.5 weeks and burn 1,680 gallons of gasoline.

During periods of elevated gasoline use, the project will increase the supply of gasoline to (8) five-gallon containers; these will be refilled by employees daily or as needed. See section 4.8 for details.

2.7.1.1 Generator Specifications

Honda EU7000iS

According to the specifications of the Honda EU7000iS, five (5) gallons of gasoline will provide 6.5 hrs. of runtime when producing 7000W (AC). If the demand is lowered to a quarter of the rated capacity, the Honda EU7000iS can run for 18 hrs.

Like fuel consumption, the noise that the generators produce fluctuates as the engines run at various loads. At 100% rated capacity (7000W AC), the Honda 7000 generator produces 58 decibels (dBA) at 23-feet away from the generator. At 1/4 load the Honda 7000 generator produces 52 dBA at 23-feet away.

Honda EU3000iS

According to the specifications of the Honda EU3000iS, 3.4 gallons of gasoline will provide 7.1 hrs. of runtime when producing 3000W (AC). If the demand is lowered to a quarter of the rated capacity, the Honda EU3000 can run for 20 hrs.

Like fuel consumption, the noise that the generators produce fluctuates as the engines run at various loads. At 100% rated capacity (3000W), the Honda EI3000iS generator produces 57 decibels (dBA) at 23-feet away from the generator. At 1/4 load, the Honda 3000 generator produces 50 dBA at 23-feet away.

2.7.2 Long Term Power - Alternative Energy System

The project is currently working with Six Rivers Solar (Eureka) to develop an integrated alternative energy system that will include integrated climate control systems for the Multi-Use Building and solar electric energy. The system will be fully installed and active for Phase III with the goal of achieving 100% renewable energy by the end of the season. Phase III, as the first season of use, will also be a test year for the alternative energy system; the system engineer will be monitoring power loads and production throughout the season and evaluating the system upon completion (drying) of the harvest. With the data collected during the Phase III season (March through November), the engineer will fine tune the system design and make changes where necessary (See 2.7.2.1 below). Phase IV will achieve 100% energy from alternative sources.

The interior climate control system for the Multi-Use Building includes a 100-foot long earth tube that will be buried 12 feet underground and have a diameter of four (4) feet and will include a passive (unpowered) exhaust fan. Climate control will also include a solar water heating component (roof mounted) that will provide hot water for the restrooms and an in-slab hydronic system for interior space heating. The roof of the Multi-Use Building will carry solar electric panels that will provide electricity for the building's interior and exterior lights, security system, and equipment used inside. The propagation greenhouse located near the 16,800 sq. ft. existing garden and the proposed propagation greenhouses on Sherman Flat will each have a solar array with backup batteries that will provide the necessary support for fans and lights. All solar electric arrays will store power in battery banks; the batteries will be available as a source of power during evenings/nights and during cloudy days.

Currently onsite, there is an existing small solar collection system of seven (7) panels that provides the necessary electricity to power the well pump during most weather conditions (project is inactive and no people are on site during the winter months (Nov-Feb)); the cultivators have determined that a battery bank is unnecessary and do not plan to add batteries to the well pump system.

The project intends to build out and use the solar system in Phase III. If the project has not fully installed and/or tested the solar system by the year 2025, the project will, nonetheless, remove all gasoline/diesel generator support for the project and only those components that can be supported by onsite solar power and alternative energy systems will continue.

2.7.2.1 Long Term Power - Alternative Energy System: Array Size Estimates *Multi-Use Building*

At this time, estimates for propagation greenhouse solar array size are available based on known and extrapolated fuel consumption. The electrical engineer used estimates from project proponents for gasoline consumption to anticipate potential energy demand for the Multi-Use Building. The engineer recommends, in addition to the passive heating and cooling elements in the building design, that the project install (2)12.8kw Six Rivers Solar Apollo 13 solar systems comprised of (64) 400W PV panels, 60kw lithium ion battery storage, and a 4kw generator for back up battery charging (Appendix N). These systems, each 12.8kw array occupying approximately 742 sq.ft. of area (1484 sq. ft. total), will be installed on the roof of the Multi-Use Building. The Multi-use Building will have a footprint of 7,200 sq. ft. with a similar estimated roof capacity. If evaluation of the system at the termination of Phase III

growing system results in an additional two (2) 12.8kw systems, the total area occupied by solar panels will be 2,968 sq.ft. The roof of the Multi-Use Building will have the capacity to accommodate all planned (2) and potential (2) arrays.

Propagation Greenhouses

The project currently uses around two (2) gallons of gasoline every four (4) days to run the existing propagation greenhouse. For three (3) propagation greenhouses at full operation (Phase I), it is anticipated that seven (7) gallons of gas will be burned every four (4) days (approximately 52.5 gallons/month). According to the engineer (see Generator Worksheet, Appendix N), a gallon of gas in an average gas burning generator will produce approximately 8.7kwh. Therefore, 52.5 gallons of gasoline is the equivalent of a 456.75kwh/month electrical demand. To provide a system that would produce around 500kwh/month, a 4kw solar system is required. These systems are described as occupying between 240 to 300 sq. ft. of space. Requiring only one third of the 500kwh/month estimated for propagation, the existing propagation greenhouse will have a ground mounted solar array of approximately 200 sq. ft. or smaller installed adjacent to the greenhouse. Battery storage will be in a weatherproof shed/cabinet (max 120 sq. ft.) that will be located adjacent to the greenhouse. Requiring two thirds of the 500kwh/month estimated for propagation, two (2) proposed propagation greenhouses (2) will have a ground mounted solar array of approximately 200 sq. ft. installed adjacent to the greenhouses. Four (4) proposed propagation greenhouses will have a total of 400 sq. ft. of solar array installed. Battery storage will be in weatherproof shed/cabinet (max 120 sq. ft.) that will be located adjacent to the greenhouse (project may repurpose generator shed).

The footprint of the alternative energy system will consist of the roof of the Multi-Use Building, an underground earthtube that extends downslope (west) of the Multi-Use Building for 100-feet (100ft x 4ft), and up to 840 sq. ft. of solar array and battery storage adjacent to propagation greenhouses (See Table 1.). The approximate location of the solar panels and battery sheds are depicted on the Plot Plan and maps in this document (Figures 2 & 3). All panels will be located within the immediate vicinity of propagation greenhouses for maximum power conservation. All proposed panels for proposed propagation greenhouses are located in areas that are outside of riparian setbacks and in areas that have had cultural and biological surveys (Appendix B). The proposed ground based solar array will be located in a location within the currently disturbed area of the cultivation site. While maintaining the aforementioned parameters for location, the solar engineer may modify to some extent the exact footprint and orientation of the panels during installation based on site conditions for maximum solar exposure.

2.7.2.1.1 Back Up Power Supply

Phase III

Because Phase III will be a test year for the Alternative Energy System, there may be a need for a flexible back up power supply. A generator is recommended as a backup supply because a generator will better meet the fluctuations in demand that may occur as a result of the untested system. During Phase III, the maximum amount of gasoline that will be required by generators used to charge system batteries is assumed to be equal or less than the maximum amount required by one 7000iS generator running 24 hours a day for six (6) weeks. See Greenhouse Gas Emissions (section 4.8) for details on estimated gallons of fuel burned. At the end of the Phase III season, the project will remove all Honda EU3000iS and/or Honda EU7000iS generators offsite.

Phase IV

After the system evaluation and associated adjustments have been made at the conclusion of the Phase III growing season, the project will begin Phase IV operations using 100% alternative energy sources. The backup power system that will be in place to recharge project batteries for times of extended cloud cover will be a part of the alternative energy system. The backup power for the system will be a small 4kw generator that is powered by a gasifier, a wood biomass system. As recommended by the electrical engineer, the project will use a wood gasifier to provide backup electricity production to charge the battery bank. Depending on the time of year, the charged batteries will be used in the Multi-Use Building or moved to the propagation greenhouses. A gasifier is a generator that is fueled with wood (Gasifier, Appendix N). The wood fuel (chips, pellets, or other small pieces) is burned in a partial combustion process using a limited oxygen environment and extremely high temperatures to create wood gas. The resultant wood gas, called 'syngas,' is then used to power a generator which will recharge project batteries. The syngas into the environment. In addition to the production of syngas, the gasifier produces a byproduct called biochar. Biochar is a stable charcoal that is high in carbon that will be composted onsite.

Emissions from the burning of syngas in the generator are generally found to be comparable to that of a diesel fuel generator (Palmer, K. et. al., 2018), but can vary depending on the fuel burned, the type of fuel, the moisture content of the fuel, and the gasifier itself. However, these potential project emissions, according to a 2018 Environmental Protection Agency (EPA) Policy Statement, are carbon neutral due to the fact that they are directly associated with the use of forest biomass for energy. The declaration of carbon neutral is based on the biological process of sequestration, in which plants absorb CO2 from the atmosphere as they live and grow. When the plant decays, or is harvested and burned, the CO2 is released back into the atmosphere (EPA, 2018c). Biomass emissions are also sometimes described as 'recycled' CO2 versus the 'new' CO2 emission from the burning of fossil fuels. With regard to air quality, the small size of the engine (4kw) and the irregularity of use (backup system) imply a system that is not expected to contribute significantly to the degradation of the North Coast Air Basin. The gasifier and generator back up system for battery charging during periods of extended cloud cover is not subject to permitting by the North Coast Unified Air Quality Management District (NCUAQMD Rule 110; Correspondence: NRM with NCUAQMD permitting engineer and Humboldt County Planning and Building Department, March 9, 2021).

The gasifier recommended by the project's electrical engineer at Six Rivers Solar and the associated 4kw generator (i.e.: Honda EU2200i or equivalent) will be installed adjacent to the Multi-Use Building, replacing, or occupying the proposed generator shed. Fuel storage will be stored immediately adjacent to the shed or in the Multi-Use Building. The gasifier will utilize slash or chips from logging or maintenance projects on the ranch or purchase or receive chips or pellets from local sources. Th is gasifier will need to burn approximately 22 pounds of wood chips to replace one gallon of gasoline. While true charging time will depend on the specifications of the equipment (charger) and battery state (% charge), equivalent charging estimates (Tesla car charging) for 60kW of lithium ion battery storage with a 220V charging source describe an average charge time of six (6) to twelve (12) hours (Enel X, 2019). The EU22000i requires one (1) gallon of gasoline to provide 3.2 hours at maximum load. Assuming the generator will run at maximum load for the maximum time, the project will need 88 pounds of wood fuel to gain the

equivalent of four (4) gallons of gas and 12 hours of charge time. The number and frequency of battery recharging with the gasifier will depend on the stage of the project (planting versus drying) at the time of battery recharge. To ensure that the project is prepared for a low battery charging event (extended cloudy weather), the project will keep approximately 300 pounds of wood fuel on hand. For reference, this would be around eight (8) 40lb bags of pellets.

If the project experiences a catastrophic emergency that results in a total failure of the project's internal distribution system (CARB, 2018), the project will use a portable generator to maintain plant viability (power to support propagation and drying). This emergency backup generator will be brought in from offsite; it will meet current engine requirements and will be equipped with a non-resettable hour-meter (3 CCR § 8306).

2.8 Construction

The project and associated construction components will be split into three (3) active phases as identified in the Project Timeline (2.4). The combined construction period (all Phases) will be between 13 and 16 weeks.

All construction will take place during daylight hours; no lighting will be required for construction purposes. Heavy equipment used during the construction phase will include a backhoe, compactor/roller, dump truck, water truck, concrete truck, and power tools. Power tools will use a generator provided by the contractor. Equipment will reach the sites using Highway 36 and Alderpoint Road and the un-named private ranch road. The contractor will operate in a manner that meets established construction BMPs: if any equipment is stored on site a drip pan will be placed underneath, fuel for the equipment will not be stored on site, and equipment will be inspected for leaks. During the construction phase, a portable toilet and handwashing station will be provided for construction workers and serviced at regular intervals by a portable toilet service provider. The project estimates that there will be an average of five (5) construction employees onsite during project construction.

The roads and the construction sites will be watered between 0-3 times per day, as necessary depending on meteorological conditions to suppress fugitive dust (PM10). Water used to fill the water truck for dust abatement will come from the existing water source (well). The maximum amount of water needed for dust suppression is for road dust; it is estimated to be as low as 1,671 gallons a day and as high as 34,335 gallons (for three (3) passes on roads) a day. See section 2.11.2 for more details.

Following the construction of all infrastructure, areas of bare dirt will be seeded with grass seed (no species on the California invasive list will be included in this mix) and covered with two (2) inches of weed free straw.

2.8.1 Phase I

Part one of the Phase I construction will include grading of the 2.2 million gallon rainwater catchment pond as well as upgrades to the main access road and existing garden access spur road (annual maintenance as recommended in the roads surveys (Appendix F) and addition of gravel to road). The proposed pond will have a total disturbed area of 61,756 sq.ft., of which the pond will occupy approximately 36,500 sq.ft. The cut and fill amounts are 6385 cubic yards and 6382 cubic yards

respectively. The proposed Multi-Use Building is a rebuild of a burned down barn and will require scraping or 'blading' to level the site. The septic system and the alternative power system will require a limited amount of trenching. The earthwork is estimated to take approximately two (2) weeks to complete.

Part One (earthmoving)

Estimated Time for Completion = 2 weeks

- grading rainwater catchment pond
- rocking of main access road, spur, and parking areas
- grading/compacting for Multi-Use Building and slab foundation
- trenching for septic system
- trenching for alternative power system (earthtube)

Part Two of Phase I includes the construction (concrete slab, framing, siding, etc.) and the finish work (wiring, plumbing, etc.) of the large Multi-Use Building. The septic system and the propane tank will be installed and connected. The project proponent is also planning to construct two to four (2-4) propagation greenhouses during Phase I.

Phase I also includes planting up to two (2) new acres of outdoor cannabis and the existing 16,800 sq. ft. garden. The new acres have a low slopes and will not require grading; individual planted areas will be hand tilled with amendments in situ and the plants will be planted directly in the ground.

Part Two (construction & finish work) Estimated Time for Completion = 8 - 9 weeks

- irrigation system development
- slab for Multi-Use Building
- construction of Multi-Use Building
- septic tank installation
- propane tank installation
- propagation greenhouse installation
- all electrical and plumbing connections

2.8.2 Phase II

No earthwork is proposed for Phase II.

The remaining three (3) acres of full sun outdoor will be tilled and planted and the three (3) acres of light deprivation will be tilled and planted. The light deprivation systems will be installed in very early spring during Phase II. The light deprivation structures are a low impact construction component as they consist of pvc hoops and panda tarps. The tarps are put up every spring and removed to storage every winter. The final two (2) propagation greenhouses, if not completed in Phase I, will be constructed during Phase II. Irrigation for the

Part Two (construction and finish work) Estimated Time for Completion = 1-2 week

- propagation greenhouse installation
- construction of light deprivation infrastructure

• irrigation system development

2.8.3 Phase III

During Part One of Phase III, the 1,000,000 gallon rainwater catchment tank pad will be graded. This steel tank has a diameter of 167 feet and a footprint of approximately 21,904 sq. ft (Appendix H). To secure a tank of this size, the tank will be bolted to an engineered concrete slab. Because the location of the tank (Figures 2 & 3) will be a low slope area, the grading for the slab is expected to be minimal.

Part One (earthwork)

Estimated Time for Completion = 0-1 week

• grading/compacting for rainwater catchment tank

Part Two of Phase III includes the finish work for the rainwater catchment tank and the final irrigation system installation and the installation of the alternative energy system (photovoltaic panels), and gasifier.

Part Two (construction & finish work)

Estimated Time for Completion = 2 weeks

- alternative power system installation
- installation of gasifier
- slab for rainwater catchment tank
- installation of rainwater catchment tank

2.8.4 Phase IV

There is no planned construction during Phase IV. Phase IV is the beginning of standard annual project operations.

2.9 Project Operations

When the project is running at full capacity (Phase II -IV) employees will be onsite in early spring to start the propagation greenhouse. In early spring (usually March) the propagation greenhouses will receive clones in soil cubes that come in sets of 100 on trays. When the cultivators transport the clones to the Project Parcel in early spring, they also bring one load of soil from a supplier in Eureka. The clones are immediately transplanted into four inch (4") pots. All soil is used. These clones are then set on the floor of the propagation greenhouse (weed matting) to mature and are hand watered. In March, the light deprivation three (3) acres are tilled and fertilized before receiving transplants from the propagation area (late March or early April). After the light deprivation area plants are in the ground, the full term acreage (six (6) acres plus existing 16,800 garden) is prepared by tilling and fertilizing and another round of clones is brought into the propagation greenhouses. The full term gardens are generally planted with plants from the propagation greenhouse in May. In early July, the propagation greenhouses are supplied with an additional load of clones and soil for replanting to supply the second run of light deprivation cultivation. See Table 2 for approximate full term and light deprivation planting and harvesting schedules.

When the project is running at full capacity (Phase II - IV), the first harvest from the light deprivation acres (3) will take place in July; the second (2) harvest will take place in October/November when the second (2) light deprivation run and the outdoor will be harvested.

Harvests will consist of cutting the plants of excess stem and leaves and transporting them to the Multi-Use Building. The product from the existing 16,800 sq. ft. garden will be transported from the garden to the Multi-Use Building on a truck trailer; the product from the proposed six (6) acres of cultivation will be cut and walked out of the garden to the road where it will be loaded onto a truck trailer. The cut stems and leaves will be moved in a truck to the compost area. After drying in the Multi-Use Building, the plants will, most often, be moved offsite for processing; some plants may also be moved to a designated processing area in the Multi-Use Building where the plants will be finished/trimmed by hand and/or machine and then packed for transport offsite. The project anticipates finishing most product offsite. All product that is awaiting transport offsite will be held in a secured room or in a secured shipping container inside of the Multi-use Building.

Full Term Gardens	Light Dep 1st Run	Light Dep 2nd Run
May-June (Veg)	March-April (veg)	July-August (veg)
June-October (Flower)	May-July (flower)	August-October (flower)
November (Flower/Harvest)	July (harvest)	October (harvest)

Table 2. Proposed Cultivation Schedule(s)*

*Actual start date will vary; dependent on a variety of factors including local weather and specific cannabis strain requirements.

All soils for plants (propagation, full term, and light dep plants) are fertilized the same way. Fertilizer is dissolved or mixed into water and delivered to plants. Plants, when needed, are treated for pests and fungus using beneficial bugs or a powdered sulfur fog. All irrigation of cannabis (apart from hand watered propagation greenhouses) is completed by a timed, metered, drip irrigation system that prevents over watering. During the summer months, the cultivator may supplement the watering system with hand watering where necessary (depending on individual plant needs).

2.9.1 Site Winterization

Before wet season rains begin, and in preparation to leave the site until Spring, the following winterization protocols from the SWRCB Cannabis General Order WQ 2019-001-DWQ will be observed:

- All organic materials will be removed to the compost pile. Compost pile will be covered with a roof and three sides and an impermeable floor or the proponents will use a weighted tarp system with a straw wattle perimeter.
- Greenhouse sheeting and systems will be removed to storage for overwintering.
- All light deprivation tarps will be collected and moved to storage in a shipping container or the Multi-Use Building.
- All solar electric battery components will be removed to storage in Multi-Use Building (with spill containment).
- All gasoline containers, nutrients, and other chemicals will be removed to long term storage in Multi-Use Building (with spill containment).
- Culverts will be inspected to ensure they are not blocked by debris or sediment.
- The site will be inspected for garbage and all solid waste and recycling removed offsite for the winter.

• All planted acres will be seeded with a cover crop (i.e., clover) with weed free straw used.

2.10 Employees

During Phase I, the project anticipates six (6) full time employees. Employees are expected to be hired from the existing workforce in the nearby communities of Alderpoint and Blocksburg; they will work during the day and return home in the evening. A round trip commute from Blocksburg to the project site will be just under seven (7) miles. Extending the round trip to the community of Alderpoint will add an additional 20 miles. Phase I employees will drive personal vehicles to the existing carpool parking area (See description in section 2.6). The majority of employee vehicles will remain in the parking area as the employees will be required to carpool to the project site. Only one to two (1-2) vehicles are expected to travel the remaining length of the access road to the cultivation area.

Phase II-IV of the project anticipates using approximately 20 employees on average throughout the season to plant, tend, harvest, and process the 278,160 sq. ft. of total project cultivation. For five to eight (5-8) weeks, during times of increased labor (planting and processing the final crop(s)), the project might, depending on availability of labor, increase the number to 25. The project will purchase one (1) or two (2) passenger vans that will seat 12 to 15 people. Employees will be picked up and dropped off at their houses using a project van/s in a fashion similar to that of a school bus. In total, the two vans will make a maximum of two (2) morning and two (2) evening trips per day for a total of two (2) round trips per day. The van/s will be parked overnight at the home of the project proponent or that of the van driver and will remain at parked at the Muti-Use Building during the day when employees are on site. The exception to this will be those times in the early spring and late fall when employee numbers are low (six (6) or less) due to a ramping up or a slowing down of cultivation activity. During these times, as in Phase I, employees will utilize their personal vehicles and the carpool parking lot.

From the parking area near the Multi-Use Building and the parking area in front of the existing 16,800 sq. ft. garden, employees will walk to their assigned work locations using designated natural surface paths that will be approximately two (2) feet wide. These paths are anticipated to maintain grass cover for most of the season as the area is a natural grassland with existing and well established vegetation communities; the anticipated use (walking) is not considered intensive.

2.11 Water 2.11.1 Water Infrastructure Well

There is one existing well onsite that will be used for the project. The well has a production rate of 28 gallons/minute, as established in a recent drawdown pump test. This production rate will allow the project to pump up to 40,320 gallons in 24 hours. (Appendix I for well report and drawdown test details).

Water Storage (pond and tanks)

Pond: The 2.2 million gallon rainwater catchment pond will be constructed during Phase I. Depending on the timing of project approval pond may be constructed prior to phase I growing season, or after phase I growing season. The pond will collect water over the winter (between Phase I/II) and be ready for use during Phase II.

Tanks: The project currently has two (2), 2,500 gallon hard-sided plastic tanks (polyethylene); these tanks serve as water transfer and storage for the existing 16,800 sq. ft. full term garden. During Phase I, the

project will add an additional (2) 2,500 gallon plastic tanks. During Phase III, the project will add a steel 1 million gallon rainwater harvest/storage tank. The tank will collect water over the winter (between Phase II/III) and be ready for use during Phase III.

The total amount of water in storage at full build out (Phase III) will be 3,210,000 gallons.

Irrigation System

Water conservation efforts will include a timed drip irrigation system(s) for all gardens and the use of mulching to manage soil evaporation. Water transfer lines will be checked regularly for leaks from poor seals, cracks, and other damage; if damage is found, the system will be immediately repaired.

2.11.2 Estimated Water Use

• Construction

The project will use water during construction to manage fugitive dust. A toilet and handwashing station will be a rented and maintained by a local portable toilet company. Drinking water will be brought onsite by individuals for individual use and the toilet facility.

A water truck will be onsite to spray roads, grading areas, and spoils piles, if necessary, during initial road improvements and during project construction. If a water truck is needed, the truck will spray roads during gravel spreading and grading sites/spoils between zero to three (0-3) times per day. For this project, dust is anticipated during the transport and spreading of the gravel on the road surface, and during the scraping/grading and excavation components. The Multi-Use Building will be scraped with some excavation for the installation of the alternative energy system (see section 2.7). The project will require some grading to level the ground where the rainwater catchment tank will be located, and there will be limited excavation for septic tank and system installation.

Establishing a representative number of gallons of water needed for dust suppression is difficult and application rates can vary; the difficulty lies in that water demand is directly relative to the meteorological conditions leading up to and during the planned dust emission events, traffic on the road or site during dust suppression (BLM, 2016), as well as soil condition and type (Yonkofski, 2018). In order to gauge this complexity on the ground, water sprayer/truck operators often rely on trial and error, with best management practices (BMPs) that describe indicators in terms of visible emissions (40% opacity); or track out where dirt, either dry and loose, or too wet and mobilized, is carried out of the construction area (NCUAQMD 2015). This variability is noted in the records of water use; in one review of common practices, the application of water for dust suppression ranged from 0.1 to 4.5 L/m2 (Yonkofski, 2018).

In an effort to estimate the gallons of water needed to suppress fugitive dust during earth moving activities, this analysis takes the mean amount (2.3 L/m2) from the aforementioned ranges. At 2.3L/m2, the road would require 11,445 gallons of water to prevent dust (up to 34,335 gallons for three (3) passes). At 2.3L/m2, the grading/scraping and excavation would require 5,157 gallons of water to prevent dust. See Table 3 below. While the reality of the construction progress is not parsed into specific units as described in the Table 3 (i.e., the entire road may be rocked over several days, requiring water for dust prevention only once or multiple times per work area), the totals provide working estimates of potential water use for dust suppression. Therefore, with the project's water storage (5,000 existing) and a daily

recharge rate of 40,320 gallons, the project would be able to provide and sustain all estimated water needed for effective and ongoing dust suppression.

Water Application rate = 2.3L/m2											
Project Feature	Area (sq. ft.)	Area (m2)	Water needed -Water needed -LitersGallons								
Primary and Spur Roads	3.2 miles (16,896ft) @ 12ft wide = 202,752	18,836.3	43,323.49	11,445							
(P) Rainwater Catchment Pond (2,200,000 gallons)	61,756	5,737	13,195	3,486							
(P) Rainwater Catchment Tank (1,000,000 gallons)	21,904	2035	4680.5	1,236							
(P) Generator Shed(s)	100	9.3	21.2	5.6							
(P) Multi-Use Building (120' x 60')	7,200	669	1538.7	406.5							
Proposed Alternative Energy System	+/- 400	37	85.1	22.5							

Table 3. Estimated Gallons of Water Required for Project Construction Dust Prevention by Area

• Operations

Water will be used during project operations to irrigate crops and provide water for drinking, sinks, and toilets. According to the Federal Water Use Indices, employees in a range of commercial setting use between 10 to 15 gallons of water per day (includes drinking water, toilet, and handwashing) (2020; US Dept Energy). This agricultural setting is likely to demand water at the upper range of 15 gallons per day per employee. Therefore, with 20- 25 employees on site per day during Phase II-IV (see section 2.13), the project will provide an additional 9,000 to 11,250 gallons per month (30 days), or 54,000 to 67,500 gallons per season (six (6) months). During Phase I, with six (6) employees, the project will demand an additional 2,700 gallons per month (30 days), or 16,200 gallons per season (six (6) months).

Based on the project proponents' experience with outdoor and light deprivation cannabis cultivation in the same geographic area as the proposed project (existing 16,800 sq. ft. and additional nearby cultivation (PLN-10812-CUP), the project estimated that each acre (includes both full term and light deprivation) of cannabis cultivation will require between 5,000 to 7,000 gallons of water every two to three (2-3) days depending on time of year and weather conditions. This means that during Phase I, if the project plants one (1) acres of outdoor in addition to the existing 16,800 sq. ft of existing full term outdoor (total of 1.39 acres), the project could use between 424,940 and 892,376 gallons of water for crop irrigation; these numbers represent the extreme minimum number of gallons and the extreme maximum number of gallons that could be used. A more likely number (Table 4, blue) is based on seasonal averages in which the hottest months (July, August, September) use the most water and the cooler months (May, June, October) use the least water. This more likely scenario results in approximately 658,658 gallons of water to irrigate

one (1) acre and 16,800 sq. ft. of outdoor cannabis. See Table 4 below for irrigation use calculations. Adding in the employee water use, the total increases to 674,858 gallons of annual project use. If two (2) acres are planted, the number of gallons increases by 478,400 for a potential maximum Phase I total of 1,153,258 gallons. This amount can be provided by the onsite groundwater well; See Section 2.11.3. Depending on timing of project approval, the rainwater catchment pond may be in place and would therefore be used in lieu of the well as primary irrigation water source for Phase I.

Phase I of the project, including employee use, is estimated to be between 674,858 and 1,153,258 gallons of water.

During Phase II/III, the total acreage planted will be up to six (6) acres plus the existing 16,800 sq. ft. of existing (total of 6.39 acres). Project operations at full capacity could consume a maximum (drought conditions) of 4,112,375 gallons and as little as 1,958,274 gallons of water for crop irrigation. These numbers represent the extreme maximum number of gallons and extreme minimum number of gallons that could be used. A more likely number is based on seasonal averages in which the hottest months (July, August, September) use the most water and the cooler months (May, June, October) use the least water. This more likely scenario results in approximately 3,035,326 gallons of water for crop irrigation. Adding in the average anticipated propagation water use moves the number up to 3,090,326 gallons of water for the project. See Table 5. below for irrigation use calculations (numbers in blue represent most likely scenario of water use). Including the additional maximum 67,500 gallons for employee use, the total increases to 3,157,826 gallons of annual project use.

At full project operations, water use is estimated to be 3,157,826 gallons of water.

The 2.2 million gallon rainwater catchment pond will be in place and will be used as a primary irrigation water source for Phase II and Phase III. Water use in excess of storage capacity (3,157,826 gal demand - 2,210,000 gal storage) will be 947,826 gallons per year.

The 2.2 million gallon rainwater catchment pond and the 1 million gallon rainwater catchment tank will be in place for Phase IV. Water use in excess of storage capacity (3,157,826 gal demand - 3,210,000 gal storage) will be -52,174 gallons; that is, by Phase IV, the project is expected to have a passive storage capacity that supplies all of the water needs for the project.

	Jan	Feb	March	April	May 31 days	June 30 days	July 31 days	August 31 days	September 30 days	October 31 days	Nov	Dec	TOTAL gal/year
Max H20 = 7,000 gallons /2 days per acre	0	0	0	0	150,346	145,496	150,346	150,346	145,496	150,346	0	0	892,376
Min H20 = 5000 gallons /3 days per acre	0	0	0	0	71,593	69,284	71,593	71,593	69,284	71,593	0	0	424,940
*Where total acres = 1.39									Ex	xpected 658,6	l Use = 558		

Table 4. Phase I: Expected Use (Blue) and Max/Min Range of Irrigation Water Use *

Table 5. Phase II/III/IV: Expected Use (Blue) and Max/Min Range of Irrigation Water Use

	Jan	Feb	March	April	May* 31 days	June* 30 days	July* 31 days	August* 31 days	September* 30 days	October* 31 days	Nov	Dec	TOTAL gal/year
Max H20 = 7,000 gal /2 days per acre	0	0	0	0	692,846	670,496	692,846	692,846	670,496	692,846	0	0	4,112,375
Estimated average propagation water use**	0	0	10,000	10,000	10,000	10,000	10,000	5,000	0	0	0	0	55,000
Min H20 = 5000 gallons /3 days per acre	0	0	0	0	329,927	319,284	329,927	329,927	319,284	329,927	0	0	1,958,274

*Where total acres = 6.39 and where light deprivation cultivation and full term are not distinguished

** Where propagation water use is approximately 2,500 gallons/week

Expected Use = 3,090,326

Initial Study, Blocksburg Family Farms, LLC. Humboldt County APN: 217-471-001 PLN-12265-CUP

2.11.3 Feasibility

Phase I (well)

During Phase I, the primary water source will be the existing well; the 2.2 million gallon pond may be constructed. The well has a production rate of 28 gallons/minute, as established in a recent drawdown pump test (Appendix I). This production rate will allow the project to pump up to 40,320 gallons in 24 hours. In Phase I, the project will plant 1.39 to 2.39 acres of outdoor cultivation. For 1.39 acres, if the temperature demands the maximum anticipated amount of water (7,000 gallons per acre per two (2) days) for plant success, the water use will be 9,700 gallons every other day. The project will stagger garden watering and administer 4,850 gallons per day over eight (8) hours. Expansion of Phase I to two (2) acres and 16,800 sq.ft. is also feasible; for 2.39 acres of cultivation at maximum temperatures, the water use will be 8,350 gallons per day. With the maximum irrigation demand at 8,350 gallons per day and a total potential well recharge rate of 40,320 gallons per day, the use of the existing well as the primary water source for Phase I is feasible.

Phase II/III (well and rainwater pond)

During Phase II/III, the primary water source will be the exiting well and the 2.2 million gallon pond. During this phase, the project will plant up to 6.39 acres of full term outdoor and light deprivation cannabis. If the weather conditions during the growing season (does not include propagation water) require the maximum amount of water, 7,000 gallons every two days per acre, the project will use 44,700 gallons every other day. The project will stagger garden watering and administer 22,350 gallons per day.

The addition of employee water use (9,000 to 11,250 gallons per month or a maximum of 375 gallons per day) and propagation water requirements (10,000 per month or approx. 333 per day; see Table 5) would mean that demand during Phase II/III could reach a total of 23,058 gallons per day. This amount is still within the daily capacity of the well alone (recharge rate is over this amount); total water demand for Phase II and III is sustainable.

While water demand for Phase II/III irrigation using only the existing well is feasible, the project will have the benefit of the 2.2 million gallon rainwater catchment pond to support irrigation demands. The 2.2 million gallon rainwater catchment pond will be in place and will be used as a primary irrigation water source for Phase II. Water use in excess of storage capacity (3,157,826 gal demand - 2,210,000 gal storage) will be 947,826 gallons. This amount is expected to be withdrawn from the well.

Phase IV

Phase IV will see the same potential water demand as Phase II/III, but will include both the 2,200,000 gallon rainwater catchment pond and a 1,000,000 gallon rainwater catchment tank. The 2.2 million gallon rainwater catchment pond and the 1 million gallon rainwater catchment tank will be in place for Phase IV. Water collection and storage exceeds demand by 52,174 gallons (3,210,000 gal storage - 3,157,826 gal demand). By Phase IV, the project is expected to have a collection and storage capacity that supplies all of the water needs for the project. Well use is not anticipated, but will be available as a backup water source.

2.12 Water Quality

The gardens, propagation greenhouses, Multi-Use Building, compost area, and rainwater catchment tank observe all Humboldt County and State (SWRCB) setbacks to riparian habitats. The project parcels have two (2) seasonal wetlands and a perennial wetland/pond feature located to the east of the proposed expansion area as well as an additional small slope wetland located to the west of the proposed cultivation area and an additional wetland feature located northeast of the existing 16,800 sq. ft. full term garden. The proposed six (6) acres of outdoor cultivation on APN 217-471-001 will observe the most conservative (maximum) setback of 100 feet from the seasonal wetlands (SWRCB) or more (Mitigation Measure-Bio 6; Figure 12) and a setback of 150 feet from the perennial wetland (Humboldt County SMA).

Storm Water

In an effort to minimize concentrated stormwater runoff from the cumulative addition of approximately 7,200 sq. ft. of impermeable roof surfaces (Multi-Use Building), the project will employ infiltration tranches/french drains as a method of managing the runoff from the Multi-Use Building. Storm water is expected to infiltrate in the distance (approximately 250-feet) between the gutter exit points and the nearest water features (wetlands).

The 21,904 sq. ft. rainwater catchment tank will not have storm water runoff. In the event that the tank fills, the tank will have a standard pipe to ground overflow system that will be directed away from the wetland. The light deprivation hoop houses and propagation greenhouses will use sheeting during the growing season (early spring through fall); all sheeting will be removed during the rainy season. In preparation for the rainy season, all in ground planting areas will be planted with a cover crop and weed free straw or other mulch will be used.

Dirt roads and poorly sized or designed stream crossings are known to contribute to poor water quality through sheet erosion, bank erosion, and even road washout. The project will add gravel to all project roads such that dust and sediment transport through sheet flow or surface erosion are minimized. There are five (5) stream crossings on the project parcel that have been identified as poorly designed or undersized. These crossings will be improved with the long term goal of improving water quality by eliminating sediment inputs from erosion and crossing failures (CDFW LSAA No. 1600-2020-0271-R1, Appendix K).

The existing 16,800 sq. ft. project was originally enrolled in the North Coast Regional Water Quality and Control Board order (R1-2015-0023; WDID 1B161057CHUM) and is now enrolled in the current State Water Resources and Control Board General Cannabis Order (WQ 2019-0001-DWQ; WDID 1_12CC419213). Pending project approval, the enrollment will be modified to include the additional proposed cultivation. The project will implement all applicable Best Practical Treatment or Controls (BPTCs) outlined in the State Water Board's (SWRCB) Cannabis Cultivation Policy (Attachment A, Section 2, February 2019).

Construction

Soil disturbance, grading, will occur at the prosed rainwater catchment pond site as a result of this project. The project will not grade the proposed planting areas (6 acres) or conduct large scale tilling. Instead, each designated plant location will be individually tilled by hand. The Multi-Use Building will be located

in the footprint of a burned down barn. Preparation of this site will require scraping to level the site for rebuilding.

The 1 million gallon, 21,904 sq. ft., rainwater catchment tank will include leveling. In the context of significance to water quality, the potential for slumping and sliding that could result in tank failure are not relevant in that the tank will be located on slopes of 15% or less and will require an engineered pad that will review site specific soil conditions to the extent deemed necessary.

The amount of earth moved as a result of proposed 2.2 million gallon rainwater pond grading will be 6,385 cubic yards. As outlined in the Grading and Erosion Control Plan (Appendix H), Linear sediment controls (straw wattles) will be installed at the toe of the slope, face of the slope, and at the grade breaks of exposed slopes control and capture sediment at the pond site. A temporary silt fence will be used at the base of the slope. Wattles will be left in place as revegetation progresses. All disturbed soils resulting from construction disturbances will be revegetated. Natural seeding from the surrounding grasslands and, where necessary, supported revegetation (seed casting), is expected to rapidly re-populate disturbed areas with grasses. Wattles, silt fencing, and revegetation on areas of low natural slopes will eliminate sediment mobilization associated with bare ground. In addition, the project will apply for the SWRCB Construction General Permit and adhere to all stormwater requirements developed therein.

Agricultural runoff

The threat to water quality from agricultural runoff is not significant at this project location. Plants will be watered by a controlled and automated watering system at agronomic rates to prevent overwatering and eliminate runoff. The watering system will be periodically inspected for leaks and worn parts will be immediately replaced. The natural slope of the site is low, described as "nearly" or "relatively" level by the geological consultants and archeological that visited the site (Appendix E). Any escaped runoff would travel through the mulch used by the project and across the site at a low velocity and over grazing land (grass); the potential for escaped cultivation runoff to move sediment and contaminate streams is very low. See Sections 4.4.4, 4.7 and 4.10 for more details.

2.13 Hazardous Materials - Fertilizers, Pesticides, Rodenticides and Petroleum Products

Fertilizers, Pesticides, Rodenticides

The project will apply fertilizers and pesticides. The project will not use rodenticides. The nutrients and pesticides will be stored in locked metal storage cabinets and all liquid chemicals will have secondary spill containment in the form of plastic totes or spill containment pallets. Granular fertilizers will be located in the Multi-Use Building in their original bags/buckets on top of a tarp/sheeting with perimeter edges wrapped upward to prevent spill out. A spill kit will be kept in the Multi-Use Building; this spill kit will contain kitty litter, sorbent pads, shovel, polypropylene broom, a large bucket with a lid, disposal bags, gloves, and safety goggles.

In order to limit over fertilizing, the project has had site soils tested for chemical composition (TeaLAB, Appendix L); this analysis will be the basis for fertilizer composition. The fertilizer will be a granular recipe containing the missing/necessary chemical components and will be applied at 50 pounds per 100 sq. ft. The granular 'tea' will be applied to the six (6) acres (261,360 sq. ft.) of new cultivation over two (2) seasons (Phase I and Phase II); this will result in an approximate total of 130,680 lbs. of fertilizer

applied. The project anticipates that once the soil is brought up to an improved level with planned initial amendments, subsequent testing will show a more even chemical balance with a less intensive (lbs./sq. ft.) amendment regime going forward. The project proponents will submit the fertilizer recipe and anticipated amounts to the county CUPA officer for review (See Section 4.9 for more details). All Safety Data Sheets (SDSs) will be posted wherever chemicals are stored or applied.

Pests will be managed in two ways. The first method is through the use of predator insects. These 'beneficial bugs' are applied by hand to the plants; they are shaken onto targeted plants. These insects are not stored onsite, but instead are brought to the project parcels and used immediately (within 24 hours).

The second method of managing pests is through the application of powdered sulfur. The sulfur is stored in the Multi-Use Building in sealed plastic totes. One to two (1-2) 40-pound bags are kept on hand. Sulfur is commonly used on agricultural products and is ubiquitous in the environment. The EPA's pesticide reregistration factsheet (EPA, 1991) and subsequent reregistration review (EPA, 2015) conclude that negative human health impacts from sulfur, when used as a pesticide, are generally associated with inhalation by handlers. As recommended by the EPA, the project's sulfur handler will wear a respirator, goggles, gloves and protective clothing when applying powdered sulfur. Sulfur will be applied on clam days to maximize the application of the product and to avoid drift.

Sulfur impacts on aquatic and terrestrial species, to the extent known, are less than significant as the EPA has found that sulfur has "no effect" on listed aquatic species and listed terrestrial vertebrates that do not rely on insects as a primary food source. The National Pesticide Information Center (NPIC) publication about sulfur describes sulfur as being "practically non-toxic" to honeybee pollinators (Boone, C. et. al., 2017).

The project will keep cleaning chemicals (one (1) gallon industrial peroxide) on hand for cleaning and sanitizing of the drying/processing areas and equipment, as well as the periodic cleaning and sanitizing of other workspaces and equipment. The cleaning chemicals will be kept in a storage bins in the Multi-Use Building.

Petroleum Products: Gasoline and Propane

The project will use gasoline onsite. During normal long term operations (Phase IV), the project will keep 20 gallons of gasoline on hand in four (4), five (5) gallon containers) as fuel for property maintenance and cultivation equipment (gasoline powered pesticide (sulfur) fogger, string trimmer, lawn mower, and emergency vehicle needs). Property maintenance equipment and fuel will be stored apart from the fertilizers in the Multi-Use Building. This building will have an impermeable concrete floor and the fuel will be stored in corrosive resistant plastic bins. In addition to property upkeep equipment and fuel, there will also be a location for the storage of other cultivation related components. These components include irrigation tubing and repair equipment, plant support stakes, and biodegradable trellis among other things.

During Phase I-III, the project will keep fuel for gasoline generators in addition to the 20 gallons of general property maintenance and cultivation equipment fuel. In general, the generator fuel will be stored in waterproof totes that provide spill containment in the generator sheds and the Multi-Use Building (four (4) to eight (8), five (5) gallon containers). During periods of peak fuel use, the project will resupply

daily or every other day or daily depending on amount of fuel used. All fuel containers will be transported in trucks in secondary containment (corrosion resistant totes or other spill basins).

Depending on meteorological conditions, the drying could require up to 24 hours of generator use and around 18.5 gallons of gasoline per day (37 gallons for two 7000iS generators).

Heating fuel for the project will be provided by propane. Propane is not regulated by the Aboveground Petroleum Storage Act (APSA) as it volatilizes when not under pressure. The propagation greenhouses and the Multi-Use Building will utilize propane heaters to manage climate during propagation and drying of the crop. The propagation greenhouses are expected to use between 25 to 50 gallons of propane per week (per greenhouse). In a typical year, propagation heating will only be needed in the spring (not anticipated for mid-season clones) for an average of eight (8) to 16 weeks. With all five (5) propagation greenhouses running, the average amount of propane used to heat propagation greenhouses will be 400-800 gallons of propane for one (1) season of regular propagation greenhouse use. Propane will be sourced from portable 100-pound bottles of propane (approx. 24 gallons each).

During harvest, the drying room in the Multi-Use Building will be carefully controlled. Propane heat will be used during this time to bring up the ambient temperature. Approximately 75 gallons of propane use per week is anticipated during harvest season. The staggered harvests mean that the project will harvest light deprivation during July and October (approx. six (6) weeks of drying) and the full term outdoor during November (another four (4) weeks of drying). The 10 weeks of drying means that the heaters in the drying room of the Multi-Use Building could burn up to 750 gallons of propane per season. The propane for the Multi-Use Building will be sourced from a 300-500 gallon propane tank located near the Multi-Use Building that is above ground and bolted to a concrete pad. This tank will be installed and filled two to three (2-3) times per season depending on final tank size decision by a licensed operator (Sequoia Gas or equivalent). In addition to space heating, the propane may also be used to heat water for the restrooms. The amount of propane that the Multi-Use Building will use is expected to decrease as the alternative energy system should accommodate most heating requirements.

2.14 Solid Waste

The solid waste produced by the project will be cultivation and employee generated. During project operations, cultivation related refuse will primarily consist of plastics used for packaging. Employee generated refuse will be non-recyclable plastic packaging and food waste. All solid waste will be collected in cans with lids that will be located inside of the Multi-Use Building. The project will locate wildlife proof garbage cans in the garden for onsite collection. Refuse will be removed weekly to the Eel River transfer station in Fortuna.

Cultivation related recyclables will primarily consist of recyclable plastic containers from nutrients, and cardboard packaging (depending on how the nutrient tea is packaged) as well as some amount of plastic over time from degraded greenhouse sheeting and tarps. The project will not use any cultivation materials that contain synthetic (e.g., plastic or nylon) netting, including photo- or biodegradable plastic netting All nutrient containers that are recyclable will be rinsed before they are put in the recycling collection can. The employee generated recyclables consisting of plastic containers, glass, aluminum, and cardboard/paper will be put in the recycling collection cans. Recyclables will be collected in cans with

lids and stored alongside the refuse cans inside of the Multi-Use Building. Recyclables will be removed weekly to the Eel River transfer station in Fortuna (with the refuse).

An additional component of cultivation waste produced by the project will be compostable green waste in the form of root balls, stems, leaves, and trim. This green waste will be processed onsite in a contained composting area that is expected to be located north of the proposed cultivation area adjacent to the project road (See Site Plan, Appendix A). The composting area will be approximately 900 sq. ft. (max) in size with an impermeable floor; it will have a roof and three sides or be tarped with straw wattles during rain events. The composting operation is not expected to exceed 500 cubic yards of materials at any one time; it is exempt from the SWRCB general order concerning composting operations (WQ 2015-0120-DWQ). The site is exempt from State of California regulations limiting and regulating composting operations because the project handles only 100% agricultural materials derived from an agricultural site with the end product returning to the soil onsite (14 CA ADC 17855). The project will cover plant materials with soil and a cover crop (and hay when necessary for erosion control) to facilitate breakdown of the woody structures.

Construction related waste will be removed for recycling (i.e., cardboard) or landfill (plastic packaging of greenhouse materials, caulking tubes, etc.) by the contractor. A portable chemical toilet and handwashing station will be provided for construction crew (rented and maintained by Eel River B&B or equivalent) for the duration of the construction period.

2.15 Wastewater

Like most rural areas in Humboldt County, the project will rely on a permitted septic system to manage wastewater that will be produced by the site. Wastewater from the project will come from ADA compliant restrooms and sinks in the large Multi-Use Building. Irrigation water will be applied to plants in the ground at the appropriate agronomic rate; no indoor or hydroponic systems are proposed. The project area is in the Upper Larabee Creek hydrologic unit (HU) and the Lower Eel River Planning Watershed. This HU is not identified by Humboldt County's Onsite Wastewater Treatment System (OWTS) Regulations and Technical Manual as an area of special concern (2017b). The project has had soil testing for septic siting completed in 2016. Several test pits revealed samples characterized as "Zone 2" soils. Soils in these zones are often readily permitted for conventional septic systems. The final septic siting and design will be completed during the building permitting stage. See Appendix E for a complete description of soils and for the results of the soil suitability analysis.

2.16 Security

The project's security plan consists of three (3) major components: physical barriers, cameras, and security lighting. The project will fence the perimeter of the cultivation areas with six (6) foot tall steel rodent proof fencing. The proposed garden entrances, like the existing garden, will have locked entrance gates. The access road and the spur roads to the garden areas (existing and proposed) have locked gates that will block uninvited vehicle access.

The project will place battery powered satellite security cameras to monitor the garden entrances, the entrances of the Multi-Use Building, and the access road. The Multi-Use Building entrances/exits will also have security lighting. These will be shielded exterior LED lights with low B.U.G. (backlight,

uplight, glare) with a color rating of 2500K (soft warm). There will not be overnight security or onsite housing.

3. Environmental Setting and Surrounding Land Uses

3.1 Topology and Hydrology

The project area is situated on a wide, low gradient topographic bench at an approximate elevation of 2,440 feet. The proposed cultivation area drains both to the southwest towards McMahon Creek and to the northeast towards seasonal depressional wetlands. The seasonal wetlands maintain standing water through May or June; a historic pond (perennial wetland) onsite can retain water year-round on normal to heavy rainfall years. Both the seasonal wetland and the pond appear to primarily receive rainwater runoff; there are several channelized inflows to both the seasonal wetland and pond.

The northernmost seasonal wetland is hydrologically disconnected from the pond by a berm; the pond drains to McMahon Creek, a Class I watercourse that flows southwest through the parcel, approximately 1,000 feet north of the proposed cultivation area.

Imagery for this area is available beginning in 1998 when the pond area appeared larger and more established, which may be an artifact of the time of year it was taken, or it may be that it has been slowing filling in with transported sediment and getting shallower over the years.

Northeast of the project parcel is the Charles Mountain area, with peaks averaging around 4,000 feet in elevation and sloping south towards the parcel and the Larabee Creek watershed. East of the project parcel approximately 1.8 miles is Six Rivers National Forest, and the Trinity County line is approximately 4.5 miles.

3.2 Land Use

The project area has been used historically and currently to graze livestock. The project parcel is currently bound by the Williamson Act, a land conservation contract that limits development and use to approved agricultural uses. The local authority to approve or deny development and use on land bound by the Williamson Act is the Williamson Act Committee of Humboldt County (See Agriculture and Forest Resources, 4.2, for more information).

When viewing historic imagery for the project area, it appears there have been little to no changes as captured by satellite imagery (1993 to 2016), with the (former) barn at Sherman Flat being the only structure visible. This barn burned down in 2019 and was located on a small rise, approximately 325 feet southeast of the pond at an elevation of 2,480 feet.

Over the local region (within 10 square miles) historic imagery is of poor quality until 2005, when some potential cannabis cultivation activity maybe started west of Alderpoint Road and the town of Blocksburg (south of the parcel boundary approximately 2.5 air miles). By 2009, this region is populated my numerous cannabis cultivation sites. By 2014, the same area has numerous hoop houses visible and evidence of cultivation.

3.3 Vegetation

The project site is within the USDA Ecoregion Section M261B: Sierran Forest - Alpine Meadows Province/ Northern California Coast Ranges Section (CALVEG 2004). The survey area lies within a section of open, prairie habitat within a larger landscape mosaic of Bald Hills Prairie, Mixed Evergreen

Forest, and Oregon Oak Woodland (Holland 1986). This prairie is dominated by a mix of native and nonnative annual and perennial grasses and forbs. This herbaceous vegetation has been highly manipulated by grazing practices over the last 100 years. Some common species include hedgehog dogtail grass (Cynosurus echinatus), sweet vernal grass (Anthoxanthum odoratum), blue flax (Linum bienne), wild oat (Avena barbata), American bird's foot trefoil (trifolium dubium), brome fescue (Festuca bromoides), silvery hairgrass (Aira caryophyllea), California oatgrass (Danthonia californica), and blue wild rye (Elymus glaucus).

The depressional seasonal wetland on the southeast side of the survey area is vegetated by an assemblage of hydrophytic vegetation. Many common perennial wetland species are present such as pennyroyal (Mentha pulegium, OBL), green sheathed sedge (Carex feta, FACW), spikerush (Eleocharis macrostachya, Not Listed), and rushes (Juncus patens FACW, Juncus c.f. balticus, FACW). However, also present were some annual plant species typically associated with what are referred to as 'vernal pool' ecosystems, especially in other regions of California (such as the Central Valley). These include toothed downingia (Downingia cuspisdata, OBL), smooth lasthenia (Lasthenia glaberrima, OBL), and Baker's navarretia leucocephala ssp. bakeri, OBL). These three species are uncommon in Humboldt County and Baker's navarretia is a special status species (CNPS 1B.1).

The pond on the northeast side of the study area was vegetated by rings of hydrophytic vegetation corresponding to frequency of inundation along an elevation gradient, including pacific rush (Juncus effuses ssp. pacificus, FACW), cattail, (Typha c.f. latifolia, OBL), spikerush (Eleocharis macrostachya, Not Listed), and many-fruited bulrush (Scirpus microcarpus, OBL).

The adjacent oak woodlands are composed of approximately 80% Oregon white oak (Quercus garryana), with California black oak (Quercus kelloggii), Douglas-fir (Pseudotsuga menziesii), madrone (Arbutus menziesii), and bay (Umbellularia californica) also present.

4. Environmental Checklist and Explanatory Notes

This project includes impacts that are identified, as indicated by the checklists on the following pages, as having 'no impact,' a 'less than significant impact,' and a 'less than significant impact with mitigation incorporated.' None of the environmental factors analyzed in this document, as summarized in the checklist below, have been determined to have 'potentially significant impacts.'

Aesthetics	 Agriculture and Forestry Resources 	Air Quality
Biological Resources	Cultural Resources	Energy
Geology/ Soils	 Greenhouse Gas Emissions 	 Hazards & Hazardous Materials
 Hydrology / Water Quality 	□ Land Use / Planning	Mineral Resources
□ Noise	D Population / Housing	Public Services
	□ Transportation	 Tribal Cultural Resources
 Utilities / Service Systems 		 Mandatory Findings of Significance

Determination

On the basis of this initial evaluation:

- I find that the proposed project COULD NOT have a significant effect on the environment, and a NEGATIVE DECLARATION will be prepared.
- I find that, although the proposed project could have a significant effect on the environment, there will not be a significant effect in this case because mitigation measures have been identified to reduce the impacts to less-than-significant levels. A Mitigated Negative Declaration will be prepared.

I find that the proposed project MAY have a significant effect on the environment and an Environmental Impact Report is required.

- I find that the proposed project MAY have a "potentially significant impact" or "potentially significant unless mitigated" impact on the environment, but at least one effect: (1) has been adequately analyzed in an earlier document pursuant to applicable legal standards, and (2) has been addressed by mitigation measures based on the earlier analysis as described on attached sheets. An Environmental Impact Report is required, but it must analyze only the effects that remain to be addressed.
- I find that although the proposed project could have a significant effect on the environment, because all potentially significant effects (a) have been analyzed adequately in an earlier EIR or NEGATIVE DECLARATION pursuant to applicable standards, and (b) have been avoided or

mitigated pursuant to that earlier EIR or NEGATIVE DECLARATION, including revisions or mitigation measures that are imposed upon the proposed project, nothing further is required.

Signature

Date

Printed Name

For

4.1 AESTHETICS

Issues and Supporting Information	Potentially Significant Impact	Less Than Significant with Mitigation Incorporated	Less Than Significant Impact	No Impact
Would the Project:				
a) Have a substantial adverse effect on a scenic vista?				X
b) Substantially damage scenic resources, including, but not limited to, trees, rock outcroppings, and historic buildings within a state scenic highway?				Х
c) In non-urbanized areas, substantially degrade the existing visual character or quality of public views of the site and its surroundings? (Public views are those that are experienced from publicly accessible vantage point). If the project is in an urbanized area, would the project conflict with applicable zoning and other regulations governing scenic quality?				X
d) Create a new source of substantial light or glare which would adversely affect day or nighttime views in the area?				х

Regulatory Setting

State

California Scenic Highway Program (Senate Bill 1467)

CDFA CalCannabis Cultivation and Licensing Regulations, Cal. Code Regs. tit.3, § 8000 et seq.

• 8304(c); § 8304(g)

Local

Humboldt County General Plan (Oct 2017; chapter 10; section 7)

The Humboldt County General Plan, adopted October 2017, identifies five (5) highways in Humboldt County that are considered eligible for official designation by the California State Scenic Highway Program:

- Route 36 from Route 101 near Fortuna to the Trinity County line
- Route 96 from Route 299 at Willow Creek north to Siskiyou County
- Route 101 for its entire length in Humboldt County
- Route 254 in the Avenue of the Giants Community Plan Area
- Route 299 from Arcata to Willow Creek

The Plan describes a General Plan Scenic Highway Roadway Map that is to be prepared and adopted. Until the map is adopted, the county intends to consider the above listed highways to be scenic highways and afforded Scenic Highway Protection (SR-P1, SR-P3) as described in the General Plan's Scenic Highway Standards (SR-S2). The key feature of which is a 200-foot visual buffer that defines the extent of the protected scenic zone.

Humboldt County CMMLUO ord. 2559

55.4.11 Performance Standards for all CMMLUO Cultivation and Processing Operations *Performance Standards for Mixed-Light Cultivation*

- v) Those cultivators using artificial lighting for mixed-light cultivation shall shield greenhouses so that little to no light escapes. Light shall not escape at a level that is visible from neighboring properties between sunset and sunrise.
- w) The light source should comply with the International Dark Sky Association standards for Lighting Zone 0 and Lighting Zone 1, and be designed to regulate light spillage onto neighboring properties resulting from backlight, uplight, or glare (BUG).

Existing Conditions

The project area is characterized by open range lands punctuated by infrequent residential and agricultural buildings (single family residences often with adjacent greenhouses and/or barns). The project parcel is located approximately 3.2 miles away from a public road (Alderpoint Road) on private ranch land. The project development is located approximately 1.8 miles from the boundary of the Six Rivers National Forest.

Analysis of Potential Impacts

The project proposes to add 300,348 sq. ft. of new cultivation and facility/storage space to the existing 21,412 sq. ft. of garden, propagation greenhouse, and storage that is already built. Of this new development, 7,200 sq. ft. is a rebuild of a burned down barn and all six (6) acres will be planted in the ground (Table 1); three (3) acres will be full sun and three (3) acres will be light deprivation. The light deprivation garden will also be planted in the ground. The light deprivation structures will have a removable tarp system that will be pulled over pvc hoops for light deprivation. All propagation greenhouses will have black out tarps and to prevent light leakage. The project will add LED security lighting to the doorways of the Multi-Use Building. At this time, the construction plans for the Multi-Use Building describe three (3) roll up doors (Appendix D). Two (2) of which would be oriented toward the west and the other toward the south (specific design is subject to change pending final building permit).

Because aesthetics is inherently subjective, one (1) appropriate method of qualifying the impact is by considering whether the additional greenhouses, light deprivation structures, outdoor gardens, and Multi-Use Building will impact a significant number of people and to what degree.

According to the US Census Data from 2010, the Blocksburg area (Zip code 95514) was home to a total of 254 people counted over a total of 102 square miles. Those numbers describe an area with approximately 2.5 people per square mile or five (5) people per two (2) square miles. A review of aerial imagery suggests that there is a concentration of residential building around the town of Blocksburg and the primary access road, Alderpoint Road. Apart from another cannabis project (APN 217-212-006; also owned by project proponents), there are no other structures in the immediate vicinity of the project. The

nearest structure is a residence off of Alderpoint Road (APN 217-214-010; old APN:217-214-002) with which the project shares access to Alderpoint Road. This residence is 1.5 miles west, southwest of the project.

Discussion of Significance

a) No Impact. While there are no designated scenic vistas at or near the project site, the area is considered scenic as the nature of the valley is open agricultural fields with residential and agricultural buildings. By reference, this document hereby incorporates the conclusions made by the Humboldt County's Draft Commercial Cannabis EIR, in which the county concludes that "improvements to existing cannabis operations and new cannabis operations permitted under the proposed ordinance [no. 2599] would be visually consistent with the existing rural and agricultural character of the County" (Impact 3.1-2). The addition of greenhouses to the landscape for cannabis is not visually different from adding, for example, greenhouses for flowers or trees. Because cannabis operations are aesthetically not substantially different in appearance from other agricultural operations, the proposed project will have no impact on scenic vistas.

b) No Impact. Highway 36, from its intersection with Highway 101 in Humboldt County to its intersection with Highway 3 in Trinity County, is an eligible scenic highway. The county of Humboldt has a stated goal to map and preserve scenic highways. The project can be accessed via Highway 101 or Highway 36, but not directly; access to each route requires substantial travel (miles) on Alderpoint Road. The proposed project will have no impact on scenic resources within a state scenic highway.

c) No Impact. The project will not substantially degrade the existing visual character or quality of public views of the site and its surroundings. As described above, the project development is situated over three (3) miles from a public road and will be clustered in the center of a large (>1,000 acre) parcel, which is part of a privately owned 7,000 acre ranch. The ranch area itself is beholden to the basic provisions of the Williamson Act and cannot be developed in ways that impede or conflict with the primary use of the land – agriculture. Therefore, the projected increase in public views effectively remains at zero.

d) No Impact. The project will not create a new source of substantial light or glare that would adversely affect day or nighttime views in the area. The project, as proposed, will comply with the International Dark Sky Standards for lighting. For Lighting Zones 0 and 1, no uplighting (lighting above 90°) is allowed, so all fixtures will be fully shielded (bulb is contained fully within the bell/cover). The project proposes to add shielded LED down lighting with a warm color rating (approx. 2500K) and a low BUG (backlight, up light, glare) rating. The lighting will be placed above the entrances/exists and roll up doors on the Multi-Use Building and will be for security purposes only. The Dark Sky standards also propose a limit to the total amount of lumens that can be installed at a new project. Using the hardscape method of calculating lumens (1.25 lumens per sq. ft.), the project is limited to approximately 9,800 lumens (Zone 1 allowance) at the site (Table B, p24; Dark Sky International, 2011). The project will have a total of five (5) propagation greenhouses that will use supplementary lighting during part of the year. To ensure that these greenhouses are not a significant new source of light or glare, and to comply with the Humboldt County CMMLUO (ord. 2559), the project will employ manually drawn and secured black out tarps to prevent light escape whenever supplemental lighting is used. The project will not add lighting on roads or

gates. Therefore, while the project will add lighting to the area, the additional lighting will be less than significant. The project lighting will have no impact on day or nighttime views in the area.

Cumulative Impacts

The overall impacts to aesthetics of the region will be less than significant as the project has no nearby neighbors and is not visible from any public road. The project lighting will conform to International Dark Sky standards for Zones 0 and 1 and will not have a cumulative impact on local or regional aesthetics.

4.2 AGRICULTURE AND FOREST RESOURCES

Issues and Supporting Information	Potentially Significant Impact	Less Than Significant with Mitigation Incorporated	Less Than Significant Impact	No Impact
Would the Project:				
a) Convert Prime Farmland, Unique Farmland, or Farmland of Statewide Importance (Farmland), as shown on the maps prepared pursuant to the Farmland Mapping and Monitoring Program of the California Resources Agency, to non-agricultural use?				X
b) Conflict with existing zoning for agricultural use, or a Williamson Act contract?				Х
c) Conflict with existing zoning for, or cause rezoning of, forest land (as defined in Public Resources Code section 12220(g), timberland (as defined by PRC section 4526), or timberland zoned Timberland Production (as defined by Government Code section 51104(g))?				Х
d) Result in the loss of forest land or conversion of forest land to non-forest use?				Х
e) Involve other changes in the existing environment which, due to their location or nature, could result in conversion of Farmland, to non- agricultural use or conversion of forestland to non- forest use?				X

Regulatory Setting

State

California Land Conservation Act, 1965 (Williamson Act)

Overseen by the California Department of Conservation, the Williamson Act's basic premise and goal is the conservation of open space and preservation of agricultural land use. In return for contractual restriction on use and development, California landowners receive a reduced tax assessment on their land. The County of Humboldt's Williamson Act Committee implements the Act at the local level. The Williamson Act Committee reviews enrollment, acreage minimums and determines compatible uses among other things.

California Health and Safety Code Sec 11362.777(a) and Business and Professional Code Sec 26067(a) According to the Humboldt County's Draft Commercial Cannabis EIR, the amendments to the California State Code define medical and adult-use cannabis as agricultural products.

Local

Humboldt County Zoning Regulations (Section 314-7.2 and 314-43.1.6), Dec 2019 (through ordinance 2637).

Humboldt County defines (AG) Agriculture General as areas in which agriculture is the desirable predominant use and rural residential uses are secondary. In the Zoning Regulations, the principle permitted use is agriculture with variations permitted with a special use permit

- 43.1.3 Permitted Agricultural Accessory Uses. The following accessory uses shall be permitted in the
- (AE) Agricultural Exclusive, (AG) Agriculture General, and (TPZ) Timber Production zones:
 - 43.1.3.2 Greenhouses

Greenhouses which do not result in lot coverage exceeding five (5) acres on lots 20 acres or larger in size, or exceeding 25% of the lot coverage for lots less than 20 acres in size, either individually or collectively, with or without a perimeter foundation, and without an improved floor or footpath which will preclude the agricultural use of the underlying soil. Greenhouses with an improved floor or footpath which will preclude the agricultural use of the underlying soil shall not be located on prime agricultural soils, but may be located on non-prime agricultural soils with a special permit. Concrete, asphalt, and similarly constructed footpaths are permitted within a greenhouse located on non-prime agricultural soils, and may be permitted on prime agricultural soils with a Special Permit.

43.1.3.10 Other Necessary and Customary Uses.

Accessory uses and structures in addition to those identified above, which are necessary and customarily associated with, and are appropriate, incidental, and subordinate to agricultural activity as determined by the Planning Director. Buildings or structures, which result in lot coverage exceeding 5 acres on lots 20 acres or larger, or exceeding 25% lot coverage on lots less than 20 acres, either individually or collectively, shall not be permitted as agricultural accessory structures and shall only be permitted with a Special Permit

Humboldt County General Plan (Oct 2017;part2, chapter 4; section 4.4-4.5)

In the County's General Plan, Land Use Element, the applicable Policies and Goals apply:

- AG-G1. Agricultural Production. Economically viable agricultural operations contributing to the growth and stability of the economy and a strong market demand for agricultural lands dedicated to agricultural production.
- AG-G2. Preservation of Agricultural Lands. Agricultural land preserved to the maximum extent possible for continued agricultural use in parcel sizes that support economically feasible agricultural operations.

Humboldt County Commercial Medical Marijuana Land Use Ordinance (CMMLUO) no.2559 (1.0)

In the County Cannabis Ordinance no. 2559, Prime Agricultural Soils mean "all lands which qualify for rating as Class I or Class II in the Soil Conservation Service land use capability classifications or qualify for rating 80 through 100 in the Storie Index Rating. Additionally, where determined through site-specific fieldwork prepared by a qualified professional, soils meeting these characteristics may be recognized as prime."

In the Ordinance (no. 2559), Humboldt County explicitly regulates cultivation amounts per parcel in terms of the amount of Prime Agricultural Soils – referring to an overriding "20% prime soil cap" throughout the document.

• The cultivation area shall be located on the Prime Agricultural Soils on the parcel and no more than 20% of the area of Prime Agricultural Soils on the parcel may be permitted for commercial medical marijuana cultivation.

Existing Conditions

The project is located in rural Humboldt County in an area characterized by a mosaic of Bald Hills Prairie, Mixed Evergreen Forest, and Oregon Oak Woodland (Holland 1986). The project parcel's general land use designation is 'AG,' Agricultural Grazing, and is zoned for both agriculture exclusive (AE-B-5(160)) and timber harvesting (TPZ). There are strips of TPZ zones that generally follow watercourses with a larger area of TPZ in the lower west, southwest portion of the project parcel.

The tree composition on the project parcel consists of Oregon White Oak and Doug Fir/mixed evergreen and California Bay; the forested stands appear to have experienced infrequent logging, with the last Timber Harvest Plan dated in 1998 (THP 1-98-134-HUM). The landowner may pursue timber harvest activities on the larger ranch at their discretion and the activities are not expected to interfere significantly with the project for several reasons; one: the main access road meets Humboldt County Category four (4) road standards with adequate visibility and frequency of pull outs (Appendix F), two: as evidenced by the permitted preexisting cultivation operation run on the property by the project proponents, it is clear the project proponents have established a collaborative relationship with the landowner. Future timber harvests will be discussed to maintain mutual trust and ensure safety of all parties. Measures may include truck traffic communication and potential dust mitigation strategies to maintain plant health.

The entirety of the property, including the project parcels, is dedicated to preserving the historic and current use of the property through enrollment in the Williamson Act. The property is currently obligated to uphold a Class B land preserve contract. According to Humboldt County's Revised Guidelines for Agricultural Preserves (Resolution No.16-144; 2016a), there are four (4) different classifications (A through D). A Class B preserve is a "Grazing Land Preserve and Contract" that is primarily composed of NON-Prime agricultural land. Regardless of classification, the general provisions clearly state that "the majority of the land area of any property under contract must be devoted to agricultural pursuits consistent with the purpose of the preserve in which the property is located" (F(4)).

The project proposes to fulfill the Williamson Act commitment and maintain the land as a grazing land preserve, while also pursuing commercial cannabis production. As described in the Humboldt County Mitigated Negative Declaration for the CMMLUO (2015a), "discretionary permitting will also be subject to review and consideration by the Williamson Act committee" (p.9). On November 5, 2019, the Williamson Act Committee heard this project to review for consistency with the Class B assignment attached to the property (Appendix J). The Committee allowed for supplemental activities pertaining to cannabis uses as long as it doesn't impede on the current designated use of grazing.

Analysis of Potential Impacts

The proposed expansion of the cannabis operation on the project parcels includes an additional six (6) acres of cannabis cultivation to the existing 16,800 sq. ft. already in place for a total of 278,160 sq. ft., or 6.39 acres of cultivation. Per the Humboldt County Commercial Medical Marijuana Land Use Ordinance (CMMLUO) No. 2559, new cultivation must be located on Prime Agricultural Soils and the total cultivation area must not occupy more than 20% of the total Prime Agriculture Soils on the property. The project employed Lindberg Geologic Consulting to conduct an onsite soil review and sampling of the project area. Accordingly, the findings, which are described in detail in the 2016 Engineering-Geologic Review: Prime Soil Classification letter (Appendix E), describe the conclusions by the geologist that the

site soils are Grade 1 (excellent) soils that should qualify as prime agricultural soils for the purposes of the Humboldt County Cannabis Cultivation Ordinance. The letter describes the apparent extent of the prime soils as an area, across the Sherman flat prairie pastureland area, of approximately 40 acres (1,742,400 sq. ft). Therefore 20% of the Prime Ag soils, and the maximum total available area for cannabis cultivation, would be eight (8) acres (348,480 sq. ft). The project will cultivate a maximum of 6.39 acres (278,160 sq. ft.), or around 16% of available Prime Ag Soils; the project complies with the Humboldt County CMMLUO (No. 2559).

Discussion of Significance

a) No Impact. All new cultivation, six (6) acres of cannabis cultivation, will occur on Prime Agricultural soils (Figures 2 & 3, Appendix A). All plants, new and existing, will be planting in the ground. The propagation greenhouse floors will remain dirt and be covered with permeable landscape fabric (mats) to limit dust and provide a clean and stable work surface. The project will harden the delineated prime agricultural soil in one place; the project will pour a concrete pad for the proposed 1,000,000 gallon rainwater catchment tank. The tank will occupy an area of approximately 21,904 sq. ft. This area will be graded to some degree to achieve a level pad for the concrete slab; the grading is expected to be minimal as the area, typical of prime agricultural soils, has a low slope. While there will be some hardening of prime ag soils, the prime soil that is present on the parcels will not be removed off-site and the structure (water tank) is specifically to support the proposed agriculture. As cannabis is considered an agricultural product by the State of California and the County of Humboldt; the project will have **no impact** on Prime Farmland.

b) No Impact. The land use designation of the project parcel is AG (Agriculture Grazing), the present zoning is Agricultural Exclusive (AE) with a minimum building site area of 160 acres (B-5(160)), and combining with Timberland Production Zones (TPZ). According to the current Humboldt County General Plan (2017), the allowable uses of AG designated and AE zoned areas include general agriculture and intensive agriculture. Because the county and state recognize cannabis as an agricultural project, the construction of greenhouse and support facilities does not conflict with existing zoning which supports agricultural activities as the primary use of AG/AE land.

The AG land use designation limits total development of accessory structures by a percentage of the total lot coverage to less than five (5) acres on lots 20 acres or larger. The project proposed to put all flowering plants in the ground; therefore, the accessory development will include five (5) propagation greenhouses, the project Multi-Use Building, a rainwater catchment tank, a generator shed, and two (2) storage containers. These accessory structures will contribute approximately 37,136 sq. ft. or 0.85 acres of lot coverage. This is less than one (1) percent (1%) of the total APN acreage, measured (Hum GIs) as 1,230 acres total. This percentage complies with the total lot coverage limitation as set by the County of Humboldt Zoning Regulations (43.1.3.10).

The project is beholden to a Williamson Act contract. The Williamson Act Committee of Humboldt County found the proposed project to be a compatible use provided that the cattle ranching will not be significantly impacted by the proposed project (project was reviewed by the Committee on November 5, 2019; Appendix J). The project will have **No Impact** on zoning for agricultural use or conflict with a Williamson Act contract.

c, d) No Impact. The project will have no impact on forest land (as defined in Public Resources Code section 12220(g), or timberland (as defined by PRC section 4526); it will not conflict with existing zoning for, or cause rezoning of, forest land timberland or timberland zoned Timberland Production (as defined by Government Code section 51104(g)). No trees will be removed as a result of this project. All development will take place on open meadow areas (Figures 2 & 3). All roads are existing.

e) No Impact. The project will not involve other changes in the Existing Conditions that, due to their location or nature, could result in conversion of Farmland to non-agricultural use or conversion of forestland to non-forest use. The changes to the environment are limited to those additions of accessory structures and components as described in the project description. The changes will not cause conversion of land use to uses other than currently designated.

Cumulative Impacts

This project brings legal agricultural employment to an area that currently sees intermittent logging projects, ranching, and cannabis cultivation. The project is aligned with Humboldt County's zoning regulations. This agricultural employment will make permanent improvements to existing roads (improving watercourse crossings and adding gravel and wider gated access to an existing road) that will provide enhanced watershed, soil and air quality protection. This project will preserve identified prime ag soils by avoiding grading for greenhouses; the project will plant directly in the ground. The project will not have a significant cumulative impact on Agricultural and Forest Resources.

4.3 AIR QUALITY

Issues and Supporting Information Would the Project:	Potentially Significant Impact	Less Than Significant with Mitigation Incorporated	Less Than Significant Impact	No Impact
a) Conflict with or obstruct implementation of the			87	
applicable air quality plan?			X	
b) Result in a cumulatively considerable net increase of any criteria pollutant for which the project region is non- attainment under an applicable federal or state ambient air quality standard?			X	
c) Expose sensitive receptors to substantial pollutant concentrations?				X
d) Result in other emissions (such as those leading to odors adversely affecting a substantial number of people?				X

Regulatory Setting

<u>Federal</u>

Environmental Protection Agency (EPA)

Authorized by the Clean Air Act (1990), the EPA's Office of Air Quality Planning and Standards (OAQPS) sets and works to monitor and attain the National Ambient Air Quality Standards (NAAQS). Currently, there are six principal pollutants that are known to cause harm to personal health, environmental health, and cause property damage: ozone, particulate matter, carbon monoxide, lead, sulfur dioxide, and nitrogen dioxide.

State

California Air Resources Board (CARB)

CARB is responsible for implementing the California Clean Air Act (1988) by establishing standards for California (CA ambient air quality standards (CAAQS)) and establishing authority to local air districts.

CDFA CalCannabis Cultivation and Licensing Regulations, Cal. Code Regs. tit.3, § 8000 et seq. • § 8102(s); § 8304(e); § 8305; § 8306

Tanner Air Toxics Act & Air Toxics Hot Spots Information and Assessment Act (AB 1807 & 2588, 1987) AB1807 provides a pathway for CARB to evaluate and determine the toxicity of a substance. Designated substances are known as TACs, toxic air contaminants. CARB is tasked with designating safety thresholds and control measure(s) for the sources that emit particular TACs. Particulate Matter (PM) from diesel engines has been designated a TAC.

AB2588, the Hot Spots Act, mandates that sites that emit toxic substances above a specific threshold prepare a risk assessment, notify the public, and implement risk reduction actions.

California Air Pollution Control Officers Association (CAPCOA): Health Risk Assessments for Proposed Land Use Projects -Guidance Document, 2009.

- Source A source is referred to as the locality where toxic emissions originate and are released into the atmosphere. Sources of emissions are categorized into groups such as point source (e.g., refinery) or line source (e.g., roadway).
- This document identifies several pollution line sources:
 - o Freeways
 - Urban roads with traffic >100,000 vehicles/day
 - Rural roads with traffic >50,000 vehicles/day
- This document identifies several pollution point sources:
 - Distribution Centers with > 100 trucks/day or >40 trucks/day with transport refrigeration units.

Regional

North Coast Unified Air Quality Management District (NCAQMD)

Under authority provided by the CCAA and CARB, the NCAQMD is responsible for planning and meeting the national and state level air quality standards (CAAQS). The NCAQMD evaluates and regulates potential air quality pollutants through the permitting process and reviews CEQA documents as a responsible agency (submitting comments and suggestions to the lead agency on the analysis of Air Quality impacts).

The NCAQMD recommends that lead agencies evaluate significance thresholds for new sources and toxics in terms of the Best Available Control Technology (BACT) as defined in:

- NCUAQMD Rule 110 New Source Review (NSR) And Prevention of Significant Deterioration (PSD)
- Health Risk Assessments for Proposed Land Use Projects guidance prepared by the California Air Pollution Control Officers Association.

The only standard (CAAQS) currently listed as non-attainment in the North Coast Air Basin is the state standard for particulate matter under 10 microns in size, PM-10.

- Draft attainment plan for PM-10 in the NCAB (1995)
- NCUAQMD Rule 104 Prohibitions (resolution 2015-9)
 - Particulate Matter (section C)
 - Fugitive Dust (Section D).
 - a) Covering open bodied trucks when used for transporting materials likely to give rise to airborne dust.
 - b) Installation and use of hoods, fans, and fabric filters to enclose and vent the handling of dusty materials. Containment methods can be employed during sandblasting and other similar operations.
 - c) Conduct agricultural practices in such a manner as to minimize the creation of airborne dust.
 - d) The use of water or chemicals for control of dust in the demolition of existing buildings or structures, construction operations, the grading of roads or the clearing of land.
 - e) The application of asphalt, oil, water or suitable chemicals on dirt roads, materials stockpiles, and other surfaces which can give rise to airborne dusts.
 - f) The paving of roadways and their maintenance in a clean condition.
 - g) The prompt removal of earth or other track out material from paved streets onto which earth or other material

Existing Conditions

The project site is located in Humboldt County, which lies within the North Coast Air Basin (NCAB) and is managed by the North Coast unified Air Quality Management District. According to the NCUAQMD's website, while the NCAB has not exceeded the National air quality standards for the last five (5) years (NAAQS), the PM10 levels in the area continue to exceed the California State standards (CAAQS). Specifically, NCUAQMD website describes the primary sources of particulate matter in the Eureka area to be on-road vehicles (engine exhaust and dust from paved and unpaved roads), open burning of vegetation (both residential and commercial), residential wood stoves, and stationary industrial sources (factories). Of these, fugitive dust emissions from vehicle traffic on unpaved roads is considered the primary source of PM-10 emissions in the wider Humboldt County area.

Currently, the project proponents have a 16,800 sq. ft. full term outdoor garden on the project parcel and a propagation greenhouse that is used once a year to get clones ready for outdoor planting. This propagation greenhouse is powered (fans and lights) by a Honda EU3000iS portable generator for approximately four to six (4-6) weeks a year. Several miles from the existing garden and past Sherman Flat (proposed project expansion area), there is another existing cultivation that consist of full term outdoor and light deprivation (pending) acreage (PLN 10812-CUP).

Analysis of Potential Significance

There are components of this proposed cannabis project that could impact air quality, both in the construction and the operations phases of the project; these are discussed below.

The potential for greenhouse gas contributions from construction and operation related activities is addressed in the Greenhouse Gasses section of this document.

Construction Phase

Project construction will include delivery and use of construction materials/machinery/equipment and travel of construction employees. To complete the project as proposed, the project will use a backhoe, excavator, compactor, concrete trucks, dump truck, water truck, and power tools to complete the construction phases of the project. Construction components that require power (power tools) will utilize a contractor provided generator. The project construction will not exceed average daytime working hours and will utilize no lighting. The construction details described in the Project Description are summarized below:

Phase I

Part One (earthmoving)

Estimated Time for Completion = 2 weeks

Grading for rainwater catchment pond Rocking of main access road and spurs Grading/compacting for Multi-Use Building slab foundation Trenching for septic system Trenching for alternative power system Part Two (construction & finish work)

Estimated Time for Completion = 9 weeks Irrigation system development Slab for multi-use building Construction of multi-use building Septic tank installation Propane tank installation Propagation greenhouse installation All electrical and plumbing connections

Phase II

Part One (earthmoving) None Part Two (construction & finish work) Estimated Time for Completion = 2 weeks Propagation greenhouse installation Construction of light deprivation infrastructure Irrigation system development

<u>Phase III</u> **Part One** (earthmoving) *Estimated Time for Completion* = 1 week Grading/compacting for rainwater catchment tank

Part Two (construction & finish work) Estimated Time for Completion = 2 weeks Alternative power system installation Installation of gasifier Slab for rainwater catchment tank Installation of rainwater catchment tank

Phase IV - no construction

The increased construction traffic for the project is a short term increase. The project expects to have, on average, five (5) construction employees on site at any one time. During the earth moving phase(s), Phase I Part One and Phase II Part One, the employees will operate large trucks and earth moving equipment (see Greenhouse Gas Emissions, Table 20) intermittently throughout the day and will not idle engines. The earth moving component of the project is anticipated to be minimal as the parcel has low slopes (under 15%). The project expects that all grading will be under 50 cubic yards for all components outside of the amounts proposed rainwater catchment pond. The pond will have a cut/fill of 6385/6382 cubic yards. The project expects to limit the large equipment use to approximately three (3) weeks total. All proposed project construction, including earth moving, is expected to be completed in 16 weeks.

Two (2) categories of air pollutants could result from the construction phase of this project: emissions, including odors from vehicles and fugitive dust.

• Emissions

Emissions from passenger vehicles moving construction employees to the site (five (5) onsite each day), equipment, trucks used for transporting materials, as well as excavation and construction activates within the project site that burn petroleum products will have a short term impact on air quality. Their use will be temporary or sporadic and will not have a significant effect on air quality. See Greenhouse Gasses section for more detail regarding construction activities and related fuel burning emissions.

• Fugitive Dust

The other pollutant of concern is fugitive dust. In compliance with the North Coast Unified Air Quality Management District (NCUAQMD) Rule 104, Section C, the project will use a water truck to spray road and land surfaces as they are graded and after grading as needed to control for fugitive dust. The water truck will be filled with water from the project well. The roads will be rocked before other construction begins as the first step in reducing airborne particulate. The rock will come from local suppliers. In its current state, the access road and spur are partially graveled. The project proponents estimate that approximately one mile of gravel (from one (1) inch to three (3) inches deep) is needed to completely gravel the access road and spur. By this estimate, the total project will add between 250 and 750 tons of gravel. The gravel will be delivered to the site in dump trucks with trips ranging from 12 to 36 truckloads.

The roads traveled by equipment will be sprayed between one to three (1-3) times a day depending on meteorological conditions (i.e.: fog, rain, high temperatures, etc.). Stockpiles will be sprayed 15 minutes before anticipated use and covered when not in use, and if conditions are windy. The water trucks will also spray any grading sites, dry spoils piles, and gravel piles during the grading stage that may contribute fugitive dust. All trucks carrying materials (gravel) through the project site will be covered or sprayed with water to avoid materials becoming airborne. The project will employ BMPs to limit the tracking out of soil onto graveled roads and protect work sites from wind erosion on windy days by selecting protected work sites or limiting work. Compliance with the NCUAQMD Rule and observation of Construction BMPs reduces the risk of fugitive dust pollution to Less than Significant.

• Odor

Odor from diesel fuel burning construction equipment is known to adversely affect some sensitive receptors. This project proposes three (3) weeks to complete all earthwork for the project. The nearest residential development is the residence that is located at the intersection of the un-named access road and Alderpoint Road; the residence is approximately 1.5 miles southwest of the project area.

The United States Environmental Protection Agency (EPA) (AP42, Ch13, 3.2-2, 1995) has determined that at an average wind speed of 10 m.p.h. most larger particles (30 to 100 μ m in size) generally settles out of the atmosphere within 300 feet of the source, with larger particles traveling less distance and smaller particles traveling a longer distance. The unburned particles of diesel fuel, the diesel PM, and those most associated with the fuel's odor are composed of larger particles that would behave as described above. Because the closest neighbor is over 1.5 miles away and because the nature of the construction for this project is short term (three (3) weeks for earthmoving) and temporary, the odor of the diesel fuel burring equipment would not have a significant impact on sensitive receptors.

Operation Phase

Emissions

The project will not be incinerating waste. During project operations, vegetative waste, including biochar from the gasifier, will be composted on site; solid waste will be hauled to the Recology Eel River Transfer Station in Fortuna.

During the initial phases of the project, the project will use gasoline powered generators ((1) Honda EU3000iS and (up to 2) Honda EU7000iS) as a primary power source for both propagation greenhouse fans and lighting as well as drying fans and dehumidifiers. In the event that the alternative energy system is not capable of supporting propagation and/or drying during Phase III, Phase III may also employ generators for power (Greenhouse Gas Emissions analysis, Section 4.8, assumes worst case scenario of generators use for all Phase III operations).

During build out of the project (Phase II/III), where all 6 acres and 16,800 sq.ft are planted, generators will run propagation greenhouses for approximately 8-16 weeks. The maximum potential gasoline consumption during this time is estimated to be 196 gallons of gasoline per season. Generator support for product drying during a full build out season is estimated to take a maximum of 6.5 weeks and burn 1,680 gallons of gasoline.

By Phase IV, the project anticipates that the alternative energy system is performing such that the project will be able to discontinue petroleum fuel based generator use. The project will use a gasifier, a wood burning, carbon neutral generator, to make up seasonal shortfalls in solar electrical production (extended cloud cover). The EPA identifies gasifiers as carbon neutral based on the biological process of sequestration, in which plants absorb CO2 from the atmosphere as they live and grow. When the plant decays, or is harvested and burned, the CO2 is released back into the atmosphere (EPA, 2018c). Biomass emissions are also sometimes described as 'recycled' CO2 versus the 'new' CO2 emission from the burning of fossil fuels.

The gasoline burned by generators during Phase IV is zero (0) gallons.

These amounts of fuel burned from generator use, as it represents the total gallons burned over the life of the project, do not constitute a significant source of emissions. See Greenhouse Gas Emissions, section 4.8, for more details.

The NCUAQMD's Rule 110 (2010) describes those sources that require evaluation and permitting. The purpose of Rule 110 is to "provide for no net increase in emissions, pursuant to Section 40918 of the H&SC, from new or modified stationary sources which emit, or have the potential to emit, 25 tons per year or more of any non-attainment pollutant or its precursors." The maximum combined tons of carbon dioxide that the onsite generators will produce in one year (Phase II) is 16.73 MT (Table 25, Section 4.8). The project will use gas powered generators that are under 50HP. These types of generators are not considered significant sources and do not currently require permitting by the NCUAQMD; the amount of pollutant produced is less than 25 tons.

The gasifier and generator back up (4kw engine) for battery charging during periods of extended cloud cover is not subject to permitting by the North Coast Unified Air Quality Management District (NCUAQMD Rule 110; Correspondence: NRM with NCUAQMD permitting engineer and Humboldt County Planning and Building Department, March 9, 2021). Air quality will not be significantly impacted by the use of the project generators and will not be discussed further in this section.

Annual project operations take place over approximately eight (8) months of the year (April/March through October/November). During Phase I project operations, the daily vehicle traffic is estimated to be 6.25 roundtrips per day (see Transportation 4.17). The existing traffic (data from 2010 County Road Log) on the primary access road, Alderpoint Road, is 2,083 trips per day. The anticipated project increase to traffic brings the total to 2,089.25 trips per day. The CAPCOA (Health Risk Assessments for Proposed Land Use Projects -Guidance Document, 2009) outlines the threshold of 50,000 vehicles per day as the level at which a rural road becomes a significant source of air quality pollution. This projected project increase in vehicle travel is not expected to contribute significantly to toxic air pollutants as the daily traffic number contributes a small percentage of trips and the primary access road, Alderpoint Road, is substantially under the 50,000 vehicles per day threshold. Phases II-IV will see the number reduced to 2.25 roundtrips per day. Air quality in the region will not be significantly impacted by additional project traffic and will not be discussed further in this section. See Greenhouse Gas Emissions for more detail on project operations and anticipated vehicle and generator emissions.

The listed air pollutant that the project, during operations, is likely to contribute is PM10 as fugitive dust. During project operations, fugitive dust could occur from driving vehicles or from unsustainable agricultural practices.

• Fugitive Dust

According to the Federal Highway Administration (2006), successful strategies to mitigate PM emissions from unpaved road dust are divided in three categories:

- 1. Vehicle restrictions to limit the speed, weight, or number of vehicles
- 2. Surface improvement, such as paving or adding gravel to the surface
- 3. Surface treatment, such as watering or chemical treatment

This project, as designed, applies U.S. Federal Highway Administration strategies.

- 1. Vehicle restrictions:
 - All vehicles will be limited to a speed of 10 mph on the unnamed access road and spur.
 Slower speeds decrease the upward velocity (plume height) of particulate.
 - ⁻ The project will limit the number of vehicles traveling the road. The unnamed access road will see 6.2 vehicles per day during Phase I, and only 2.25 per day during Phases II- IV.
 - Driving and parking areas will be defined. Protocols for employee van pool and carpool areas are established (See Section 2.10). Parking areas and vehicle access roads will be clearly defined with gravel and signage (unauthorized roads will be indicated with a 'no entry' or 'road closed' signage).
- 2. Surface improvement
 - By rocking the access road, spur, and parking areas, the project limits the amount of fine particulate (percentage of silt) that can be ejected into the air.

⁻ The PM10 that is currently produced as people access the existing cultivation on the parcel and existing cultivation to the north of the parcel will be reduced to a level lower than baseline as baseline is a partially dirt and partially gravel road.

Additionally, the project access road, by virtue of its rural location, benefits from the forest canopy's documented ability to trap and reduce airborne PM10. In 2001, an expert panel for the EPA concluded that "in forest situations, with large roughness heights and surface areas, deposition will be much faster, greatly reducing (or eliminating) the fraction of PM that is transported" (Countess, R. et al, 2001).

The project design features (carpooling, a speed limit, and road rocking), in conjunction with the passive PM collection from the forested area around portions of the access road, and compliance with the NCUAQMD Rule 110 will ensure that the PM10 generated by the project will be less than significant.

The project will take steps to conserve soil moisture and prevent the erosion of topsoil that could produce fugitive dust; the project will use hand tilling to minimize soil disturbance, planting of cover crop in the off season (winter), and the use of mulching or equivalent around crops to conserve soil moisture and prevent wind erosion.

• Odor

Because the project is located over 1.5 miles from the nearest residential structure and public road (Alderpoint Road), the odor from the cannabis is not expected to reach sensitive receptors (residents or public).

Discussion of Significance a-b) Less than Significant

Construction

The Draft EIR for Humboldt County CCLUO describes the results of modeling that the county did as a tool for determining significance of PM10 during new construction of new cannabis cultivation facilities. This document hereby incorporates the analysis of the Draft EIR for Humboldt County Ordinance 2599, used herein as a reference document containing pertinent analysis and not as a document under which this project is to be permitted. The CCLUO Draft EIR states that "construction-generated emissions of PM10 would not exceed the NCUAQMD recommended daily emission threshold, even if 10 cultivation operations and two non-cultivation operations were constructed simultaneously;" and the conclusion that, "due to the attainment status of the NCAB for [ROG, NO_x, PM_{2.5}, and CO], the temporary nature of construction activities, and minimal level of emissions, construction-related emissions of these pollutants would not be significant" (Table 3.3-6; 2017). The construction phase will have a less than significant impact on air quality through the virtue of its temporary nature, compliance with the NCUAQMD's Rule 104, an observation of the project speed limit (10 mph).

Operations

The PM10 in the form of fugitive dust will be controlled during project operations with the application of road rock surfacing, limited vehicle traffic, and the application of a conservative speed limit (10 mph). The access road will be rocked. The access road to the greenhouses will be traveled an average maximum of 6.25 round trips per day in Phase I and 2.25 in Phases II/III. These elements will prevent dust from entering the atmosphere and contributing to the non-attainment of the pollutant in the NCUAQMD. The

project operation phase will have a less than significant impact on air quality through compliance with the NCUAQMD's Rule 104, and the incorporated project design for PM10 abatement. During Phases II-IV, the vanpool component of the project will reduce overall round trips to 2.25 per day. With the use of the speed limit and the application of the van pool (Mitigation Measure-Transportation 1), the project will have a less than significant impact on Air Quality.

c) No Impact. The nearby sensitive receptors that could experience exposure to substantial pollutant concentrations are neighbors that are over a mile away. Sensitive wildlife is discussed in the Biological Resources section (section 4.4). The project is an agricultural project engaging in the outdoor (no artificial lights for flowering) cannabis production and limited processing (trimming and drying) of plant material. The project will not produce any pollutants in substantial concentrations. PM10, for which the NCUAQMD is in non-compliance, will not be exacerbated by this project during construction due to the limited grading and hauling activities and corresponding limited use of heavy equipment and the project BMPs to eliminate fugitive dust. PM10 will not be exacerbated by the project operations due to the limited number vehicles traveling on project roads, the addition of gravel on road surfaces, the use of hand tillers instead of tractor disking and the use of cover crops during project operations and over winter.

d) No Impact. This project will not result in other emissions (such as odors – diesel and cannabis) that would adversely affect a substantial number of people. Because the closest neighbor is approximately 1.5 miles away and because the earthmoving and heavy equipment components for this project are short term (3 weeks) and temporary, the odor of the diesel fuel burning equipment would not have a significant impact on sensitive receptors. The odor generated by the cultivation and processing of cannabis in gardens, greenhouses and processing buildings will be too far from nearby neighbors to be detected.

Cumulative Impact

The NCAB is currently in non-attainment for PM10. Particulate matter generated by this project during construction will be controlled by observing the NCUAQMD Rule104 prohibitions: observance of fugitive dust prevention BMPs. Construction will be limited in time and scope. Project operations that include a defined speed limit of 10mph (See Air Quality, 4.3), the use of car/vanpooling (Mitigation Measure-Transportation 1), and the addition of gravel to roads and parking areas will mean that fugitive dust will be at or below baseline conditions. As discussed above (Federal Highway Administration, 2006), road surface improvements, including gravel, will reduce fugitive dust from vehicle travel. The existing traffic from employees currently accessing the existing garden on the project parcel as well as use by the land owner for cattle ranching purposes, north of the parcel on the unnamed access road will experience reduced related dust production reduced as a direct result of the gravel application. The project will have a less than significant impact on the cumulative level of PM10 in the NCAB and Less Than Significant cumulative impact on air quality.

4.4 BIOLOGICAL RESOURCES

Issues and Supporting Information	Potentially Significant Impact	Less Than Significant with Mitigation Incorporated	Less Than Significant Impact	No Impact
Would the Project:				
a) Have a substantial adverse effect, either directly or through habitat modifications, on any species identified as a candidate, sensitive, or special status species in local or regional plans, policies, or regulations, or by the California Department of Fish and Game or U.S. Fish and Wildlife Service?		x		
b) Have a substantial adverse effect on any riparian habitat or other sensitive natural community identified in local or regional plans, policies, and regulations or by the California Department of Fish and Game or U.S. Fish and Wildlife Service?		x		
c) Have a substantial adverse effect on state or federally protected wetlands (including, but not limited to, marsh, vernal pool, coastal, etc.) through direct removal, filling, hydrological interruption, or other means?			X	
d) Interfere substantially with the movement of any native resident or migratory fish or wildlife species or with established native resident or migratory wildlife corridors, or impede the use of native wildlife nursery sites?		x		
e) Conflict with any local policies or ordinances protecting biological resources, such as a tree preservation policy or ordinance?				X
f) Conflict with the provisions of an adopted Habitat Conservation Plan, Natural Community Conservation Plan, or other approved local, regional, or state habitat conservation plan?				X

Discussion and conclusions for Biological Resources have been adapted from: Revised Biological Report, Humboldt County APN 217-215-001 [new APN = 217-471-002]; Natural Resources Management Corporation, October 15, 2019. See full report, Appendix B.

Regulatory Setting

Federal

• US Fish and Wildlife Service

Arcata Fish and Wildlife Office, Jul 31, 2006: Estimating the Effects of Auditory and Visual Disturbance to Northern Spotted Owls and Marbled Murrelets in Northwestern California.

• Migratory Bird Treaty Act, 1918

This international treaty (Canada, Mexico, Japan, Russia) protects identified migratory birds from a person or persons who would pursue, hunt, take, capture, kill, possess, sell, purchase, barter, import, export, or transport any migratory bird, or any part, nest, or egg or any such bird, unless permitted to do so.

State

State Water Resources and Control Board (SWRCB)

 Cannabis Policy – Principles and Guidelines for Cannabis Cultivation, General Order No. WQ-2019-0001-DWQ Establishes thresholds for water quality protection expressed as minimum setback distances and

Establishes thresholds for water quality protection expressed as minimum setback distances and develops standards, Best Possible Treatment of Control, for erosion and sediment mobilization prevention and control.

- State Wetland Definition and Procedures for Discharges of Dredged or Fill Material to Waters of the State, April 2019
- Stormwater Pollution Prevention Plan (SWPP)

CDFA CalCannabis Cultivation and Licensing Regulations, Cal. Code Regs. tit.3, § 8000 et seq.

• § 8102(w); § 8102(dd); § 8216; § 8304(a-c); § 8304(g).)

Local

Humboldt County

Streamside Management Area Ordinance (SMAO)

As described in 2017 Humboldt County General Plan, Ch.10. Conservation and Open Space (10.3.4) BR-S5

- 1. 100 feet, measured as the horizontal distance from the top of bank or edge of riparian drip-line whichever is greater on either side of perennial streams.
- 2. 50 feet, measured as the horizontal distance from the top of bank or edge of riparian drip-line whichever is greater on either side of intermittent streams.
- 3. The width of Streamside Management Areas shall not exceed 200 feet measured as a horizontal distance from the top of bank

BR-S10.

Development standards for wetlands shall be consistent with the standards for Streamside Management Areas, as applicable except that the widths of the SMA for wetlands are as follows: seasonal wetlands = 50 ft., perennial wetlands = 150 ft. and the setback begins at the edge of the delineated wetland.

• Planning and Building Department Policy Statement NO 16-005:

Regulation of Generator Noise in Areas of Habiat or Potential Habitat for the Murrelet or the Northern Spotted Owl

Where located within one (1) mile of mapped habitat for Marbled Murrelet or Spotted Owls where timberland is present, maximum noise exposure from the combination of background cultivation related noise may not exceed 50 decibels measured at a distance of 100 feet from the noise source or the edge of habitat, whichever is closer.

4.4.1 Analysis of Potential Impacts

Construction

Light

The construction phase of the project will not require any supplemental lighting. Construction will be performed during daylight hours. No construction lighting means that construction lighting will have no impacts on sensitive species and will not be discussed further.

Dust

The topography of the project area offers a natural grade of approximately 2% to 15%. The large Multi-Use building is a rebuild (2019 barn burn down) and will only require scraping to clear debris and organic materials. The 1,000,000 gallon rainwater tank will necessitate a concrete slab and some leveling, but as the site plan (Figure 2) shows this slope to be lower than 15%, the grading will not be significant. The proposed rainwater catchment pond will require grading of an area over 1 acre. In addition to these earthmoving components, the project will excavate for septic and the alternative energy system. The unnamed access road and parking areas will also see the addition of gravel and the installation of wider gates.

The project will apply pertinent standards, Best Management Practices (BMPs) for fugitive dust (NCUAQMD Rule 104) in order to eliminate the creation of fugitive dust by project construction. Specifically, the project will limit all road traffic speeds to less than 10mph. During project construction, water will be used to control fugitive dust during the dry season; it will be applied zero to three (0-3) times a day to grading areas and stockpiles, as is meteorologically appropriate. Incoming loads of rock will be covered or sprayed to inhibit dust from becoming airborne. The water will be sprayed using a water truck; water will be provided from the onsite well.

The temporary and limited nature of project construction, low speed limit, and use of water for dust control will eliminate the potential for the project to create a significant source of fugitive dust during project operations (See Air Quality 4.3 for more details); construction related fugitive dust will not have an adverse significant impact on Air Quality and therefore will have no impact on sensitive wildlife or sensitive botanical species. Dust will not be discussed further in this section.

Noise

The following description and analysis of noise created by the proposed project and its components relies on several basic definitions of sound and types of sound measurements.

Ambient- in this document, refers to the typical background sounds at the project location.
 Attenuation – refers to the reduction of noise levels in relation to distance, interference, etc. A point source of sound attenuated at a rate of 6dB for eery doubling of the distance away from the source.

Decibels- (dB) express sound intensity as a logarithmic unit of sound. *dBA* is the expression of the decibel with the most common method of weighting applied –'A' weighting. dBA is often describeds as the measurement of noise percieved by the human ear.

The sensitive receptors in the vicinity of the project sites include rural residences and sensitive wildlife. The nearest residence is at the junction of the unnamed access road with Alderpoint Road (approximately 1.5 miles due west, southwest of the proposed development). Sensitive receptors – neighbors, are discussed in the Noise section (4.13) of this document.

The construction noise will come from a variety of heavy equipment (Table 6) and be intermittent, depending on the phase of construction and equipment in use. The project anticipates that all construction (road improvements, earthwork, Multi-Use Building, septic, and finish work) will be completed in a time frame of 13 - 16 weeks (not consecutive). All outdoor construction activity and use of heavy equipment outdoors shall take place between 7:00 a.m. and 6:00 p.m., Monday through Friday, and between 9:00 a.m. and 6:00 p.m. on Saturday and Sunday. The primary source of noise will be concentrated in the span of three (3) weeks as the construction focuses on completing the surfacing of the access road, grading for the Multi-Use Building, the excavation work for the septic system, pond and alternative power system, and, in Phase III, grading for the rainwater catchement tank. Additional noise will come from the concrete trucks delivering loads (potentially over several days) for the Multi-Use Building and water tank slabs. The Multi-Use Building is not considered 'new' construction as it is a rebuild of a burned down barn (personal communication from Humboldt County Planner, April 2020).

Sound Source	Receptor	Level	dBA at	dBA at	dBA at	dBA at
		(dBA)	50ft	1000ft	2000ft	4000ft
	Dist. (ft)					
Backhoe/ Loader	20	84	≈76	≈50	≈44	≈38
Concrete Truck/Mixer	20	84	≈76	≈50	≈44	≈38
Compactor	50	80	80	≈56	≈46	≈43
Dump Truck	50	84	84	≈60	≈54	≈48

Table 6. Sound levels for heavy equipment

Source: Federal Highway Administration Construction Noise Handbook. Accessed 12/10/18 https://www.fhwa.dot.gov/Environment/noise/construction_noise/handbook/handbook09.cfm

The loudest sound source, produced by the action of the dump truck (Table 6), will be primarily a result of road surfacing, a common activity on rural ranching lands like the project parcel. Construction noise from heavy equipment during new project construction, grading for the rainwater catchment tank, pond and the excavation for the septic and the alternative energy system, will be below 60dBA (50-56) at 1000-feet away from the noise source; the impacted area in the 1000-feet is approximately 72 acres. See Figure 5a and 5b below.

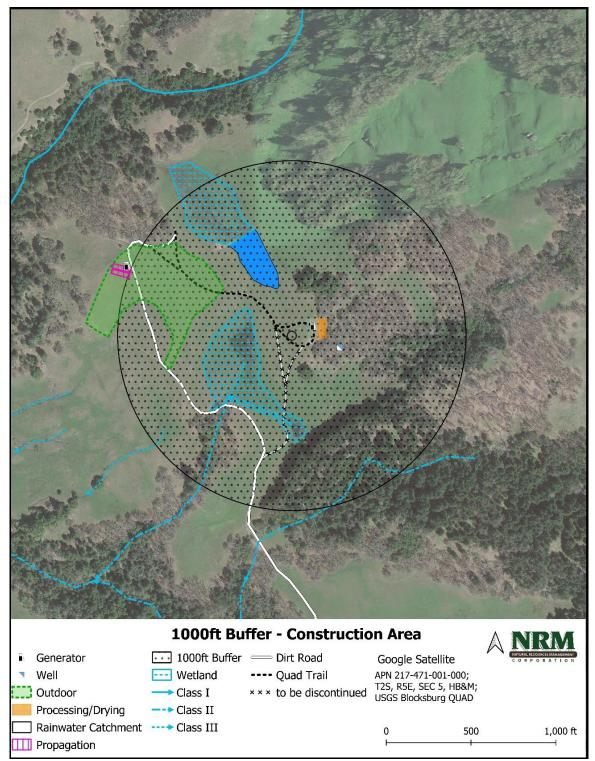


Figure 5a. 1000-feet radius around Multi-Use Building and Rainwater Catchment tank construction area in which noise levels may reach up to 60 dBA.

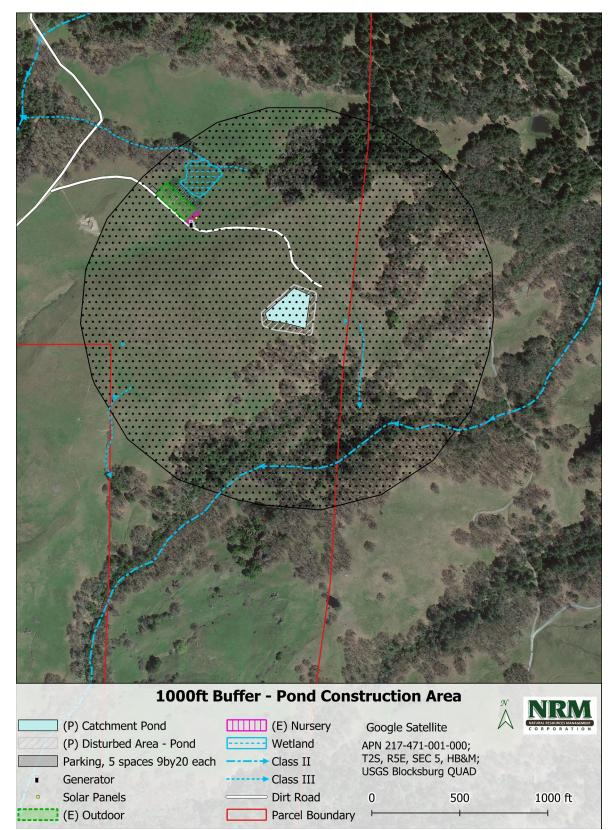


Figure 5b. 1000-feet radius around Proposed Catchment Pond construction area in which noise levels may reach up to 60 dBA.

Operational

The total footprint for the cannabis project is 386,912 square feet (8.9 acres). As a component of the mapped parcel acreage, the project will develop a total of 0.7% of the parcel (Table 1). The project will operate approximately eight (8) months out of every year. During the winter months, the soil in all gardens will be resting (only cover crops and hay) and all greenhouses covers (propagation and light deprivation) will be removed. The Multi-Use Building, at 7,200 sq. ft., and the rainwater storage facilities are the only long term, permanent structures to be added to the landscape; of those, the Multi-Use Building is a rebuild of a preexisting barn.

Light

The artificial light included in this project will be found in the propagation greenhouses and on the exterior and interior of the Multi-Use Building. The propagation greenhouses will be enclosed greenhouses constructed out of wood and steel and sided with polyethylene siding; these greenhouses will use string lighting (ten (10) 25 Watt bulbs) to maintain cannabis clones during the Spring and once during the Summer (Table 2). Blackout tarps will be used to ensure supplemental lighting does not escape greenhouses. If project employees are not able to secure blackout tarps, the lighting will not be active in the greenhouse until the blackout tarps or method of securing the tarps has been repaired. No light will escape the greenhouses when supplemental lighting is used.

Security lighting will be placed above the doors to the Multi-Use building. Lighting will be shielded and pointed downwards into the building sites. Lights will illuminate entry ways (man doors and roll up doors) only. Lighting will minimize B.U.G (backlight, uplight, glare) and adhere to the International Dark Sky Association recommendations for Zones 0 and 1. The cultivation gardens will not be lit at night, as any lighting could interfere with the success of outdoor plants.

Dust

The primary source of fugitive dust that may occur during the operation phase would come from vehicle travel on unpaved roads. The main access road, Alderpoint road is paved. The secondary access road, approximately 3.2 miles of travel on Unnamed Access Road, will be surfaced in its entirety in gravel; the road is currently a mix of native surface and spot treatments with gravel. The road is currently used by 1-2 employees traveling to the site daily during the growing season to tend to the permitted existing garden. The use of unnamed access road will increase from existing use during Phase I when the number of employees driving to the carpool parking area increases to 6; however, the use of the road will drop to baseline levels in Phases II/III when the vanpool (2 round trips per day) eliminates individual employee trips. The road speed limit that the proponents and employee (tending existing garden) currently observe for safety, and road preservation is 10mph. This 10mph speed limit will continue to be observed as the project expansion is carried out.

These three (3) factors, minimized road use (long term operational use limited to 2 roundtrips per day), gravel road surfacing, and a low speed limit, will eliminate the potential for the project to create a significant source of fugitive dust during project operations (See Air Quality 4.3 for more details); operational fugitive dust will not have an adverse significant impact on Air Quality and therefore will not have an adverse impact on sensitive wildlife receptors. Dust will not be discussed further in this section.

Noise

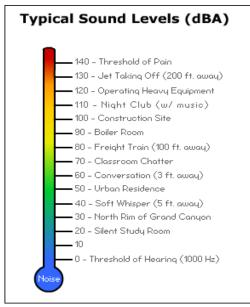


Figure 6. Typical sound levels; retrieved 4/19 from OSHA.gov

Operational noise will come from project employees driving on project roads and talking/laughing while working in the gardens and in the Multi-Use Building. The project will also experience noise from operational systems. Operational systems include fans, dehumidifiers and generators (Phase I/II).

Vehicle Travel

Vehicle traffic associated with daily project operations will be, primarily, the employees (Phase I) or the project van(s) (Phase II/III) traveling to and from the site. During Phase I, the employees are anticipated to number approximately six (6); the trips for Phase I employee travel will be six (6) round trips per day. During Phases II -IV, the project will use a van or vans to pick up the 20-25 employees from their place of residence. The van trips for employee travel will be two (2) round trips. Additional anticipated vehicle traffic will come from a weekly project trip that will include, among other

things, garbage/recycle removal, propane refilling, and general supply pickup (fertilizers/pesticides, wood product for gasifier if needed, and miscellaneous.). There will also be a clone and potting soil pickup and delivery to the site two (2) times a year that will be made by the project proponents or an employee, and an annual (or bi-annual) refill of the propane tank. The project traffic will have a maximum daily average of 6.25 vehicles during Phase I and a maximum daily average of 2.25 during Phase II-IV (See Transportation, 4.17).

The project will increase the number of cars and trucks driving on the primary access road, Alderpoint Road during morning and evening commute times when the road is likely to receive much of its daily traffic. Because Alderpoint Road is paved, and because the road is a major collector that is designed for commuting traffic, a daily addition of 6.25 round trips per day will not add a significant level of new traffic and therefore will not add a significant level of noise.

The unnamed access road will also see project traffic, though less than 6.25 due to the carpooling strategy that will be followed during Phase I, whereby only one to two (1-2) vehicles (accommodating around 6 employees) will travel the full length of the access road, and the vanpooling that will be implemented during Phase II-IV.

Employee Generated Noise

It is generally agreed that conversation and background music in an office is around 60 dBA (Figure 6). The work taking place inside of the Multi-Use Building will include talking, listening to music, etc., but these noise levels will be attenuated by the walls of the building and will not have a significant impact outside of the building. The employees will generally be working alone in the gardens. The project

proponents expect that the employees will listen to music on headphones or occasionally communicate with other employees that are near as they work in the cultivation areas. Employee work includes soil preparation and plant tending. The soil preparation will include tilling by hand (non-motorized) and mixing in of amendments. Plant tending includes application of sulfur with a gas powered fogger. The fogger will be used twice (2) per season and will have a temporary and less than significant impact (similar to string trimmer or a chainsaw). The work areas (six (6) acres of proposed outdoor on Sherman Flat and 16,800 sq. ft. of existing) are very large and located on a large parcel (over 1,000 acres). Occasional talking at various and variable locations at a level of average conversation (60dBA at three (3) feet) and the temporary and uncommon use of a motorized sprayer will not have any significant impact on sensitive receptors.

Fan/Trimmer Noise- Multi-Use Building

There will be systems that make noise inside of the Multi-Use Building. These consist of ceiling mounted interior circulation fans (they do not vent to the exterior) and the possible use of electric trimmers. Electric trimmers will never be used outside of the Multi-Use Building. The County of Humboldt, in the 2017 draft EIR of the Cannabis Ordinance, 2.0, described the noise from motorized trimmers as meeting the General Plan Noise Compatibility Standards (daytime) by virtue of established setbacks alone (Impact 3.10-2). This means that the noise from the project's interior processing systems are expected to comply with the county nuisance regulations. However, each site is a unique combination of components and should be individually analyzed. The following is a site specific analysis of expected noise generated by the Multi-Use Building.

Humboldt County's General Plan describes a standard frame house as reducing sound transmission by 15dBA (Ch13, 2017a). This degree of sound reduction is reproduced from the Humboldt County Framework Plan from 1984 (Volume 1, section 3240. Other sources describe the reduction of noise as more significant, depending on the materials the sound will pass through. For example, the U.S. Department of Housing and Urban Development's (HUD) *Noise Guidebook* (2009) lists a two (2) inch piece of cedar and a sheet of 24 gauge steel as having a Transmission Loss (TL) value of 18 dBA where TL represents the amount noise levels will be reduced when the sound waves pass through the material. The reduction in noise transmission will be more than the result of the specific material used on the outside of the building; The interior fans and sporadic potential use of motorized trimmer noises on this project will have the additional noise reduction provided by the insulation in the walls of the Multi-Use Building. as well as the material that covers the walls (gypsum board/dry wall, etc.). Therefore, while the benefit from the wall insulation and cover is greatly dependent on the wall assembly (spacers, dead air, insulation type, etc.) and the frequency of the sound itself, it can be assumed that structure will result in no less than 18dBA loss in noise volume (dBA).

If a power trimmer is used, it can be quite loud, around 81 dBA at three (3) feet away, according to the source used in the Humboldt County Draft EIR for the CCLUO (2017). Assuming that the trimming machine is located at least 1-foot off the wall (on a table) and that there is at least 23-feet between the outside of the building and the forest edge (Figure 7 below), distance attenuation, most commonly understood to be 6dBA every doubling of the distance away from the source, will result in drop from 81dBA to 51dBA (Table 7). A further, minimum reduction of 18 dBA is taken to account for the attenuation of the building with the result an estimated noise level of 33 dBA at 23-feet from the source at

the tree line. This building constitutes the closest noise source to forest habitat (Figure 7). The forest in this area is a 'finger' of oak and mixed conifer. Noise exposure will not exceed 50 decibels the edge of habitat.

Table /. Estimated i	nechanized i	rimmer noise	(aBA) with a	istance atten	uat
Feet	3	6	12	24	
dBA	81	75	69	51	

Table 7. Estimated mechanized trimmer noise (dBA) with distance attenuation*

^{*} Distance attenuation is a result of an increase in distance from the source only. Sound attenuated (is reduced) from a point source at a rate of 6dBA per doubling of the distance from the source. Other factors, such as topography, physical, barriers, humidity, wind, etc. are not included in this table.



Figure 7. Barn in 2016 and location of proposed Multi-Use Building. (rebuild of barn in preexisting barn footprint) - Distance to tree line ranging from approximately 23-feet to 76-feet.

Fan Noise- Propagation Greenhouses

The propagation greenhouses on the project will require environmental controls for managing interior conditions and clone success. Ventilation fans are the primary source of air exchange in the greenhouses and have the potential to impact total project noise. In the existing propagation greenhouse, just south of the 16,800 sq. ft. cultivation, there are two (2) endwall fans (one (1) on each side of the greenhouse): 28-inch AC fans from Snap-Fan in Arcata. The project will also install one (1) endwall fan on each end of the four (4) proposed propagation greenhouse on Sherman Flat. According to the Snap-Fan representative (See correspondence in Appendix C), these fans, at 100% power, produce a noise level of 45 dBA at three (3) meteres (9.8-feet) which attenuates to 39 dBA at six (6) meters (19.7-feet). For two (2) fans, the initial noise level is increased by 3-dBA; the noise from two (2) fans is 48 dBA at 10-feet. See Table 8 below and the Noise section (4.13) of this document for full analysis

Table 8. Snap Fan noise levels at select distances

	Distance (m) ((nearest foot))	3 (10)	6 (20)	12 (40)	24 (79)	48 (158)	96 (316)
1- 28" Snap-Fan @ 100% power	Decibels	45	39	33	27	21	15
2 - 28" Snap-Fans @ 100% power	Decibels	48	42	36	30	24	18

* Distance attenuation is a result of an increase in distance from the source only. Sound attenuated (is reduced) from a point source at a rate of 6dBA per doubling of the distance from the source. Other factors, such as topography, physical, barriers, humidity, wind, etc. are not included in this table.

The four (4) proposed seasonal propagation greenhouses (on Sherman Flat) will be in an open grassland area over 150-feet from nearby forested habitat, around 1.5 miles from the nearest rural resident, and approximatly 1,784-feet (just under 1/3 mile) to the nearest parcel boundary (Figure 8 and 9). The forested area will experience fan noise just above that of a silent study room (Figure 6).

The existing propagation greenhouse is located on the south side of the existing 16,800 sq. ft. garden in an open grassland area over 300-feet from nearby forested area, around 1.5 miles from the nearest rural resident, and approximatly 825-feet to the nearest parcel boundary (Figures 8 and 9). The forested area will experience fan noise below that of a silent study room (Figure 6).

Noise from project fans will be effectively limited to the immediate footprint of the propagation and cultivation area.

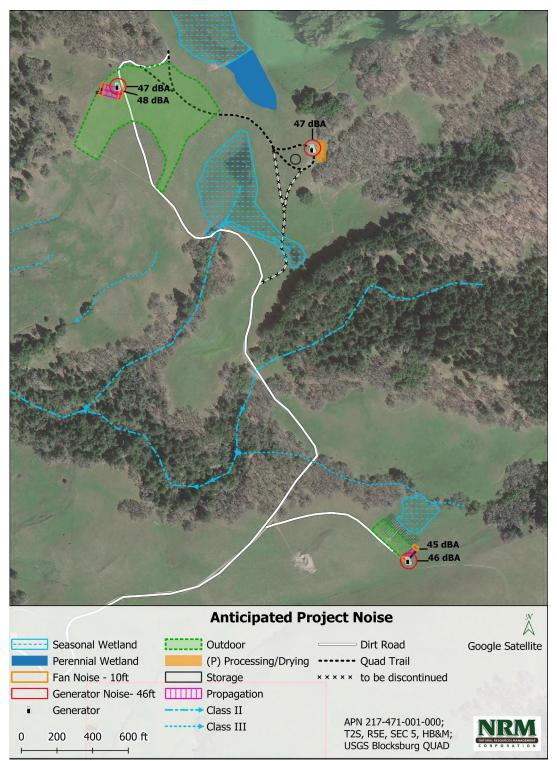


Figure 8. Anticipated Project Noise- Temporary, Phase I layout- Location of existing and proposed generators and fans with estimated noise levels (Tables 32 and 34). Note: generator noise at (P) Processing/Drying Building represents one (1) generator.

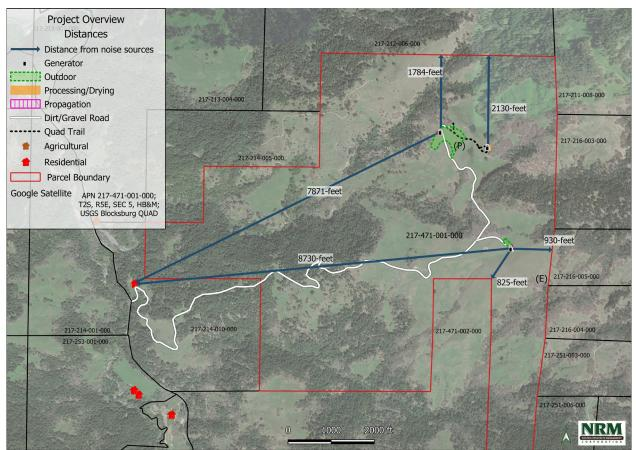


Figure 9. Distances between major operational noise sources, parcel boundaries, and nearest neighbor

Gasifier

The noise level of the gasifier is directly related to that of the generator that uses the gas produced by the gasifier; the gasifier alone makes a noise similar to a wood stove. Because the proposed generator, a 4kw generator, is significantly smaller and quieter than the project's primary generators (2.7.1.1), and because it will occupy the same location as the project's primary generators, all analysis associated with the primary generators (see below and section 4.4.2) will include the potential impacts of the gasifier and no further discussion or analysis regarding the gasifier/generator noise impacts are required.

Generator Noise

During Phase I-II, the project will use one (1) Honda EU7000iS generator to run lights and fans in the propagation greenhouses to grow clones to an appropriate outdoor planting stage and one (1) or two (2) Honda EU7000iS generators at the Multi-Use Building for flower drying. The project will use one (1) Honda EU3000iS generator to run lights and fans in the existing propagation greenhouse. This represents the maximum generator use that the project will experience. By Phase IV, with the installation of the alternative energy system components, no gasoline generators will be onsite, barring the emergency loss of operating system power. The gasifier generator is wood powered and not expected to contribute significantly to noise.

In the figure above (Figure 8), the proposed generator for the proposed propagation greenhouses is located near potential wildlife habitat; this location represents the location with the greatest potential to

directly impact sensitive species and is used in this analysis as a worst case scenario approach. The Multi-Use Building is mapped (Figure 8) with generator(s) located on the west side of the building. This is expected to be an accurate presentation of the generator location as the north, east, and south sides of the building do not offer sufficient open space for safe generator operation; the building will have, to some degree, a buffer effect on noise.

The noise that each generator produces fluctuates as the engines run at various loads. At 100% rated capacity (7,000 Watts AC), the Honda 7000iS generator produces 58 decibels (dBA) at 23 feet away from the generator. At 25% load the Honda 7000iS generator produces 52 dBA at 23 feet away. The smaller powered generator that is located at the existing garden runs only slightly quieter. At 100% rated capacity (3,000 W), the Honda EU3000iS generator produces 57 decibels (dBA) at 23 feet away from the generator. With distance attenuation (reduction of six (6) decibels every doubling of the distance away from the source) and barrier attenuation (a five (5) dBA reduction in noise), the Honda EU7000iS generator will produce a level of noise **below 50 dBA at a point before 46 feet away.** Generator noise complies with Humboldt Planning and Building Dept Policy Statement 16-005. Please see Table 9 below and the Noise section, 4.13, of this document for full analysis.

Tuere / Dominie & Bener							
	Distance (feet)	23	46	92	184	368	736
Honda EU 7000 iS	Decibels (dBA)	53	47	41	35	29	23
Honda EU 3000 iS	Decibels (dBA)	52	46	40	34	28	22

Table 9. Estimated generator noise (dBA) with distance* and barrier attenuation

* Distance attenuation is a result of an increase in distance from the source only. Sound attenuated (is reduced) from a point source at a rate of 6 dBA per doubling of the distance from the source. Other factors, such as topography, physical, barriers, humidity, wind, etc. are not included in this table.

By the time the sound reaches the nearest parcel boundary at 825-feet away from the existing cultivation area, the noise from the Honda EU3000iS generators is less than 22 dBA and is not likely to be distinguishable from ambient noise. The sound from either generator at any place of use will be almost imperceptible at distances over 736-feet. See Figures 8 and 9 above. No property boundary or resident will perceive noise from the fans or generators used during project operations and sound will be below 50dba at habitat.

Cumulative Noise

Generators

As discussed previously, if needed, the project will use two (2) Honda EU7000iS generators to power the Multi-Use Building during Phase I and Phase II (though Phase III use is not anticipated). In this parallel configuration, the generators are expected to produce additional noise. Using the Engineering Toolbox resource (Table 11), adding two identical noise sources will result in an increase of three (3) decibels. Accordingly, the noise from the parallel configuration of Honda EU7000iS generators will result in 61 (58+3) dBA at 23-feet. With barrier attenuation, a 5-dBA noise reduction, the noise is reduced to 56 dBA at 23-feet away. With attenuation (See Table 10), the result is that, at a distance greater than 46-away from the source, the noise level will be less than 50dBA.

Table 10. Estimated noise (dBA) of two (2) generators in parallel configuration with distance* and barrier attenuation

	Distance (feet)	23	46	92	184	368
Honda EU 7000 iS (2 generators, parallel configuration)	Decibels (dBA)	56	50	44	38	32

* Distance attenuation is a result of an increase in distance from the source only. Sound attenuated (is reduced) from a point source at a rate of 6 dBA per doubling of the distance from the source. Other factors, such as topography, physical, barriers, humidity, wind, etc. are not included in this table.

Table 11. Adding Identical Noise Sources: Engineeringtoolbox.com

Number of Identical Sources	Increase in Sound Power Level (dB)
2	3
3	4.8
4	6
5	7
10	10
15	11.8
20	13

Generators and Fans

The propagation greenhouse fans and the generators are unlikely to impact the cumulative noise present in the immediate vicinity of the project. However, in the event that the frequencies of the noise sources do overlap, using the reference table from the Engineer's Toolbox for adding different signal strengths (Table 12 below) and assuming the maximum increase in noise, 3dBA, the total maximum potential cumulative noise in any area of overlap could increase to approximately 51 dBA (7000iS generator and two endwall fans). The cumulative noise would not persist beyond the immediate overlap as the sound sources are different and the sound waves are traveling at different speeds.

Table 12. Adding Different Noise Sources: Engineeringtoolbox.com

Decibels to Add to the Highest Signal Level <i>(dB)</i>					
3					
2.5					
2					
2					
1.5					
1					
1					
1					
0.5					
0.5					
0.5					
0					

Cumulative noise from generators and propagation greenhouse fans will not be significant and will not be discussed further.

4.4.2 Discussion of Significance - Sensitive Wildlife

Prior to initiating field surveys, a query of the California Department of Fish and Wildlife (CDFW) California Natural Diversity Data Base (CNDDB, 2019) for wildlife species occurrences within a ninequad topographical map area of the parcels was conducted. This provided a comprehensive target species list from which the biologist determined habitat, presence, or sign of species, as well as any known locations for special status species in the general area. On April 18th, 2019, the project area was surveyed for the presence of terrestrial and aquatic species. The only special status species detected during the survey were western pond turtles (*Emys marmorata*).

An additional nine-quad search of the CNDDB database was conducted in 2020 using the RareFind Quickview tool. This search provided a list of updated species and occurrences in the project vicinity.

Of the 27 species identified in both of the nine-quad CNDDB searches (2018 and 2020), only nine (9) species were identified as having suitable habitat in Sherman Flat (applies to entire project area) or as being potentially impacted by project development: golden eagle, northern goshawk, Cooper's hawk, Fisher, American badger, northern red-legged frog, western pond turtle, Townsend's big-eared bat, western bumble bee. These species, and the Northern Spotted Owl and migratory birds, are discussed in more detail below (Table 13). Also see Revised Biological Report (NRM, 2020) in Appendix B.

Common Name	Listing Status	General Habitat Description	Presence of SuitablePotentially ImpactedHabitatbyw/in Site?Project?		Comments		
BIRDS		-			-		
northern spotted owl	FT, ST	Old-growth forests or mixed stands of old-growth and mature trees; occasionally in younger forests with patches of big trees	No	No	No impact, due to distance from known ACs to project area; nearest known ACs, approximately 1 mile south of existing project area		
golden eagle	FP, WL, BCC	Rolling foothills, mountain areas, sage-juniper flats, and desert. Cliff- walled canyons provide nesting habitat in most parts of range; also, large trees in open areas	No	Yes	Less than significant impact; unclear if cow presence discourages use by foraging eagles but unlikely; cultivation could impact this species if previously foraged in the area of Sherman Flat; unlikely to nest in vicinity of project area due to lack of appropriate-sized trees, snags.		
northern goshawk	SSC	Within, and in vicinity of, coniferous forest with mixed age, some older trees for nest structures; uses old nests, and maintains alternate sites	Yes	No	No impact; forested habitat in the surrounding area likely provides optimal feeding habitat for this species; somewhat intolerant of humans, unlikely to forage or nest in the near vicinity; nearest potential nesting habitat likely in areas of NSO ACs where large trees for nesting may persist, over 2 miles west and east		

Table 13. Special status wildlife species, suitable habitat in project area, and potential impacts

Initial Study, Blocksburg Family Farms, LLC. Humboldt County APN: 217-471-001 PLN-12265-CUP

Common Name	Listing Status	General Habitat Description	Presence of Suitable Habitat w/in Site?	Potentially Impacted by Project?	Comments			
Cooper's hawk	WL	Hunts in broken woodland and habitat edges; highly maneuverable in dense cover; seldom found in areas without wooded patchy habitat or dense tree stands	Yes	No	No impact, given the amount of optimal habitat available in the general area; project area within 800 feet of woodland habitat, so likely to forage and nest in vicinity of project area			
MAMMALS								
fisher	ST, SSC	Intermediate to large tree stages of coniferous forests and deciduous- riparian areas with high percent canopy closure	Yes	No	No impact; the nearest potential denning habitat likely associated with NSO ACs west project area or in the Little Van Duzen watershed east of project area, both approximately 2.3 miles; may be potential for large oak or Douglas-fir trees appropriate for denning but none observed during site visit. Fisher have been observed by biologist moving through similar habitat to the north, therefore, this wide-ranging species expected to forage in the vicinity of the project area, as there is suitable to optimal foraging habitat throughout the general area			
American badger	SSC	Most abundant in drier, open shrub, forest, and grassland habitats; requires friable soils for denning burrows that are usually in areas with sparse overstory cover	Yes	No	No impact; project areas surveyed revealed no sign of this species, but may occur in similar habitats elsewhere on the ranch that are not part of this cultivation operation. The parcel occurs in what appears to be optimal habitat for this species; the fact that cows have been present			

Initial Study, Blocksburg Family Farms, LLC. Humboldt County APN: 217-471-001 PLN-12265-CUP

Common Name	Listing Status	General Habitat Description	Presence of Suitable Habitat w/in Site?	Potentially Impacted by Project?	Comments historically and currently should not discourage presence of badger, although there was no sign of their distinctly-shaped burrows
HERPETOFAU	NA				
northern red- legged frog	SSC	Humid forests, woodlands, grasslands, and stream sides in northwestern California, usually near dense riparian cover. Highly aquatic, little movement from streams or pond; the main <i>Rana</i> species found in pond habitats in Humboldt County	Yes	No	No impact, due to no presence of any part of life cycle detected during site visit; likely unable to exist in Sherman Flat pond due to numerous western pond turtles, who consume amphibian eggs and larvae
western pond turtle	SSC	A thoroughly aquatic turtle of ponds, marshes, rivers, streams and irrigation ditches, usually with aquatic vegetation, below 6000 ft elevation; requires basking substrate	Yes	Yes	Less than significant impact; numerous individuals in Sherman Flat pond and wetland area unlikely to traverse into proposed, adjacent cultivation area. Watercourse and wetland setback requirements must be strictly adhered to and all attempts to ensure no sediment delivery to watercourses must be taken

Federal: FC Candidate FE Endangered (legally protected) FT Threatened (legally protected)

Initial Study, Blocksburg Family Farms, LLC. Humboldt County APN: 217-471-001 PLN-12265-CUP State:

FP Fully protected (legally protected)

SC Candidate: Threatened or Endangered

SE Endangered (legally protected)

SSC Species of special concern

			Presence of	Potentially	
Common Name	Listing Status	Consul Habitat Description	Suitable	Impacted	Commonto
		General Habitat Description	Habitat	by	Comments
			w/in Site?	Project?	

ST Threatened (legally protected)

Northern Spotted Owl (NSO)

Regulatory Status: The northern spotted owl is a Federal and State Threatened species.

Habitat Requirements and Natural History: This species is an uncommon, permanent resident that resides in dense, old-growth, multi-layered mixed conifer, Redwood and Douglas-fir habitats and breeds early March through June, with young independent and dispersing by September/October.

Potential for Occurrence within the Project Area: The nearest NSO activity center (AC), HUM1140, is over 1.0 mile from all project cultivation areas. HUM1140, was established in 2018. This AC is located over 1.3 miles from proposed project activity (proposed garden and Multi-Use Building); This AC is 1.1 miles away from the existing cultivation area and 0.9 miles from the proposed pond. See Table 14 and Figure 10. The survey protocol for NSO Activity Centers (ACs) (USFWS Revised 2012) in non-redwood (inland) habitat (USFWS 2008) requires a 1.3-mile habitat analysis buffer for determining potential project effects. There are no northern spotted owl (NSO) Activity Centers in the vicinity (1.3 miles) of the proposed cultivation on this parcel (Figure 10), and there is no NSO habitat in the proposed project area (Revised Biological Report, Appendix B).

Project Impacts – Project Construction and Operations

The project will not remove any trees and all project elements, existing and proposed, occur in open fields surrounded by sparse oak and mixed conifer woodlands that do not offer prime foraging habitat for NSO and do not meet the general standards for nesting habitat Nesting/roosting habitat for NSOs which is described as having greater than 60 percent canopy cover and foraging habitat as greater than 40 percent canopy cover, with conifer and deciduous trees greater than 11 inches in diameter at breast height (USFWS, Revised 2012). No direct impacts to NSO from project operations are anticipated.

Construction noise at the pond site will not impact NSO breeding as the area directly impacted by the construction noise (where impact would occur at noise levels over 60dB), Figure 5b, is not breeding habitat; habitat impacted consists of sparse deciduous oaks and conifers limited to riparian corridors. The noise impacted area remains over 0.5 miles from the AC. The pond site will see temporary construction activity only and is not considered an ongoing disturbance area. No direct impacts to NSO from project construction is anticipated.

During the first phases of project operations, the project will use generators. This document describes an analysis of noise from generators in Section 4.4.1, Operational Noise (Figure 8). With distance attenuation and barrier attenuation, both the Honda EU7000iS generator and the EU3000iS generator will produce a level of noise **below 50 dBA at a point before 46 feet away.** With two (2) generators running, this noise will increase to 50dB at 46 feet away. The analysis concludes that at the edge of habitat (that is, the nearest forested boundary), the generators will produce less than 50 dBA. No indirect impacts to NSO from project operations are anticipated.

The noise from the existing garden is an ongoing occurrence with a limited localized impact. Generator noise will be less than 50dBA at a point before 46 feet away (Figure 8). The existing noise will have no impact on NSO. The nearest AC to the existing garden is 1.1 miles away.

Operationally, the proposed and existing gardens do not use rodenticide, but employ exclusion fencing. The propagation greenhouses have black out tarps that will be put into place 1 hour before sunset and removed 1 hour after sunrise. Lighting will have no impact on NSO.

Determination: The project will have No Impact on NSO.

Due to the lack of Activity Centers, foraging, and nesting habitat in the vicinity of the proposed project, proposed project elements will have no impact on NSO. The existing garden will have no impact on NSO. The construction of the pond site is temporary and will not impact prime foraging or breeding habitat.

NSO Activity Center	CNDDB Reported Positive Data	CNDDB Reported Negative Data	Approximate Distance to Nearest Project Area (miles)
HUM1095	2013-2014 non-nesting pair		2.3
HUM0514	2003 single owl 2013-2014 non-nesting pair	2004, 2005	2.4
HUM1140	2018 single owl		0.9 to (P) pond 1.1 to (E) cultivation 1.5 to (P) cultivation

Table 14. NSO Activity Centers in the vicinity of project site on APN 217-215-001

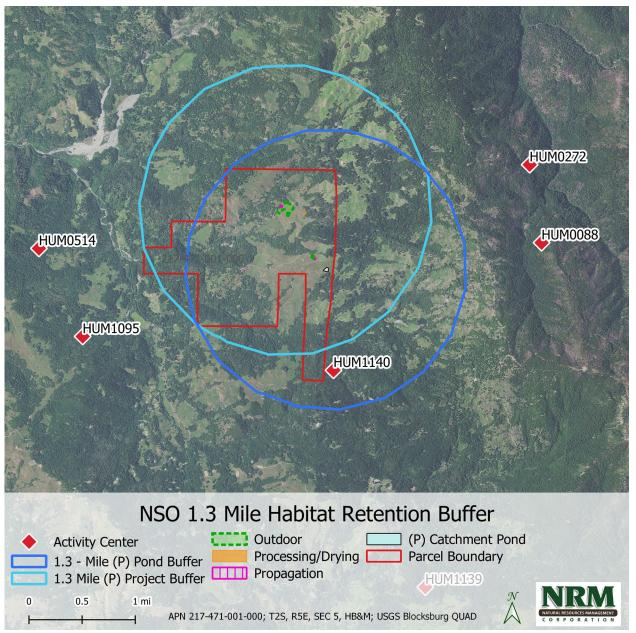


Figure 10. NSO Activity Centers in vicinity of proposed expansion (cultivation and pond). Map updated for IS/MND, Sept 2021.

Golden eagle

Regulatory Status: The golden eagle is a Fully Protected and USFWS Bird of Conservation Concern species

Habitat Requirements and Natural History: This species is present in rolling foothills, mountain areas, sage-juniper flats, and desert. In the coast range of California this species nests are almost exclusively in large trees. Foraging habitat consists of open areas where rabbits and rodents are available; this species

will utilize live or dead tree perches for hunting if near open areas, otherwise is a soaring predator. Breeding occurs in early to mid-February with young hatching by mid-March or April. Young remain at nest for 10 weeks, fledging by June but still being fed by adult birds until dispersing from the natal area in July- August. This species is generally described as sensitive to human disturbance, but with exceptions; breeding pairs have been known to abandon nests when disturbed (Richardson and Miller, 1997; US FWS, 2010); other pairs have been documented nesting along major highways and near homes (Thelander, C. G., 1974) and still others tolerated hundreds (227) of Apache helicopter overflights with no reduction in nesting success (Grubb, T. G. et al, 2010).

Potential for Occurrence within the Project Area:

The distribution and habitat use of golden eagles on the north coast of California is not well studied, and the CNDDB search, while revealing no known occurrences of Golden Eagle in the immediate area, potentially still has unprocessed occurrences statewide. The CNDDB has six (6) discreet nest locations described in the 9 quad area of the project. None of which are located in the Blocksburg Quad that is occupied by the project.

Nesting

Possible nesting habitat can be inferred from regional studies. A preference for canyon habitats in the vicinity of nest trees (CDFW, 2019) suggest that locally this species most likely to occur within mainstem river corridors, such as the Eel River, approximately seven (7) miles west of the project area; Little Van Duzen River, approximately 2.4 miles east; Van Duzen River, approximately eight (8) miles east; and the Mad River, approximately 11 miles east. Thus, the closest best nesting habitat would be the Little Van Duzen at over 2.4 miles away from the project area. There are currently no documented (CNDDB) nest sites on the Little Van Duzen in the vicinity of the project.

An additional further limitation on nesting sites is the species preference for large diameter trees for nesting and for cover Estimates of nesting golden eagles in Humboldt County, drawn from over 10 years of surveys (2001-2012) for timber harvest plans on Green Diamond Resource Company (GDRC) and Humboldt Redwood Company (HRC) lands, determined up to 17 nests existed, as of 2012. Information from a sample of nests on HRC land showed that all nests occurred in large Douglas-fir trees and trees had average height of 223 feet and a 72- inch diameter at breast height (Chinnici, S. et. al., 2012). Therefore, potential nesting habitat for the golden eagle appears to be synonymous with NSO high quality nesting/roosting habitat; given this, no nesting habitat exists in the immediate vicinity of the project areas as the nearest and best NSO nesting habitat is over two (2) miles away from the project area (See NSO discussion above).

The nearest documented nest occurrence of the Golden Eagle is over seven (7) miles to the west of the project area in the Meyers Flat Quad on the south side of the Eel River. Demonstrating predictable nesting selection, the nest tree is described as a Douglas-fir (68" dbh, 72' tall, broken-top), located in old growth (80+ years) Douglas-fir /tan oak stand. The nest, known as the Sonoma Creek or Sonoma nest, is recorded as active in 2003. The second closest documented nest (9.5 miles southwest of the project) has a recent documented nest occupation (one (1) chick in 2007) (CNDDB, 2020).

There are no known nest sites in the project area or immediate vicinity and the lack of large diameter trees and old growth forest precludes the project area from being suitable or optimal nesting habitat.

Foraging

A strong pattern of foraging habitat within a 1.8-miles radius of the nest tree has been reported for Humboldt County (Chinnici, S. et al., 2012). A study in Idaho focusing on habitat selection and use found that the breeding ranges had a maximum average of 2.8 miles (4.5 km) (Marzluff, J. M, et al, 1997); it is generally understood that Golden Eagles constrict travel during breeding season. Because nesting has not been documented within seven (7) miles and suitable nesting habitat is not likely within 2.3 miles from the project, foraging by nesting pairs is not likely to be present in the project area during the spring and summer while breeding pairs are nesting and tending to young.

General foraging territories of Golden Eagles in Northern California a have been known to occupy up to 48 square miles (CDFW, 2019). Therefore, foraging in the project area during project spring and summer is possible if there is a nonbreeding bird present; foraging in the project area by adult birds or independent young is possible during the fall and winter.

Observed Occurrences Within the Project Area

Because the project location exists in a large contiguous ownership and has not been surveyed for special status species, surveys for Golden Eagle occupancy were performed. Surveys were timed to capture the most visible period of breeding, the courtship period in which adult eagles perform aerial displays (Driscoll 2010, Pagel et al 2010). Two (2) survey stations were visited two (2) times for a duration of four (4) hours each. This resulted in 16 total survey hours. Surveys were performed on February 4th, 5th and February 8th in the mornings during periods of dry, clear weather. Despite the parcel appearing to have optimal GOEA foraging habitat, there were no GOEA or bald eagle detections at the project parcel. The most commonly observed species was the red-tailed hawk (RTHA), which was observed pair soaring on multiple occasions, suggesting courtship. The survey report, maps, forms and CNDDB accounts are available in Appendix B.

Short Term Project Impacts - Construction

The construction of the infrastructure portion of the cannabis operation (grading, road work, excavation for septic and the alternative power system, and building of the Multi-Use Building) is considered a short-term disturbance meaning it will take place over a relatively short set amount of time and it will not reoccur. Construction equipment noise levels will vary depending on the equipment being used (Table 6) and is expected to be completed over 16 weeks. Construction will be performed during daylight hours only.

Direct Effects: No significant direct effects expected. The project will not impact nesting habitat. There are no known occurrences of Golden Eagles in the vicinity of the project (Appendix B) and given the known nesting and foraging preferences of the Golden Eagle in Humboldt County (similar to that of NSO), the Eagle is not likely to establish a new nest within 2.3 miles of the project. Additionally, because breeding pairs tend to reduce foraging to an area near the nest, it can be determined that project construction would not impact breeding pairs were they to move into the area.

The construction could impact other, non-breeding eagles if present. If non-breeding eagles are foraging in the area during construction when heavy equipment is used, it is possible that the eagles will be deterred from utilizing the impacted area. However, the disturbance will be equivalent to common rural property maintenance - the rebuilding of a burned down barn and improvements to existing ranch roads and stock ponds. These types of disturbances are short term and common and are therefore not considered significant. The construction elements that could disturb the potential foraging of golden eagles to an extent greater than that of general property maintenance would be the trenching for septic and the alternative energy system, the grading for the pond and the rainwater catchment tank. All earthwork is expected to take a maximum of three (3) weeks.

At a distance over 1000-feet away from the new construction area (Figure 5a and 5b), the construction noise will be less than 60dBA (refer to Table 6). Removing these areas of significant noise (144 acres or 0.22 square miles if construction occurs at both locations concurrently), will have a less than significant adverse impact on potential eagle foraging. As mentioned above, the Golden Eagle can range up to 48 square miles in northern California. The new construction area that will experience noise above 60dBA constitutes less than one percent (1%) of an eagle's possible territory and has a duration of 3, non-consecutive weeks.

Indirect Effects: No indirect effects expected.

Determination: No Impact.

Ongoing Activity Impacts - Cannabis

The project will not use any rodenticides and lights in the propagation greenhouses will be shielded to prevent light pollution on the natural landscape. Noise and human presence could impact foraging of Golden Eagles in the area.

Direct Effects: No significant direct effects expected. The project will not impact nesting habitat. Noise and human activity could impact Golden Eagles *if* present. Currently, there are no known occurrences of Golden Eagles in the vicinity of the project (Revised Biological Report, Golden Eagle Survey Report Appendix B), and given the known nesting and foraging preferences of the Golden Eagle in Humboldt County, the Eagle is not likely to establish a new nest within 2.3 miles of the project and breeding pairs tend to reduce foraging to an area near the nest, it can be determined that ongoing project operations will not impact breeding pairs.

Project operations could impact foraging of non-breeding eagles, that could utilize the area. It is possible that eagles will be deterred from utilizing the project area when generators are running (Phase I), and/or when people are outside working. The exact nature of the disturbance is hard to quantify due to individual animal preferences, as there are instances of eagles nesting near residential homes and highways (Thelander, C. G., 1974) as well as plentiful anecdotes of eagles flushing from perches at the approach of a car. To provide a worst case scenario quantification of the amount of foraging land that will be removed, this analysis will use the total cannabis footprint as the amount of land that will be impacted. The possible impacts of generator noise are not relevant as the generators produce noise that is under 50dBA at under 50-feet away (Figures 8); as such, they are almost entirely included in the footprint. As described in Table 1, the total cannabis footprint is 8.9 acres (0.014 square miles), If a non-breeding

eagle's foraging territory is approximately 48 square miles, then then removal of the project footprint would result in the removal of approximately 0.03% of an eagle's possible territory. Adding an additional acre to account for primary traffic and activity areas near the Multi-Use Building would not change the figure in a significant way. This worst case scenario of foraging removal shows that the project, while humans are present, will remove potential foraging habitat for non-breeding eagles, but that the amount of area impacted is less than significant.

Indirect Effects: No indirect effects are anticipated.

Determination: Less Than Significant impact. The long-term impacts to nesting golden eagles in the vicinity will be minimal, given that there are no known occurrences in the vicinity and recent courtship season surveys resulted in no observations (Appendix B), and because they are unlikely to occur in the project area due to nesting preferences (and by association, expected foraging ranges). If Eagles begin to use the area for foraging, project operations, while humans are present, could remove 0.03% of potential foraging habitat (in the context of a typical 48 square mile range).

Cumulative Impacts

Because the project will not impact the nesting or foraging of breeding pairs, and because the nonbreeding foraging will be reduced by only 0.03% of the typical eagle range, the project will not have any cumulatively impactful adverse effects on the Golden Eagle. This project is set in a parcel of over 1000 acres that is, along with other holding by the owner, bound, by contract, by the Williamson Act. This contract limits development to agricultural development and helps define the land as open and natural which will contribute to habitat preservation. The project is, itself, not adding permanent new structures apart from the 1,000,000 gallon rainwater catchment tank that is proposed. Therefore, this project, while it may deter foraging by non-breeders during operations (project will not operate during winter months), will not contribute to significant impacts in terms of permanent foraging habitat loss. **Less than Significant.**

Northern Goshawk

Regulatory Status: The Northern Goshawk is a State Species of Special Concern.

Habitat Requirements and Natural History: Hunts primarily in wooded areas and can establish territories of 0.5 square miles to 15 square miles (CDFW, 2019); breeding ranges are average only 10 square miles (Keane, J.J., 2008)). Uses snags and dead-topped trees for observation and prey-plucking perches. Feeds mostly on birds, from robin to grouse in size. Small mammals, of squirrel and rabbit size, often taken. Prey caught in air, on ground, or in vegetation, using fast, searching flight, or rapid dash from a perch. Uses mature and old-growth stands of conifer and deciduous habitats interspersed with meadows, other openings, and riparian areas required. Nesting habitat includes north-facing slopes near water and often the Goshawk chooses the densest parts of forest stands near openings for nesting. In most cases, the canopy cover around the nest tree is usually >60%-100% (Shuford, W.D. and Gardali, T., 2008). This species uses old nests, and maintains alternate sites. In northern California, this species begins breeding in June with an incubation period of 36-41 days; young fledge at around 45 days and are independent often by 70 days. (CDFW, 2019).

Potential for Occurrence within the Project Area: The Northern Goshawk, known as a bird of the "wild forest," (Cornell Lab, 2019), will likely utilize larger, denser forested areas for nesting as discussed above. The nearest available habitat that offers mature old-growth forest is 2.3 miles away, synonymous to the NSO habitat in terms of tree size and cover preferences; this species is unlikely to nest in the immediate project area. However, because hunting, while most common in mature and old growth forests with dense canopies and open understories, also occurs on edge habitats, and because the Northern Goshawk, can have a territory that extends up to 10 square miles during breeding season, it is possible that the Northern Goshawk could forage in the project area.

Short Term Project Impacts - Construction

The construction of the infrastructure portion of the cannabis operation (grading, road work, excavation for septic and the alternative power system, and building of the Multi-Use Building) is considered a short-term disturbance meaning it will take place over a relatively short set amount of time and it will not reoccur. Construction equipment noise levels will vary depending on the equipment being used (Table 6) and is expected to be completed over 16 weeks. Construction will be performed during daylight hours only.

Direct Effects: No significant direct effects expected. The project will not impact nesting habitat. The Figure above, Figure 5a and 5b shows the environment in the immediate vicinity of the construction area and the area where construction noise will be above 60 dBA. In general, if there is raptor nesting habitat in the area and construction were to take place during breeding or nesting, the habitat area would undergo preconstruction surveys to account for any nesting birds within 1000-feet of the possible disturbance. Therefore, it can be assumed that any suitable nesting habitat outside of this 1000-foot radius of the impacted construction noise area would be outside of the scope of the potential disturbance by the project construction. The forested areas nearest the proposed construction, the area to the south of the construction zone on Sherman Flat and south of the pond site is relatively sparse and not extensive enough to support Goshawk nesting given the preferences discussed above. No impacts to Northern Goshawk nesting sites will occur as a result of project construction.

Foraging by Northern Goshawk is possible, though unlikely given that the open and interspersed forest/grassland habitat that is occupied by the project is not optimal foraging habitat; According to a USDA Forest Service literature Review for the Fire Sciences Laboratory of the Rocky Mountain Research Station, "ideal foraging habitat includes space under the canopy to allow for flight, abundant trees perches, and available prey Preferred perches while hunting are low (usually <3 feet (1 m)), bent-over trees or saplings. Plucking perches where northern goshawks consume prey are usually located in dense vegetation below the main forest canopy and are often upslope and fairly close to the nest in the breeding season" (Stone, K. R., 2013). Therefore, while it is possible that the Northern Goshawk, if present, could use the area for foraging. A short term removal of non-prime foraging habitat due to limited construction noise impacts will have a less than significant impact on foraging Goshawks.

Indirect Effects: No indirect impacts are anticipated.

Determination: No Impact.

Ongoing Activity Impacts - Cannabis

Initial Study, Blocksburg Family Farms, LLC. Humboldt County APN: 217-471-001 PLN-12265-CUP *Direct Effects*: No significant direct effects expected. The project will not impact nesting habitat because the Northern Goshawk is not likely to nest within 2.3 miles of the project due to a lack of suitable nesting habitat. As described above, it is possible that the goshawk could use the denser canopy areas adjacent to the project for foraging. In this case, as a daylight hunter and a raptor sensitive to humans, the goshawk could be deterred from using the area due to project noise and a human presence.

The project noise constitutes limited fan and generator noise. Generators will only be present during the first phases of the project; they will produce under 50dBA at less than 50-feet away which means that generator noise will generally be limited to within the project footprint. Fan noise will be ongoing throughout all phases of the project. Fans noise is under 50dBA at within 10-feet of the propagation greenhouses. There is also ongoing (all Phases) noise from employees talking; These noise levels are very low and limited to the project footprint. As described in Table 1, the total cannabis footprint is 8.9 acres (0.014 square miles) and less than 1% of the Northern Goshawk's nesting territory (average of 10 square miles). Adding an additional acre to account for primary traffic and activity areas near the Multi-Use Building would not change the figure in a significant way. In this worst case scenario, where all human presence results in a total loss of foraging territory, the area that the project impacts is still less than 1%. This small percentage, given the large acreage of the project parcel (1230 acres) and the lack of current occupation of the area by the Goshawk mean that this potential reduction of potential foraging habitat is less than significant.

Indirect Effects: No indirect effects are anticipated.

Determination: Less than Significant Impact

Cumulative Impacts

As discussed above, the project area offers no potential nesting habitat for the Northern Goshawk, though it offers possible, but not ideal, foraging habitat. The project will, seasonally, have employees that are outside and visible to foraging raptors that might be utilizing the forest edges. Goshawks, like Golden Eagles, tend to be sensitive to the presence of humans on the ground, prompting special spatial and temporal protections recommendations of nest sites to prevent flushing and nest abandonment (Richardson & Miller, 1997); however, the specific impacts to foraging as a result of human activity is not clearly understood. Some species show a shift in home ranges due to disturbances, but it is habitat typing and prey abundance that are the current key indictors in evaluation of species threat and success (Anderson, D. E. et al, 2003), which means that, at this time, because the project is not directly disturbing potential nesting habitat or compromising forest type or prey abundance (no trees will be removed and insecticides will be sulfur that is sprayed on effected plants only), that project will not have a significantly cumulative impact. Less than Significant.

Cooper's hawk

Regulatory Status: The Cooper's hawk is on the CDFW Watch List.

Habitat Requirements and Natural History: Breeds March through August; peak activity is May through July. Often uses patchy woodlands and edges with snags for perching. Hunts in broken woodland and habitat edges; catches prey in air, on ground, and in vegetation. Often dashes suddenly from perch in

dense cover and pursues prey in air through branches. Sometimes runs prey down in dense thickets. Uses cover to hide, attack, and approach prey. Dense stands with moderate crown-depths used for nesting; usually in second-growth conifer stands or deciduous riparian areas near streams. Foraging and nesting usually occur near open water or riparian vegetation. CDFW, 2019

Potential for Occurrence within the Project Area: Project areas are in open grasslands directly adjacent to patchy forested areas. The edge habitats provided by interspersed forested patches are ideal hunting for Cooper's hawks. Nesting in close vicinity to the project area is not expected.

There is a paucity of empirical studies of Cooper's hawk habitat use and home ranges in California, despite declining populations observed in western portions of their range. A telemetry study in in Orange County measuring home range and habitat use of adult male Cooper's hawks in urban and natural areas found they used forested habitats more often than expected and used edges and open fields less than expected compared to availability. In this southern California setting, Cooper's hawks nesting in natural areas used coast live oak and riparian habitat more often than expected. Specifically, the coast live oak habitat often occurred in association with riparian areas, suggesting this species' strong association for riparian woodland vegetation (Chiang, S. N., et al, 2012).

Given this association, optimal nesting habitat in the vicinity of the project areas is most likely more proximate to larger, more well developed riparian areas of Larabee Creek, and the Eel and Van Duzen Rivers, Otherwise, tree densities associated with smaller drainages in the area appear too sparse (generally less canopy cover and less established riparian vegetation (i.e.: Alder)).

Also, because the average home range reported for this species from other areas of the US averaged from 500 to over 700 acres (CWHR 2019), it is assumed that if a Coopers Hawk pair is present in the area of the project, this pair would first choose to nest in the most optimal habitat available in their range. The most optimal habitat is present in the larger riparian drainages of Larabee Creek, and the Eel and Van Duzen River.

In addition, Cooper's hawks have been reported to be tolerant of human presence and habitat alteration (Rosenfield, R. N., et al. 1992) with a level of reproductive successes in urban environments that has surpassed, in at least one study, natural nest settings (Chiang, S. N., et. at., 2012); overall, the presence of humans and human activity in an area is not expected to displace hawks that are nesting in the vicinity of the project areas. According to one study of 18 nests in New Jersey,

Short term Project Impacts - Construction

The construction of the infrastructure portion of the cannabis operation (grading pond, road work, installing electrical lines, and building greenhouses and buildings) is considered a short-term disturbance meaning it will take place over a relatively short set amount of time and it will not reoccur. Construction equipment noise levels will vary depending on the equipment being used and is expected to be completed over 16 weeks, with heavy equipment limited to around 3 weeks.

Direct Effects: This species nests in the forested areas where no direct project impacts are occurring. No nesting habitat will be removed. Habitat within 1000-feet of the construction area (where noise levels from construction will be greater than 60dBA; Table 6, Figure 5a and 5b) is not likely to host nesting

birds as the streams are seasonal with sparse riparian vegetation (McMahon Creek to the north is a blue line, Class I stream, but is likely intermittent near the headwaters on the project parcel). Similarly, to the south of the pond site is a tributary to Cooper Creek. Because noise impacts are of short duration and because hawks are not likely to nest in the area, impacts to nesting and forging hawks are expected to be

Less Than Significant.

Indirect Effects: No indirect Impacts

Determination: Less Than Significant.

Ongoing Activity Impacts – Cannabis

Direct Effects: As discussed above, the project includes ongoing project related noise that could have some impact on raptors. The project noise constitutes limited fan and generator noise. Generators will only be present during the first phases of the project; they will produce under 50dBA at less than 50-feet away which means that generator noise will generally be limited to within the project footprint. Fan noise will be ongoing throughout all phases of the project. Fans noise is under 50dBA at within 10-feet of the propagation greenhouses. There is also ongoing (all Phases) noise from employees talking; These noise levels are very low and limited to within the project footprint.

The Cooper's Hawk, as it has demonstrated successful reproduction in urban environments, is not expected to suffer adverse impacts to foraging if in the area as a result of project related noise. Nesting is not expected in the area near the project, as more optimal riparian habitat exists nearby.

Indirect Effects: No Indirect Impacts.

Determination: Less than Significant Impacts

Cumulative Impacts: As discussed above, the project area offers no optimal/preferential nesting habitat for the Cooper's Hawk, though it offers foraging habitat. The project will not physically remove a significant amount of foraging area as the new construction is limited to the 21,904 sq. ft. of the rainwater catchment tank; the proposed agricultural operations and the pond will be in ground and outdoor, thus allowing the natural predator and prey relationships to continue without significant or permanent interference. There are many anecdotes and studies that frequently cite the permissive nature of Cooper's Hawks among raptors (Hennesy, S. P., 1978). The Cornell Ornithology Lab has even posted instructions on how to get cooper's Hawks to stop preying on song birds at backyard feeders (allaboutbirds.org). The clear implication of which is that foraging is not expected to retract in any significant or significantly cumulative manner due to nearby human activity. The work that cites Coopers as needing protection from human disturbance (Richardson and Miller, 1997) implies protection from habitat disturbance as it is built on only study composed of a collection of nest observations and documentation of habitat clear cuts and housing developments (Bosakowski, T.R. et al, 1993). Interestingly, two (2) of the six (6) cases presented were indicative of high levels of tolerance for human noise and presence by nesting Cooper's Hawks (the other cases did not clearly indicate success or failure) - in one example, a chainsaw was operated (clear cut operation) within 100m of an incubating female; the nest fledged successfully. The project will not cut trees or remove a significant amount of foraging area. The project will not have a cumulatively considerable impact on Cooper's Hawks. Less Than Significant.

Fisher

Regulatory Status: The west coast population of fisher is a Federal and State Proposed Candidate Threatened species, and a State Species of Special Concern.

Habitat Requirements and Natural History: This species is found in forests with intermediate to large trees in coniferous forests and deciduous riparian habitats with greater than 50 percentage canopy closure. Important features include large tree/snag cavities, hollow logs, rock areas, or shelters provided by slash or brush piles for reproduction and cover. Fishers are generally associated with large, unfragmented blocks of mature conifer forest, preferring habitats with closed canopies and structural complexity near the forest floor.

Riparian stands dominated by Douglas fir (Pseudotsuga menziesii) are important to fishers in the West (Powell, R. A., et al, 2003). Riparian habitats are also important and may be used as travel corridors between suitable habitat patches. Fishers avoid open habitats such as grasslands and white oak woodlands. Rest sites are rarely reused, which means that many structures must be well-distributed throughout a fisher's home range, which can be as large as 22 square miles. (NPS, 2017)

Denning for this species is typically complete by late spring, with young born February through May. Young stay with females through autumn. Streams are an essential component of fisher habitat, particularly in regard to rest sites, which are especially important in areas that experience hot, dry conditions. Like the Humboldt marten, but at nearly twice the size, fisher are mesocarnivores that are active mostly at night or near dawn and dusk (crepuscular). This species also avoids non-forested areas but may have less potential for predation when utilizing openings due to its larger size. (CDFW, 2018).

Potential for Occurrence within the Project Area: The parcel may have suitable denning habitat with adequate-sized trees or down logs in the area but none were observed in the general vicinity of the projects. Further, the forested portions of the parcel in the project areas may lack the high canopy cover and dense understory this species seems to prefer, even in the watercourses where understory vegetation is expected to be most dense. For the purpose of this analysis, the nesting/roosting habitat requirements of the northern spotted owl, is synonymous with foraging and denning habitat requirements of the fisher.

As all recorded NSO activity, attributed to forest composition, is over 2 miles away from the project area, the assumption is that optimal denning habitat is not in the project area. Due to the large range of the fisher, the project parcel may host fishers as they forage and travel the riparian corridors, but the grassland development that the project proposes is not of immediate use to the fisher as denning or foraging habitat.

Ongoing Activity Impacts – Construction

As Fisher are known to be most active at dawn and dusk and because the limited construction activity proposed by the project will take place during daylight hours, construction activity (noise) will not impact Fisher that may be traveling through the area.

Direct Effects: No direct effects anticipated. *Indirect Effects:* No indirect effects anticipated. *Determination:* **No Impact.**

Initial Study, Blocksburg Family Farms, LLC. Humboldt County APN: 217-471-001 PLN-12265-CUP

Ongoing Activity Impacts – Cannabis

Direct Effects: The greatest threat to this species with regards to cannabis cultivation is the use of rodenticides, particularly anticoagulant rodenticides, for the management of perceived pests in the project area (CDFW, 2018). Anticoagulant rodenticides lead to direct impacts on the species by contributing to animal mortality. As planned, no rodenticides of any kind will be used by the project for pest management. The project will not remove denning or foraging habitat.

Project noise will be limited to the project footprint during the first phases (generator use) and contract to the immediate (10-ft) vicinity of noise sources during Phases III (to some extent) and IV (10-ft of propagation fans and immediate vicinity of employees). Noise is not expected to have any impact on Fisher.

If the alternative energy system is not running by Oct/Nov of Phase III, the project will contribute noise to the area at night during the weeks that the Honda EU7000iS generator will be used to power the fans and dehumidifiers in the Multi-Use Building. With attenuation from the generator shed and by virtue of distance, the noise from the generator the nearest conifer stand (800-feet to the south) will be less than 23dBA; at the nearest major riparian corridor, McMahon Creek (approximately 1,500-feet away), the noise level will be imperceptible (Table 15). These levels are at the approximate value of nighttime ambient levels for a rural area. Given the low decibel levels, the temporary nature of the generator use, and a lack of current known occupation of the area by Fisher, the impact is expected to be less than significant. See section 4.13 for more information.

	Distance (feet)	23	46	92	184	368	736	1,472
Honda EU 7000 iS	Decibels (dBA)	53	47	41	35	29	23	17

Table 15. Estimated Honda EU7000iS generator noise	(dBA)) with distance and barrier attenuation
Tuble 15. Estimated Honda EC / 00015 generator honse	(uD11	, with distance and barrier attendation

Light escape from propagation greenhouses will be eliminated by the use of blackout tarps. These will be used from at least one (1) hour before sunset to at least one (1) hour after sunrise. As the fisher is most active at night and during dawn and dusk, the use of blackout tarps will ensure that the propagation greenhouses do not contribute to an indirect disturbance. The Multi-Use Building will have low light, shielded lighting for security reasons only that are located above entrances to the building. The light is expected to impact the immediate area in front of the entrances only. As such, the light is not expected to adversely impact Fisher foraging or use of the area for travel.

The project will not remove trees from the parcel. As described above, trees, especially along streams provide important cover for the fisher that is needed as the fisher uses riparian areas as travel corridors and as rest areas. The riparian habitats onsite will be protected as all riparian setbacks, established by the SWRCB and the county of Humboldt, will be observed.

Indirect Effects: No indirect impact anticipated.

Determination: While the project may create noise at night for a short duration during the first phases of

the project, the noise level is expected to be under 27 decibels by the time the sound of the generator reaches the potential travel corridor or foraging ground of the fisher. The impact is temporary and **less than significant**.

Cumulative Impacts

This project will not remove either directly, or indirectly, fisher denning or foraging habitat. There is some potential for temporary disturbances due to the possible presence of generator noise during the night when the fisher is most active. This disturbance is likely to have a temporary and less than significant impact on the fisher that will not contribute to a cumulatively impactful effect.

American Badger

Regulatory Status: The American Badger is a State Species of Special Concern.

Habitat Requirements and Natural History: Most abundant in drier, open shrub, forest, and grassland habitats; requires friable soils for denning burrows that are usually in areas with sparse overstory cover. Badgers are carnivores; they eat rats, mice, chipmunks, ground squirrels and gophers as well as reptiles, insects, earthworms, birds and carrion. Active day and night, Badgers are somewhat tolerant of humans, but suffer from indiscriminate trapping and the use of persistent poisons (bio accumulating) by humans to control rodents causes extensive loses. CDFW, 2019.

Potential for Occurrence within the Project Area: The project areas were surveyed by a qualified biologist (Appendix B). The survey of the project area (ideal Badger habitat of open grassland with friable soils) revealed no sign of this species, but the animal may occur in similar habitats elsewhere on the ranch that are not part of this proposed project. The parcel occurs in what appears to be optimal habitat for this species; the fact that cows have been present historically and currently should not discourage presence of badger, although there was no sign of their distinctly-shaped burrows.

Short term Project Impacts (Construction)

Direct Effects: There are no Badgers present in the project area and no badgers will be disturbed by noise that will be present during project construction. No direct effects from construction are anticipated.

Indirect Effects: No indirect impacts are anticipated.

Determination: No impact

Long term Project Impacts (Operations)

Direct Effects: The project will erect rodent fencing in to keep rodents out of the cultivation area. Doing so will eliminate the possibility that the Badger will use the project area for denning or foraging in the future. As there were no signs of Badger presence during the biological survey, the removal of the new cultivation area will have no impact on the Badger.

Another significant source of Badger mortality is road crossing mortality that is indicated as one of the major threats to the Badger as the species ranges widely and therefore cross roads often; dispersing young males have been known to travel up to 110 km (as found in Lay, C., 2008). This project will utilize

preexisting ranch roads that have low speed limits and will not be traveled at night. The project, as proposed, will not contribute to road crossing mortality.

Indirect Effects: No indirect impacts are anticipated. The use of rodent fencing will eliminate the need for rodenticides or traps that could lead to secondary poisoning and Badger mortality.

Determination: No Impact

Cumulative Impacts:

Because there were no signs of Badgers in the project area, the project will not have a cumulatively adverse impact on the American Badger. If a Badger were to return to the area, the 6 acres of new and 16,800 sq. ft. of existing fenced cultivation would not be accessible for hunting or denning; however, the only new permanent change to the landscape that the project proposes is that of the rainwater catchment tank and pond. This amount of permanent structure is not significant given that the landscape is actively grazed ranch land on a parcel of 1230 acres of similar open grassland interspersed with oaks and conifers.

Western pond turtle

Regulatory Status: The western pond turtle is a State Species of Special Concern.

Habitat Requirements and Natural History: A thoroughly aquatic turtle of ponds, marshes, rivers, streams and irrigation ditches, usually with aquatic vegetation and below 6000 feet elevation. This species needs basking sites and suitable upland habitat (sandy banks with vegetation, open forest with moderate understory vegetation, tall grass). Eggs are laid from March to August depending on local conditions. The incubation period for eggs is approximately 80 days. (CDFW, 2000). Most nests will be within 100m/330ft of the aquatic habitat and all nests will be within 200m/660ft (Rosenburg, et. al, 2009; Reese, D.A., 1998). According to the 2009 Conservation Assessment of the Western Pond Turtle in Oregon (Rosenberg, D. et al), sponsored by the Bureau of Land Management (BLM), the Forest Service, and other agencies, the most salient threats to this species are: loss of wetland and adjacent terrestrial habitat, elevated predation, road mortality, collection of western pond turtles and release of non-native/invasive turtle species, recreation (direct human) disturbance. As discussed above, In a 2004 synthesis of current research, the Federal Highway Administration reviewed noise impacts on wildlife. For amphibians and reptiles, roads with low traffic volumes (country roads) and lacking vehicles with high sound potential (95dB; i.e.: motorcycles) had a physical impact (mortality) on species, but, unlike busier roads, had no direct sound related impacts.

Potential for Occurrence within the Project Area: Western pond turtles are onsite and overwinter in mud bottom of the pond (perennial wetland). Turtles could be found in the construction areas (trenching for septic and energy systems, grading/scraping for Multi-use Building and rainwater catchment tank) during nesting season (April to August); during this time, turtle will range to within 300-ft of the perennial wetland/pond. Outside of nesting, turtles will be present in the immediate vicinity of the perennial wetland/pond.

Short term Project Impacts (Construction)

Direct Effects: Development will occur over 150 feet from the wetland and pond habitat. At this distance, noise from construction equipment (Table 6) will be less than 84 decibels. While is possible that western

pond turtles may have an adverse reaction to the noises associated with heavy construction equipment if they are over 95dB (FHA, 2004), research suggests that turtle ears are adapted for underwater hearing and have poor sensitivity to sound; they may not even perceive airborne sound until around 60 dB (Christensen-Dalsgaard, J. et al., 2012). In one study, turtles (yellow blotched map turtles) were more impacted by the proximity of anglers in boats than the proximity of jet skis (Moore, M. & Seigel, R., 2006). This project will not employ the use of any impact drivers, jack hammers, or other impact equipment that would cause extensive ground vibrations or decibels that reach over 95dB in the vicinity of the pond. Heavy equipment for construction will be limited to dump trucks, grader/scraper, excavator, dump and concrete trucks; earthwork for the Multi Use Building will occur over a period of 1-2 weeks. The leveling/grading and pouring of concrete for the metal processing building will take place during a different time (see section 2.8) and last for approximately 1-week. Because the project will not produce significant vibrations during construction or project operations and because turtles are not particularly sensitive to noise, direct impacts to the western pond turtle from noise will be less than significant.

Construction may have adverse direct impacts on turtles if occurring during the nesting period as the construction areas are located within the typical range of a nesting turtle (the Multi-Use Building is located 300-feet from perennial water source). If the project construction occurs during the potential nesting period (April to August), mitigation in the form of pre-construction surveys will be required. A qualified biologist will survey the area for transitory turtles and turtle nests. If the biologist discovers turtles or nests, the biologist will take appropriate steps, including contacting CDFW and stopping all construction work until an appropriate action and/or protection buffer has been established.

Indirect Effects: No indirect impacts are anticipated.

Determination: Less than Significant with Mitigation Incorporated

Long Term Project Impacts (Operations)

Direct Effects: The most immediate potential impacts from this project on western pond turtles are the potential for road mortality and human disturbance. Unlike noise, these threats are specifically mentioned in the 2009 Conservation Assessment.

Road mortality will be addressed via a speed limit. The project speed limit of 10 mph, important as a dust reduction measure for outdoor cannabis, will be essential for limiting potential impacts to turtles that may be on the road. Lastly, the number of vehicles on the road itself near the perennial wetland will be limited to a maximum of 6.25 vehicle per day (See Transportation for details). This agricultural project with low number of vehicles present will not contribute significantly to road mortality of western pond turtles.

The other most significant disturbance to turtles that is commonly discussed is disturbance from human recreation activities. These disturbances are described as approaching bicycles, people walking or fishing (from boats and shore) and other close proximity direct disturbances of the turtles while basking or leaving the water. The nature of the impact is basking abandonment or delays in nesting; all of which, if enduring, could lead to a lack of sufficient thermoregulation, poor overall fitness, and species decline (Nyhof, P. 2013; Rosenberg, D. et al, 2009; Moore, M. & Seigel, R., 2006). This project will have maximum of 25 employees onsite during the peak labor seasons (harvest) (Phase II/III). The majority of employees will be working within the proposed cultivation area on Sherman Flat. This area will be fenced and no incidental trespass into the wetland buffer or wetland/pond will occur. During break times, the proponent describes employees as seeking shade in the form of a tent provided near the work area or trees. While this project is not a recreation destination, the project will add signage to their project that

will inform all visitors and employees to the site that the area is an environmentally sensitive area and no entry into the wetland/pond area is allowed. Sign posted at the boundary of the setbacks will ensure that the project will not contribute significantly to basking abandonment or delays in nesting; there will be not significant impacts to the western pond turtle as a result of disturbance from humans.

Indirect Effects: The project anticipates no changes to the nearby aquatic environments during construction. There will not be increased sedimentation, temperature change or water volume as a result of the project operations. No trees will be removed, dust will be controlled, and the projected runoff from the impervious surfaces of the rebuilt barn (Multi-Use Building) and general construction will be managed. This includes all recommended drainage management of the Multi-Use Building, seeding of all bare soils after construction is complete, graveling of the access road and spur, as well as the use of hay and cover crops. The project also has low slopes and large breaks of grass between most riparian and wetland areas and proposed and existing project components. See Hydrology and Water Quality for more details. No indirect effects are anticipated

Determination: Less than Significant Impact with Mitigation Incorporated.

Mitigation:

<u>Mitigation Measure- Biological 1</u>: If construction takes place during the nesting season for *Western Pond Turtles* preconstruction surveys by a qualified biologist will be conducted. If turtles are found in the construction area, they will be left in place (not handled) and construction activities will stop in the vicinity of the turtle until it leaves the area. If nests are found, a 200-foot no-work buffer will be established. Often CDFW considers specific local factors when making buffer size decisions and will be consulted if nests are found. Nest buffers will remain in place until turtles have hatched and left the nest. If work takes place outside of the nesting season, no surveys are necessary.

<u>Mitigation Measure- Biological 2:</u> As an additional precaution, if the construction takes place during nesting season, the qualified biologist onsite will provide a short onsite training to construction employees that will be working in the area and may encounter turtles after the preconstruction survey. The training will be successful if after the training, the employees will be able to (1) identify by sight, a Western Pond Turtle, (2) know the appropriate activity buffer to provide the turtle, and (3) know when to resume construction work in the area where the turtle was found.

<u>Mitigation Measure- Biological 3</u>: The project will install permanent, all-season signs that describe wetland and pond setback areas as an Environmentally Sensitive Area (ESA). Signs will have a clear mandate for 'no entry.' Because the proposed six (6) acres of cultivation area will be fenced, the west side of the wetlands and pond will not be directly exposed to intrusion by humans. The east side of the pond and wetlands faces the proposed Multi-Use Building, a future construction site and hub of project activity; the eastern side of the wetland/pond is therefore more likely to see increased human and vehicle intrusion. On this eastern side, the project will install a minimum of six (6) signs that demarcate the riparian area setbacks. The signs will be installed prior to construction at which point they will be flagged to ensure that they are seen by construction crews. Signs will be placed along road borders and/or wetland setback boundaries in such a way that the potential for wetland damage is prevented. Alternatively, the project can choose to install split rail fencing (or an equivalent natural material barrier) in 6 to 10-foot lengths to deter human intrusion into the sensitive area. Sign or fence length locations will be identified by a qualified

biologist prior to project construction. The qualified biologist will have the authority to require additional signs.

<u>Mitigation Measure- Biological 4:</u> To ensure that Western pond turtles are not adversely impacted by vehicle traffic, the project will enforce a 10mph speed limit on the unnamed project access road. Before construction begins, the project will post at least two (2) 10mph speed limit signs: once to inform eastbound drivers entering the access road from Alderpoint Rd. and once to inform westbound drivers leaving the Multi-Use Building and returning to the Alderpoint Rd. intersection. The speed limit signs will be posted at a height of five (5) feet above the ground and clearly visible to oncoming traffic. The project speed limit will be enforced by the project proponents as dust reduction is critical for cannabis plant health. Humboldt County Planning and Building, Cannabis Services Division will ensure that the speed limits have been posted as described.

Cumulative Impacts

The aquatic and riparian environments in and near this project will not be impacted. Increased water runoff from impermeable surfaces will be managed to limit sediment mobilization and trap stormwater runoff (See 4.10 Hydrology and Water Quality). The addition of 'no entry' signage, preconstruction crew education and surveys, and a low project speed limit will ensure that the western pond turtle population at Sherman Flat will continue to thrive. The project will not contribute to cumulatively significant adverse impacts to the Western Pond Turtle.

Northern red-legged frog

Regulatory Status: The northern red-legged frog is a California species of special concern.

Habitat Requirements and Natural History: Humid forests, woodlands, grasslands, and stream sides in northwestern California, usually near dense riparian cover. Generally near permanent water, but can be found far from water, in damp woods and meadows, during non-breeding season. Breeding season begins in January, and tadpoles develop into froglets from May through July.

Potential for Occurrence within the Project Area: Northern red-legged frogs could potentially be present in McMahon creek to the north of the project area, though habitat was not optimal and no life state of the amphibian was observed. Occupation of the wetlands/pond on Sherman Flat is not likely due to the presence of the Western Pond Turtle, as the turtles consume amphibian eggs and larvae.

Short term Project Impacts (Construction)

Direct Effects: No direct effects are expected, as construction will not impact waterways or wetland habitats; all SWRCB setbacks to these are observed (Figure 14a-c, 18). Neither noise, nor lighting are documented as elements that could be expected to disturb the Northern red-legged frog. Dust and erosion control measures and adherence to SWRCB (and Humboldt County) setbacks and BMPs will prevent the degradation of the riparian areas potentially inhabited by the frog. This includes seeding of all bare soils after construction is complete. See Hydrology and Water Quality for more details.

Indirect Effects: None.

Determination: The project anticipates no changes to the nearby aquatic environments. The Northern Reg Legged Frog was not observed by the surveying biologist in the possible habitat of McMahon Creek. It is determined that the project will have **No Impact** on the Northern Red-Legged Frog.

Ongoing Activity Impacts (Cannabis Operations)

Direct Effects: No direct effects are expected, as the project footprint and activities will not impact any riparian or wetland areas. All protection setbacks will be carefully observed (See Hydrology and water quality, Section 4.10). Neither noise, nor lighting are documented as elements that could be expected to disturb the Northern red-legged frog. The riparian habitats in the area will not experience significant negative impacts from the project. There will not be increased sedimentation, temperature change or water volume as a result of the project operations. No trees will be removed, dust will be controlled, and the projected runoff from the addition of impervious surfaces will be managed with reseeding, the addition of gravel to road surfaces, and the use of hay and cover crops during and after the planting season. The project also has low slopes and large breaks of grassland between riparian areas and proposed and existing project components.

Indirect Effects: None.

Determination: The project anticipates no changes to the nearby aquatic environments. It is determined that the project will have **No Impact** on the northern red-legged frog.

Cumulative Impacts

The aquatic and riparian environments in and near this project will not be adversely impacted by the project. Increased water runoff from impermeable surfaces will be managed to limit sediment mobilization and trap stormwater runoff among other reasons. The project will not contribute to cumulatively significant impacts to the Northern Red-Legged Frog.

Townsend's Big-eared Bat

Regulatory Status: The Townsend's big-eared bat is a California species of special concern.

Habitat Requirements and Natural History: Found throughout California in a wide variety of habitats. Roosts in the open, hanging from walls and ceilings. Roosting sites are a limiting factor as they prefer abandoned human structures and old growth trees, but are extremely sensitive to human disturbance. This species is a moth specialist. According to a report on Townsend's Big-eared Bat prepared for the USDA FS, bats in California avoid open fields and prefer to forage along forested and riparian habitat edges (Gruver et. al., 2006). Specifically, "In California, both males and females foraged along the edges of riparian vegetation dominated by Douglas-fir, California bay, and willow species" and avoided open grasslands when traveling and foraging (Fellers, G. & Pierson, E., 2002). Foraging activity peaks one to two hours after sunset; bats emerge to drink and forage close to the roost before expanding foraging into the vicinity (Gruver et. at., 2006).

Potential for Occurrence within the Project Area: Roosting sites are unlikely in the immediate vicinity of project as human activity, including truck driving and horse riding for ranching, is an established use. In the recent past (last decade), the burned down barn (2019) was also utilized as a processing and storage

area for cannabis. Logging in the vicinity, while infrequent (1998; THP 1-98-134-HUM), has impacted the immediate area around the proposed and existing cultivation area.

Foraging, however, is likely along the riparian corridors near the existing and proposed cultivation areas if bats are roosting in less disturbed forest stands in the vicinity. There are existing, if patchy, stands of less disturbed, older forest to the north and west of the project as well as a large, mostly contiguous, extent of forest in the Six Rivers National Forest to the east (between 0.5 and 1.5 miles away).

Short term Project Impacts (Construction)

Direct Effects: Project construction will not remove any roosting habitat. Construction noise levels will not have any impact on roosting areas for the Townsend's bat as the project is not near any known or optimal roosting areas. Project construction will not impact foraging bats because construction will take place during daylight hours only; bats are nocturnal and emerge one to two hours after sunset to forage.

Indirect Effects: None.

Determination: It is determined that project construction will have **No Impact** on the Townsend's bigeared bat.

Ongoing Activity Impacts (Cannabis Operations)

Direct Effects: Ongoing project activity will not result in impacts to any roosting habitat as the project is not near any known or optimal roosting areas. Neither will the project have a significant impact on foraging habitat. According to a report on Townsend's Big-eared Bat prepared for the USDA FS, bats in California along the edges of riparian vegetation dominated by Douglas-fir, California bay, and willow species" and avoided open grasslands when traveling and foraging (Fellers, G. & Pierson, E., 2002). While there are various riparian corridors and wetland areas near the project footprint, the project observes all riparian setbacks as established by the SWRCB and has not removed and does not plan to remove any riparian vegetation. The project will have no impact on the primary foraging habitat of the Townsend's Big Eared bat.

Noise impacts on the nocturnal foraging of the Townsend's Bat are not likely in that the fan and generator noise will be well below 50dBA at the edge of (oak forest) habitat (See Figure 8 above). In addition, propagation greenhouse fans will not be run in the late evening when the bat is most active. The project may run fans for one hour after sunset when temperatures are high. Because Townsend's bats do not usually emerge from their roost until one to two (1-2) hours after sunset, the occasional use of fans after sunset to clear the air for one hour is not expected to have any impact on the Townsend's Bat.

If artificial lighting is used in the propagation greenhouses after dark, the project will use blackout tarps to eliminate 100% of the lights from the greenhouses. The only light from the project during dark hours will be security lighting at the processing building. This lighting will be shielded and have a low B.U.G. (backlight, uplight, glare) rating; it will be of a 'warm' color temperature (2400K). The lighting will impact the environment in the immediate zone in which it is located (the space below the man doors and roll up doors on the west and south sides of the processing building). Shielded security lighting in one location on the project (the processing building doorways) will not result in a significant impact on foraging opportunities for the Townsend's Big-eared bat.

Indirect Effects: None

Determination: Because neither roosting nor foraging will be adversely impacted by the development of the proposed project, the project will have a **Less Than Significant Impact** on the Townsend's big-eared bat.

Cumulative Impacts

Cumulative impacts are **Less Than Significant**. While there are other cannabis projects proposed and/or pursued in the area, no significant cumulative impact to roosting habitat or foraging habitat is expected.

Foraging habitat is known to suffer from the following (adapted from USDA FS study on Townsend's Big-eared Bat, Gruver L. et al, 2006):

- *Elimination of Forest canopy*
- Elimination/alteration of wetland and riparian habitat
- Conversion of native shrub and grasslands to urban or agricultural use

The Humboldt County CMMLUO preserves forested areas. This project and others like it (cannabis) will not eliminate forest or riparian canopy. Water quality and riparian habitat will not be negatively impacted by the project or projects (THP and other cannabis projects) in the area as these also observe riparian setbacks and stormwater management plans. The conversion of native lands to urban or agricultural uses refers to cumulative impacts on food supply. This project will convert six (6) acres of grazing land to inground cannabis cultivation. This project will impact approximately 8.9 acres and will be the only development on a parcel that is 1,230 acres in size and obligated to a Williamson Act land conservation contract. Of the 0.7% of land that the project will impact, the potential foraging area to be impacted is significantly less as foraging area is limited to the areas directly adjacent to the woodlands surrounding riparian corridors. Due to the very small impact that this project will have on the foraging and prey habitat of the Townsend's big-eared bat, any cumulative impacts from nearby projects would be less than significant.

Western Bumble Bee

Regulatory Status: The western bumble bee is a California state Candidate Endangered species.

Habitat Requirements and Natural History: The western bumble bee, *Bombus occidentalis*, was historically known throughout the mountains and northern coast of California, it is now largely confined to high elevation sites. Meadows and grasslands with abundant floral resources are the appropriate habitat for this species. Like most bumble bees, the western bumble bee is a generalist forager; however, the western bumble bee has a very short tongue and is best suited to forage at open flowers with short corollas (though it has been observed biting through corollas of plants with longer corolla tubes. Bumble bees require plants that bloom and provide adequate nectar and pollen throughout the colony's life cycle, which is from early February to late November (actual dates likely vary by elevation and local climatic conditions). Nests of this species are large relative to other bumble bee species (as many as 1,685 workers) and are primarily in underground cavities such as old squirrel or other animal nests and in open west-southwest slopes bordered by trees, although a few nests have been reported from above-ground locations (Adapted from Xerces Defenders Bombus Petition, 2018). Bumble bees locate nests preferentially near linear features (fence lines, forest borders, hedge rows) (Osborne, et al, 2008; Lye et al., 2009).

The reduction in bee abundance is attributed to the following: intensive agriculture (destruction of colonies and/or overwintering queens, pesticide use on crops, change in composition and abundance of floral resources, use of agricultural bee that introduce disease), intensive grazing (destruction of colonies and/or overwintering queens, change in composition and abundance of floral resources), climate change (overwintering queen emergence and success), and other habitat loss (Xerces, 2018),

Potential for Occurrence within the Project Area:

Occurrences of the western bumble bee in the 9-quad area are limited to five (5) mapped occurrences (CNDDB, Rarefind, 2020) and one unmapped occurrence in the McWhinney Creek quad (CNDDB Quickview, 2020). The dates from the mapped occurrences range from 1939 to 1970; the observation date of the unmapped occurrence was not available. In California the most recent confirmed reports of western bumble bee (CNDDB, Rarefind, 2020; Bumblebeewatch.org) are from 2013 and 2015; these reports consisted of multiple insects at approximately 5,300 feet elevation near Spike Buck Mountain (Grouse Mountain Quad) in Humboldt County. While these occurrences are not a comprehensive picture of the bee's current abundance, the lack of contemporary occurrences in the lower elevations supports the conclusion that the western bumble bee is no longer present in much of its historic range and is now generally found only in montane areas of its range (Xerces, 2018).

Therefore, while the project does have sloping meadows bordered by trees and west, southwest aspects, the potential for cattle impacts and the lack of any contemporary observation indicates that, while possible, the presence of the western bumble bee in the project area is not likely.

In order define project impacts, a clear determination of presence or absence was preferred. Nest seeking bumblebee queen surveys, April 15th, 2021, resulted in the capture of 3 nesting Vosnesensky queens (*Bombus vosnesenskii*) at the Sherman flat site and 1 nesting Vosnesensky queen at the proposed pond site; queens were observed performing nest-seeking queen behavior, evaluating holes throughout the project area. All individuals had yellow-faces, with yellowing banding on the T4 segment of the abdomen. All were captured, photographed, and filmed for identification, and released successfully. Reginal pollination biology specialist, Dr. Mesler of HSU was contracted to identify bees captured. No western bumblebees were observed protocol are found in the Appendix E of The Revised Bio Report (Appendix B of this document)

Short term Project Impacts (Construction)

Direct Effects: No impact. The western bumble bee is not present in the project area.

Indirect Effects: No indirect effects are expected.

Determination: **No Impact**. Because field surveys in 2021 resulted in no observations of western bumble bees, project construction will not result in direct impacts to colonies.

Ongoing Project Impacts (Operations)

Direct Effects: No impact. The western bumble bee is not present in the project area. Additionally, the western bumble bee has no known sensitivity to noise, light, vehicle use, or foot traffic. The project will apply powdered sulfur to cannabis plants as well as biological controls (ladybugs). Powdered sulfur is not

among the classes of pesticides (broad spectrum pesticides and/or neonicotinoids) that have been known to or are alleged to kill or harm bees or colonies.

Indirect Effects: No impact. The western bumble bee is not present in the project area. Additionally, this cannabis project, like all cannabis projects, does not use agricultural bees to fertilize plants for fruit/ seed set, which means that disease from agricultural bees is not a risk factor for any bees in the area. No direct impacts from ongoing project operation are anticipated.

Determination: No Impact.

Cumulative Impacts

No cumulative impacts from the proposed project on regulated species are expected. The proposed disturbance in the open meadow (Sherman Flat) for cultivation and propagation greenhouses would result in a loss of potential nesting and foraging if the bumble bee were present in the area amounting to 0.7 percent of the total parcel area. A general observation of the satellite imagery of the parcel shows that roughly half of the parcel is open grassland; therefore, the 0.7 percent of project area, all in grassland, would remove one percent of existing open grassland on the parcel. Because nest seeking queen surveys determined no presence of western bumble bee, and because total grassland habitat that will be removed will amount to approximately 1% of available habitat on the parcel, there will be less than significant cumulative impacts to western bumble bee habitat.

Migratory Birds

Regulatory Status: Fully Protected; Migratory Bird Treaty Act (MBTA, 1918) and California Migratory Bird Protection Act (AB 454, 2019).

Habitat Requirements and Natural History: The Migratory Bird Treaty Act and CA AB 454 protect a range of bird species that are based on bird families and species included in four international treaties.

Potential for Occurrence within the Project Area: In this project area, ground nesting grassland bird species are presumed present.

Short term Project Impacts (Construction)

Direct Effects: In addition to the construction of the rainwater catchment tank and pond, and excavation for septic and the alternative energy system, all grassland mowing, tilling and human activity could flush nesting birds and/or physically crush nests and eggs.

However, the probability of nesting in the grasslands is low. The project parcel is a part of a larger ownership that has been used for decades to raise cattle. The area known as Sherman Flat is grazed by cattle every year. The presence of cattle has been found to benefit some bird species (Bock, C.E., et al, 1993), but in general, it is thought that cattle have a direct and negative impact on birds that could be nesting in grasslands (USDA, Wetlands Reserve Program, 2006); Therefore, due to the use of Sherman Flat and the surrounding ranch areas for cattle grazing, impacts to nesting birds are unlikely and the project impact are less than significant.

However, because the degree of impacts on the site are unknown, the project will perform preconstruction surveys to eliminate the possibility of nest abandonment or destruction of eggs by project activities. With Mitigation incorporation, the project will have a less than significant impact on migratory birds.

Indirect Impacts: no indirect impacts are anticipated.

Determination: Less than Significant with Mitigation Incorporated.

Ongoing Project Impacts (Operations)

Direct Impacts: Because the majority of the project (three (3) acres and 16,800 sq. ft.) proposes full term outdoor cultivation, migratory bird species will have access for feeding and hunting. The proposed light deprivation acreage (three (3) acres) is closed for only a part of the growing season. The migratory birds that may have utilized the open fields for nesting and feeding, will still have foraging access in the area that the existing and proposed outdoor cultivation will occupy. Because the majority of the project area will be available to birds for foraging and because the project parcel contains acres of similar landscapes, the project will have a less than significant impact on migratory bird foraging.

Indirect Impacts: The use of sulfur by the project as a pesticide is not expected to have any secondary poisoning or otherwise impact migratory birds that would consume insects in the project vicinity. There are no indirect impacts anticipated.

Determination: The project will have a Less Than Significant Impact with Mitigation Incorporated.

Mitigation

<u>Mitigation Measure- Biological 5</u>: To mitigate for potential impacts to migratory birds, 3 consecutive preconstruction surveys for these species should take place no more the one week prior the planting (and associated mowing and other disturbances) and construction planned for Phase I of the project. The survey area will include the six (6) acres where cultivation is proposed on Sherman Flat and the footprint of the propagation greenhouses, proposed rainwater catchment tank and pond locations and burned down barn (Multi-Use Building). The footprint of the disturbance areas and a 300-foot buffer will be surveyed. Should any nests be found, a 100-foot no-work buffer around the nest will be established and CDFW will be consulted for additional going forward, such as buffer modifications or the delaying of work until nestlings have fledged. Alternatively, if ground disturbance begins in August (or later in the season), these species will have completed breeding for the season and no surveys are necessary.

Cumulative Impacts

The project will not have any cumulative impacts on Migratory birds; the impacts to migratory birds are expected to have occurred due to cattle ranching over many decades as cattle contribute to vegetation composition (species, density, etc.) that have impacts on bird nesting selection as well as directly contributing to bird mortality and nest abandonment.

4.4.3 Discussion of Significance: Effect on Sensitive Botanical Species

Botanical surveys were conducted on April 18th, May 28th, and June 13th, 2019, to assess the proposed project area (northern area, Sherman Flat) for the presence of or habitat for special status plant species and sensitive natural communities. The May 28th 2019 visit also included a botanical evaluation of the exiting cultivation area as a component of the wetland investigation.

On March 5, April 15, and July 7th, 2021, Claire Brown conducted surveys for the presence of special status plant species. On June 11th, 2021, NRM biologist/botanist Jenell Jackson conducted surveys for the presence of special status plant species and sensitive natural communities (complete report available, Biological Report, Appendix B). These surveys were floristic in nature and followed the 2018 CDFW Protocols for Surveying and Evaluating Impacts to Special Status Native Plant Populations and Sensitive Natural Communities (CDFW 2018d). The timing of the surveys was such as to capture the bloom window of the target species with potential to occur at the site elevation and within habitat and soil types present. The Study Area is defined by boundaries seen in Figures 11, 14c, and 15.

Prior to the surveys, the current inventories of the California Native Plant Society's (CNPS) Inventory of Rare and Endangered Plants of California (CNPS 2019a) and the California Natural Diversity Database CNDDB (CNDDB 2019) were consulted to determine which special status plant species may occur within the project area and to compile a target species list These resources were consulted again in 2020, following surveys. A nine-quad query of CNDDB and CNPS Inventory records resulted in 57 listed vascular and nonvascular plant species. Of these, 37 species were determined to have no suitable or marginal habitat in the project area and will not be discussed in further.

Of the 57 special status species, 20 were identified as having suitable or marginal habitat on the property; eight (8) species were identified as having suitable habitat and 12 were identified as having marginal habitat. These 20 species are described in the table below (Table 16). None of the 20 potentially present botanical species were observed during site visits and the project will have no direct or indirect on these species.

Scientific Name	Common Name	CRPR	GRank	SRank	CESA	FESA	Blooming Period	Habitat	Elevation Low (ft)	Elevation High (ft)	Detected ?	Habitat Present?
Astragalus agnicidus	Humboldt County milk-vetch	1B.1	G2	S2	CE	None	Apr-Sep	Broadleafed upland forest, North Coast coniferous forest	390	2625	No	Marginal- Possible but unlikely due to grazing impacts
Astragalus rattanii var. rattanii	Rattan's milk-vetch	4.3	G4T4	S4	None	None	Apr-Jul	Chaparral, Cismontane woodland, Lower montane coniferous forest	95	2705	No	Marginal- Possible but unlikely due to grazing impacts
Carex praticola	northern meadow sedge	2B.2	G5	S2	None	None	May-Jul	Meadows and seeps (mesic)	0	10500	No	Yes- Possible in wetland area
Carex scabriuscula	Siskiyou sedge	4.3	G4G5	S4	None	None	May-Jul	Lower montane coniferous forest, Meadows and seeps, Upper montane coniferous forest	2325	7695	No	Possible in wetland area
Collomia tracyi	Tracy's collomia	4.3	G4	S4	None	None	Jun-Jul	Broadleafed upland forest, Lower montane coniferous forest	980	6890	No	Marginal- Possible but unlikely due to grazing impacts and lack of serpentinite
Cryptantha rostellata	red-stemmed cryptantha	4.2	G4	S3	None	None	Apr-Jun	Cismontane woodland, Valley and foothill grassland	130	2625	No	Marginal-No volcanic soils
Epilobium oreganum	Oregon fireweed	1B.2	G2	S2	None	None	Jun-Sep	Bogs and fens, Lower montane coniferous forest, Meadows and seeps, Upper montane coniferous forest	1640	7350	No	Yes- Possible in wetland area

Table 16. Summary of Botanical Survey Results for Special Status Plan Species with habitat present in project area; NRM, 2020.

Epilobium septentrionale	Humboldt County fuchsia	4.3	G4	S4	None	None	Jul-Sep	Broadleafed upland forest, North Coast coniferous forest	145			Marginal- Unlikely die to grazing impacts, typically associated with rocky and sandy river banks	
Erigeron maniopotamicus	Mad River fleabane daisy	1B.2	G2?	S2?	None	None	May-Aug	Lower montane coniferous forest, Meadows and seeps (open, dry)	4180	4920	No	Marginal- Usually found at higher elevations	
Erythronium oregonum	giant fawn lily	2B.2	G4G5	S2	None	None	Mar-Jun (Jul)	Cismontane woodland, Meadows and seeps	325	3775	No	Marginal- Usually associated with canopy cover, unlikely due to grazing impacts	
Eucephalus glabratus	Siskiyou aster	4.3	G4	S3	None	None	Jul-Sep	Lower montane coniferous forest, Upper montane coniferous forest	390	8875	No	Marginal-Possible but unlikely due to grazing impacts	
Gilia capitata ssp. pacifica	Pacific gilia	1B.2	G5T3	S2	None	None	Apr-Aug	Coastal bluff scrub, Chaparral (openings), Coastal prairie, Valley and foothill grassland	15	5465	No	Yes- Possible but unlikely due to grazing impacts.	
Howellia aquatilis	water howellia	2B.2	G3	S2	None	FT	Jun	Marshes and swamps (freshwater)	3555	4230	No	Marginal- Usually found at higher elevations	
Lilium rubescens	redwood lily	4.2	G3	S3	None	None	Apr-Aug (Sep)	Broadleafed upland forest, Chaparral, Lower montane coniferous forest, North Coast coniferous forest, Upper montane coniferous forest	95	6265	No	Marginal-Unlikely due to grazing impacts	
Montia howellii	Howell's montia	2B.2	G3G4	S2	None	None	(Jan-Feb) Mar-May	Meadows and seeps, North Coast coniferous forest, Vernal pools	0	2740	No	Yes- Possible in low-gradient road sections	

Sanicula tracyi	Tracy's sanicle	4.2	G4	S4	None	None	Apr-Jul	Cismontane woodland, Lower montane coniferous forest, Upper montane coniferous forest	325	5200	No	Yes- Possible in grassland
Sidalcea malachroides	maple- leaved checkerbloo m	4.2	G3	S3	None	None	(Mar)Apr -Aug	Broadleafed upland forest, Coastal prairie, Coastal scrub, North Coast coniferous forest, Riparian woodland	0	2395	No	Marginal- Possible in grassland, especially along fence line, but unlikely due to grazing impacts
Sidalcea malviflora ssp. patula	Siskiyou checkerbloo m	1B.2	G5T2	S2	None	None	(Apr)May -Aug	Coastal bluff scrub, Coastal prairie, North Coast coniferous forest	45	2885	No	Marginal- Possible in grassland, especially along fence line, but unlikely due to grazing impacts
Tracyina rostrata	beaked tracyina	1B.2	G2	S2	None	None	May-Jun	Chaparral, Cismontane woodland, Valley and foothill grassland	295	2590	No	Yes- Possible in Grassland
Wyethia longicaulis	Humboldt County wyethia	4.3	G4	S4	None	None	May-Jul	Broadleafed upland forest, Coastal prairie, Lower montane coniferous forest	2460	5005	No	Yes- Possible in open grassland

*Listing codes are as follows (CNPS 2018a):California Rare Plant Rank (CRPR) 1B = rare, threatened, or endangered in CA and elsewhere; 2B = rare, threatened, or endangered in CA, but more common elsewhere; 3 = plants about which more information is needed; a review list; 4 = of limited distribution or infrequent throughout a broader area in California. Ranks at each level also include a threat rank and are determined as follows: 0.1-Seriously threatened in California; 0.2-Moderately threatened in California; 0.3-Not very threatened in California. Global Ranking (GRank) - The global rank (G-rank) is a reflection of the overall condition of an element throughout its global range: G1 = Less than 6 viable element occurrences (EOs) OR less than 1,000 individuals OR less than 2,000 acres; G2 = 6-20 EOs OR 1,000-3,000 individuals OR 2,000-10,000 acres; G3 = 21-80 EOs OR 3,000-10,000 individuals OR 10,000-50,000 acres; G4 = Apparently secure; this rank is clearly lower than G3 but factors exist to cause some concern; i.e., there is some threat, or somewhat narrow habita; G5 = Population or stand demonstrably secure to ineradicable due to being commonly found in the world. State Rank (SRank) The state rank (S-rank) is assigned much the same way as the global rank, except state ranks in California often also contain a threat designation attached to the S-rank: S1: Fewer than 6 viable occurrences worldwide/ statewide, and/or more than 2,590-12,950 hectares; S3: 21-100 viable occurrences worldwide/ statewide, and/or more than 2,590 hectares; S4: Greater than 100 viable occurrences worldwide/ statewide, and/or more than 12,950 hectares; S5: Demonstrably secure because of its worldwide/ statewide abundance. Additional Threat Ranks: 0.1=Very threatened; 0.2=Threatened; 0.2=Threatened; 0.2=Threatened; 0.2=Threatened; 0.2=Threatened; 0.2=Threatened; 0.2=Threatened; 0.2=Threatened; 0.2=Threatened; 0.3= No current threat known. CESA: California Endangered Species Act: CR: state-listed (NPPA) RARE; CE = state-listed ENDANGE

Table 17. Special Status Plant Observation Data

Survey Date	Scientific Name	Total	Collection?	Observer	%Vegetative	%Flowering	%Fruiting	Habitat	Site Quality	Site Comments	Notes	Threats	Visible Disturbances	Land Use	Datum/ coordinate system	X	y
5/28/2019	Navarretia leucocephala ssp. bakeri	200- 500	Yes	Claire Brown	50	50	0	Seasonal depressional wetland/Vernal Pool in open prairie. Associates Downingia cuspisdata, Lasthenia glaberrima,Eryngium c.f aristulatum	Fair	standing water at time of observation.	Site revisited 6- 13-19, TOTALLY trashed by cattle. ID support from Dana York (Caltrans) Leigh Johnson (Brigham Young University), Robin Bencie (HSU)	Cattle grazing	Yes, especially on subsequent visit on 6- 13-19, heavy trampling by cattle	Cattle Ranching	NAD83/UTM Zone 10, Decimal Degrees	-123.631	40.32506

Special Status Plants

There was one, unanticipated, special status plant species observed during project site visits (Table 17, Figure 11). During fields surveys, one (1) occurrence of *Navarretia leucocephala ssp. bakeri* was located within the seasonal depressional wetland in the southeastern portion of the Study Area. This occurrence included an estimated several hundred (200 to 500) plants. A subsequent site visit was made on June 13, 2019, in order to collect fruiting specimens and identify additional associates, but recently branded cattle had been let into the area. Most plants were destroyed by trampling, and the aggravated behavior of the cattle made further investigation impossible.

Navarretia leucocephala ssp. bakeri is an annual herbaceous member of the vascular plant family Polemoniaceae. It is only known from 58 distinct occurrences in California, including Colusa, Glenn, Lake, Lassen, Mendocino, Marin, Napa, Solano, Sonoma, Sutter, Tehama, Yolo (CNPS 2019a). It is also known from a 1928 Joseph P. Tracy collection from Yeager Creek in Humboldt County, but has not been officially observed in Humboldt County since that time (Calflora 2019, CCH 2019).

These findings are significant given that this species is not only very rare in the state, but seemingly extremely rare in Humboldt County. Great care was taken in positive identification. We contacted the Humboldt State Herbarium, Dana York (Chief, North Region Environmental E2 at Caltrans) and Leigh Johnson (Brigham Young University, author of the 2012 Jepson manual Key to the genus *Navarretia*) for identification support. The important diagnostic feature was having "stamens attached at or just below corolla sinuses" and having white corollas (Baldwin et. al 2012). Specimens were sent to Leigh Johnson, who provided photographs of this feature. Additionally, an herbarium accession was made to the Humboldt State Herbarium (Robin Bencie, director).

Navarretia leucocephala ssp. bakeri has the California Rare Plant Rank (California Rare Plant Rank) of 1B.1. Plant species with a California Rare Plant Rank of 1B are considered by the CNPS Inventory of Rare and Endangered Plants to be "rare throughout their range" (CNPS 2019a). The Threat Rank of 0.1 indicates that this species is "seriously threatened in California (over 80% of occurrences threatened / high degree and immediacy of threat)" (CNPS 2019a). Plants with a CRPR of 1B meet the definition of rare or endangered under CEQA Guidelines section 15380 subdivisions (b) and (d) (CDFW 2018d).

Sensitive Natural Communities

No special status plants specie or sensitive natural communities were identified in the exiting cultivation area.

Most of the Study Area (See Figure 11) for the proposed project can be classified as open prairie habitat, characterized by ruderal and weedy herbaceous species. Weedy and ruderal stand types were not fully delineated and are instead mapped as a "Ruderal Mosaic." While native species such as *Elymus glaucus*, *Danthonia californica* and *Lupinus bicolor* were present in some portions of this "Ruderal Mosaic" area, patches are relatively small and isolated, and most of the project area is highly invaded by species such as medusa head (*Elymus caput-medusae*) and colonial bent grass (*Agrostis capillaris*).

Approximately 1.127 acres of Festuca idahoensis - Danthonia californica Herbaceous Alliance: Danthonia californica association, a sensitive natural community (S3) was identified within the Study Area, within four distinct patches.

It is noted that minimum patch size is poorly defined for most communities, and there is no guidance about how large a patch needs to be before it functions as a community. Therefore, NRM botanists map each individual concentration of a particular species if the overall patch could constitute as a sensitive natural community based on relative and absolute cover. If NRM botanists were to expand the patch footprint to include all disparate *Danthonia californica* individuals thought out the project area, they would be including a much larger area and thereby risking "water-down" the relative cover of key species that define these communities when they do occur in well-defined patches.

In this case, NRM botanists chose not to do that, and instead combined the acreage of all four patches and presented them as acreage (>1) that meets the definition of the *Festuca idahoensis-Danthonia californica* Herbaceous Alliance: *Danthonia californica* association. Native grass stands meeting the membership rules of sensitive Alliance or association types were fully delineated.

In 2021, membership guidelines changed, reducing the qualifying relative cover of *Danthonia californica* from 50% to 10%. Therefore, although the original assessment in 2019 did not include low relative coverage, the 2021 membership requirements established all four patches as meeting the definition of danthonia prairie. Relative danthonia cover within each patch was variable. The patches near the pond are mapped as having >30% relative cover; one larger patch at the west side of the proposed cultivation area is split with a portion displaying >40% relative cover and a portion with >10%. The last patch is also in the proposed cultivation area; occurring near the road, this small patch has >10% cover.

Within the Study Area, a total of 0.95 acres of *Festuca idahoensis - Danthonia californica* Herbaceous Alliance: *Danthonia californica* association, a sensitive natural community (S3) was identified as being directly impacted by the project (original estimate was adjusted down in 2021 when the proposed pond dimensions were finalized). The impacted acreage includes 0.70 acres of high-quality California oatgrass prairie, and 0.25 acres of low-quality California oatgrass prairie. 'High quality' oatgrass prairie is defined by areas with 30% or greater relative cover of *Danthonia californica* (California oatgrass), and 'low quality' is defined as areas with 10% -29% relative cover of *Danthonia californica*.

Site visits also revealed that the seasonal depressional wetland in the southeast portion of Sherman Flat is vegetated by a community comprising the *Lasthenia glaberrima* Herbaceous Alliance (S2), or smooth goldfields vernal pool bottoms, a sensitive natural community (CNPS 2019b). A total of approximately 0.6 acres of this community was identified. Figure 11.

The *Lasthenia glaberrima* Herbaceous Alliance (S2), or smooth goldfields vernal pool bottoms (CNPS 2019b) in the seasonal depressional wetland in the southeast portion of the Study Area is designated by CDFW as an S2 (CDFW 2018a). According to the information available on the Manual of California Vegetation online (CNPS 2019b), this is not a community type known to commonly occur in Humboldt County or on the North Coast generally. The characteristic species (*Lasthenia glaberrima*) has not been officially collected or otherwise observed in Humboldt County since 1935 (CCH 2019, Calflora 2019).

The dominant association within this community type, as identifiable at the time of the survey, was *Lasthenia glaberrima - Downingia cuspidata- Eryngium c.f aristulatum* (identified vegetatively due to phenology) - *Navarretia leucocephala ssp. bakeri*. Each of these four associates contributed approximately 10% of the total cover. This is not an association type included in the Manual of California Vegetation for this Alliance (Calflora 2019b). All four of these species are very uncommon in Humboldt County (CCH 2019, Calflora 2019, CCH 2019). Therefore, this association should be considered (very) sensitive.

Determination - Effect on Sensitive Botanical Species

Because areas defined as *Festuca idahoensis-Danthonia californica* are dispersed throughout the site and do not occur as a large, contiguous population meeting pre-2021 agency thresholds for relative cover, and because most of the project area is highly invaded by species such as medusa head (*Elymus caput-medusae*) and colonial bent grass (*Agrostis capillaris*), NRM did not initially recommend mitigation for impacts to patches of *Danthonia californica*. However, there is a concern, as expressed by representatives of responsible agencies and in the intent of the 2021 relative cover modification, that potential cumulative impacts to Danthonia californica prairie, even to smaller and highly disturbed prairie areas, could be significant. To reduce this potential to less than significant, the project will implement a Sensitive Natural Community Mitigation and Monitoring Plan (*Mitigation Measure- Biological 7;* Appendix O).

The wetland habitat where the populations of Navarretia leucocephala ssp. bakeri and *Lasthenia glaberrima* Herbaceous Alliance (S2), was identified is outside of the proposed project footprint (Figure 15), as wetland habitat is protected from development for cannabis cultivation by riparian protection measures outlined in the North Coast Regional Water Quality Control Board (NCRWQCB) Order no. 2015-0023 and the California State Water Resources Control Board (SWRCB) "General Waste Discharge Requirements and Waiver of Waste Discharge Requirements for Dischargers of Waste Associated with Cannabis Cultivation Activities." (NCRWQCB, 2015; SWRCB 2017).

However, due to the presence of rare and special status plant species (Navarretia leucocephala ssp. bakeri, CRPR 1B.1) and sensitive natural communities (*Lasthenia glaberrima* Herbaceous Alliance, S2) found in the seasonal depressional wetland in the southeast portion of the Study Area, additional precautions are recommended.

The impact of cattle on this sensitive species is unknown. The cattle presence has been consistent throughout the history of the site and will not vary from baseline. However, humans have not had a significant historical presence in this area; humans have used the land for cattle ranching and more recent small scale cannabis cultivation in the vicinity. Human occupants can both trample sensitive species as well as introduce invasive plants species on shoes and clothing as well as potentially tracking fungal or other biological pathogens to this sensitive area. Because the proposed 6 acres of cultivation area will be fenced, the west side of the wetlands and pond will not be directly exposed to intrusion by humans. The east side of the wetlands faces the Multi-Use Building and is therefore more likely to see increased human and vehicle intrusion. On this eastern side, the project will install a minimum of six (6) signs that demarcate the riparian area setbacks. The signs will describe the area as an Environmentally Sensitive Area (ESA) and have a clear mandate for 'no entry.' The sign locations will be reviewed by a qualified biologist and will be installed prior to construction. Alternatively, the project can choose to install

wooden split rail fencing (or equivalent), with location and design reviewed by a qualified biologist, to establish a 'no entry' area. During the construction components of the project, the signs or fencing will be flagged to ensure that they are seen by construction crew members. This mitigation measure (described for the western pond turtle; Mitigation Measure -Biological 3) will provide Navarretia leucocephala ssp. bakeri and *Lasthenia glaberrima* Herbaceous Alliance (S2), additional protection from human impacts.

To further protect the sensitive species found in the seasonal depressional wetland in the southeast portion of the Study Area, Navarretia leucocephala ssp. bakeri and *Lasthenia glaberrima* Herbaceous Alliance (S2), an additional 50-feet of riparian setback is to be added to the standard 100-foot setback (SWRCB, 2019) around the seasonal depressional wetland in the southeast portion of the Study Area (Figure 12). This buffer increase is recommended as an appropriate mitigation (Mitigation Measure -Biological 7) to better protect the documented sensitive special status plant species from potential project impacts. The impact on sensitive botanical species will be **Less Than Significant with Mitigation Incorporated**.

Mitigation

<u>Mitigation Measure- Biological 6:</u> To ensure that the sensitive species found in the seasonal depressional wetland in the southeast portion of the Study Area, *Lasthenia glaberrima* Herbaceous Alliance, and *Navarretia leucocephala ssp. bakeri*, are adequately protected, an additional 50-feet of riparian setback is to be added to the standard 100-foot setback (SWRCB, 2019) around the seasonal depressional wetland in the southeast portion of the Study Area (Figure 12). This buffer increase is recommended as a site specific mitigation to better protect the documented sensitive natural community and special status plant species from potential project impacts.

<u>Mitigation Measure- Biological 7</u>: To ensure that impacts to *Danthonia californica* prairie are not significant or cumulatively significant, the project will implement a Sensitive Natural Community Mitigation and Monitoring Plan. This plan, found in Appendix O, outlines the onsite location, procedures and success criteria that will result in the creation of 0.70 acres (30,492 square feet) of high-quality California oatgrass prairie (30% or greater relative cover of *Danthonia californica*) to mitigate for impacts to high quality California oatgrass prairie at a 1:1 ratio.

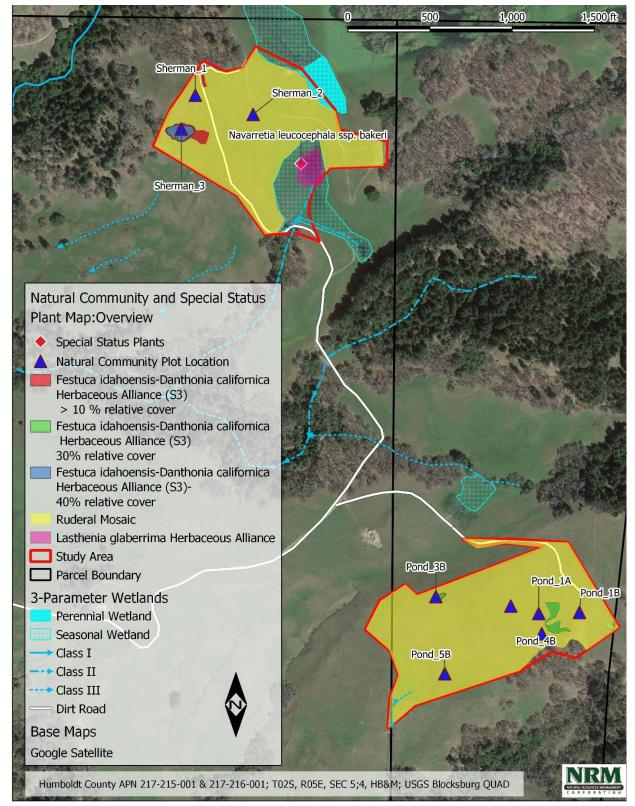


Figure 11. Study Area and Special Status Plant and Sensitive Natural Community Observations

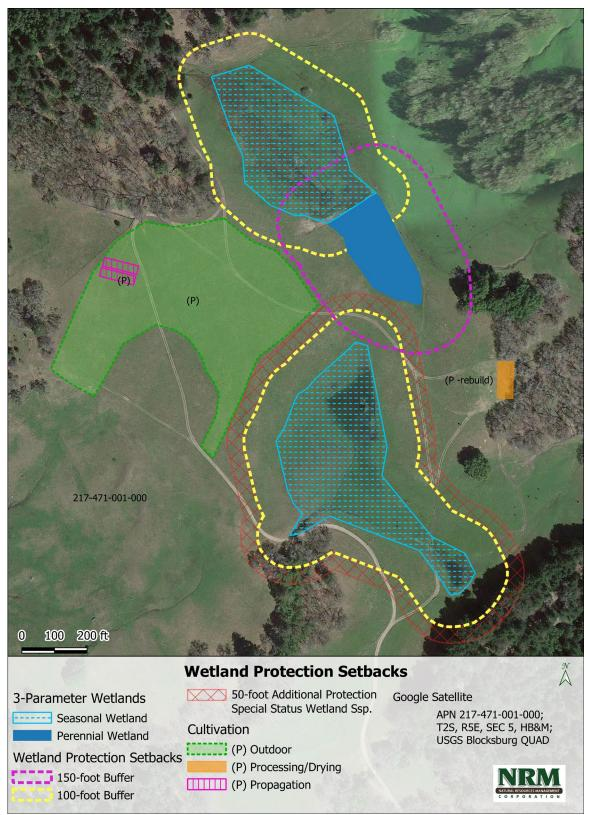


Figure 12. Special Status Plant and Sensitive Natural Community Protection Setback, Mitigation Measure- Biological 6

4.4.4 Discussion of Significance – Wetland and Riparian

Wetlands - Existing Cultivation Area

The descriptions and references in this section are reproduced from and found in the NRM 2019 Aquatic Resources Investigation Report, and the NRM November 2019 Cannabis Relocation Report (Appendix B). All references are found in aforementioned reports; all Table and Figure numbers are references to this document.

In 2016, the project proponents relocated an existing garden to an open meadow area with easier vehicle access (Figure 13, pre-existing to 'new'). A fence was constructed, and pots were set on the natural grade. The pre-existing (pre 2016) site was cleared of all materials and has revegetated.

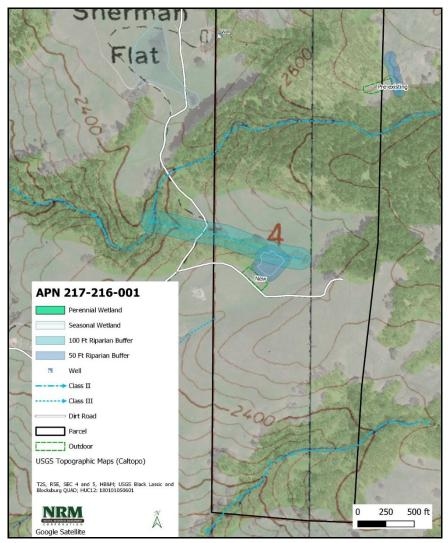


Figure 13. Pre-existing (pre 2016) cultivation area and 2019 relocation (Please note: GIS lines are not correct; survey documents in Humboldt County project files describe accurate boundary lines)

In 2019 the new garden area was observed to have a wet area nearby, just outside of the northern fence. Claire Brown of Natural Resources Management Corporation conducted an investigation of aquatic resources and a wetland delineation on Humboldt County APN 217-216-001 [new APN is 217-471-001] on May 28th, 2019 This investigation included botanical survey and a survey for the potential presence of 3-parameter (USACE) wetlands in the vicinity of an existing cannabis cultivation site; the investigation was conducted in accordance with the 1987 *Corps of Engineers Wetland Delineation Manual* (USACE 1987) and the 2010 *Regional Supplement: Western Mountains, Valleys and Coast Region* (Version 2.0) (USACE 2010).

A 3-parameter wetland feature was identified within the Study Area. This feature can be classified as Seasonally Saturated Nontidal Palustrine Non-persistent Emergent Wetland (PEM2B) (Cowardin et. al 1977). The boundary between 3-parameter wetland and upland was delineated within the Study Area, to the extent necessary to determine an appropriate wetland protection setback for the cultivation area. A small portion (~10-foot wide strip) of the northern end of the current cultivation footprint is within the 3-parameter wetland feature.

Figure 14a shows the mapped boundaries of this features [and describes Plot points]. Boundaries were determined by using plot data to interpret where vegetation cover, hydrologic and soil gradients indicated a change from potential wetland to upland. However, only the boundaries necessary to determine the appropriate wetland protection setbacks were delineated and mapped. The wetland boundaries outside the Study Area were approximated. Plots 1A and 2A define the potential wetland feature, while plots 3A, 4A and 5a define upland area.

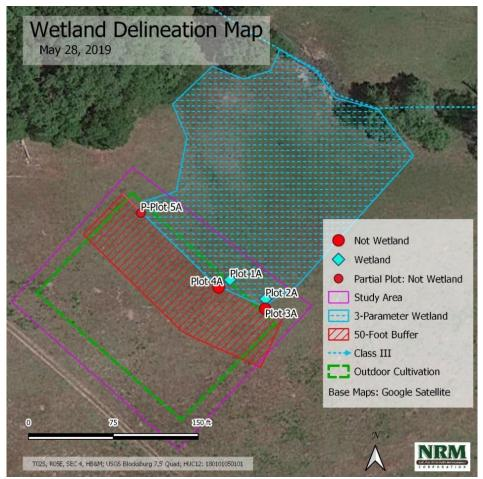


Figure 14a Wetland delineation map; NRM 2019

A 50-foot setback buffer (adhering to the NCRWQCB 2015-0023 requirements under which the site was enrolled) from the 3-parameter wetland boundary was measured and marked in the field, to facilitate the relocation of the cultivation footprint. In the Spring of 2019, the cannabis garden (16,800 sq. ft. of full term outdoor) was shifted approximately 50-60-feet south, southwest, and relocated outside of the 50-foot wetland setback. See Figure 15 below.

Wetlands - Proposed Cultivation Area

Claire Brown of Natural Resources Management Corporation conducted an investigation of aquatic resources and wetland delineation on Humboldt County APN 217-215-001 [new APN is 217-471-001] on May 28th, 2019 (Appendix B; See Figure 11 for Survey Area). This investigation surveyed the potential presence of 3-parameter (USACE) wetlands in the vicinity of the proposed cannabis cultivation on Sherman Flat. Therefore, the investigation was conducted in accordance with the 1987 *Corps of Engineers Wetland Delineation Manual* (USACE 1987) and the 2010 *Regional Supplement: Western Mountains, Valleys and Coast Region* (Version 2.0) (USACE 2010).

Two 3-parameter wetland features were initially identified within the Study Area (Study Area is described in Figure 11). One feature can be classified as Seasonally Flooded Nontidal Palustrine Persistent

Emergent Wetland (PEM1C), while the second feature is of two types: Seasonally Flooded Nontidal Palustrine Persistent Emergent Wetland (PEM1C) and Semi permanently Flooded Nontidal Palustrine Persistent Emergent Wetland (PEM1F) (Cowardin et. al 1977). The boundary between 3-parameter wetland and upland was delineated within the Study Area, to the extent necessary to determine an appropriate wetland protection setback for the proposed cultivation area.

Figure 14b shows the mapped boundaries of these features. Boundaries were determined by using plot data to interpret where vegetation cover, hydrologic and soil gradients indicated a change from potential wetland to upland. However, only the boundaries necessary to determine the appropriate wetland protection setbacks were delineated and mapped. The wetland boundaries outside the Study Area were approximated.

The wetland features delineated by NRM biologist, Claire Brown, will be protected with appropriate setbacks (protection buffers) as described by Humboldt county Streamside Management Area Ordinance (SMAO) and the State and Regional Water Board orders, WQ-2019-001-DWQ and R1-2015-0023 respectively (Figure 14b). Under the regional order, the wetland to the north of the existing cultivation (16,800 sq. ft.) has an observed setback of 50-feet. Under the new State Order, the seasonal wetlands on Sherman Flat near the proposed cultivation area will receive a setback of 100-feet. The perennial wetland feature on Sherman Flat will be protected under the State order with a setback of 150-feet. The Waterboard mandated setbacks in all cases meet or exceed those setbacks defined by Humboldt County's Streamside Management Area Ordinance (SMAO) which provides seasonal wetlands with 50-feet of protection and perennial wetlands with 150-feet of protection.

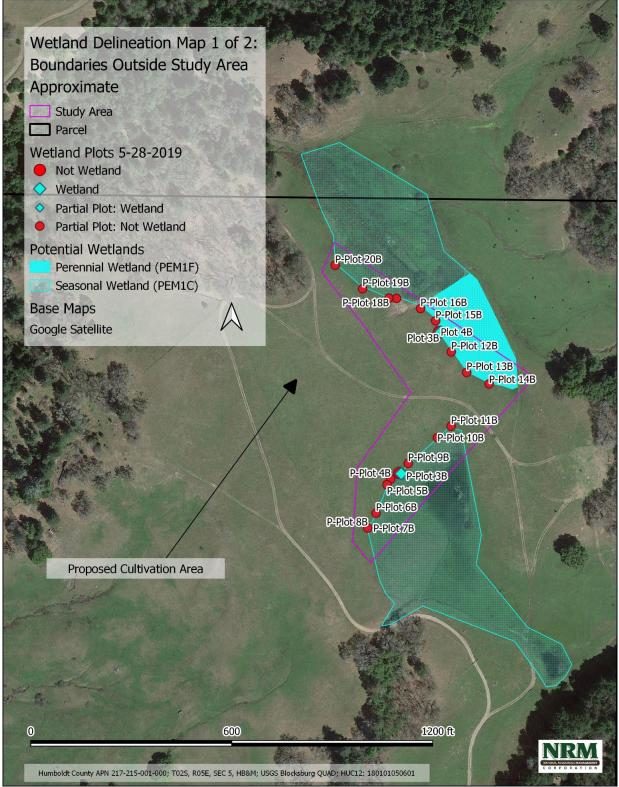


Figure 14b. Wetland Delineation Map (overview map): Sherman Flat, APN 217-471-001 (See full report in Appendix B).

A supplemental survey, conducted to enhance understanding of potential project impacts was conducted on April 30, 2021 (Supplemental Wetland Determination Survey Report; Appendix B); NRM Botanist and Wetland Scientist Claire Brown visited the site of proposed development. A 150-foot-wide area around the western corner of the proposed project area was surveyed for the presence of wetlands or other Waters of the State of California.

A total of 5 wetland determination plots were established, and approximately 40 square feet of seasonal palustrine emergent wetland was identified. This wetland is within small concave pockets within a steep hillslope and is characterized by the presence of some OBL and FACW indicator species such as pennyroyal (*Mentha pulegium*, OBL) and grey rush (*Juncus patens*, FACW). No channel features were identified within the Study Area. The 100-foot wetland protection setback for this feature does not impact the proposed cultivation layout. Figure 14c and 15 below.

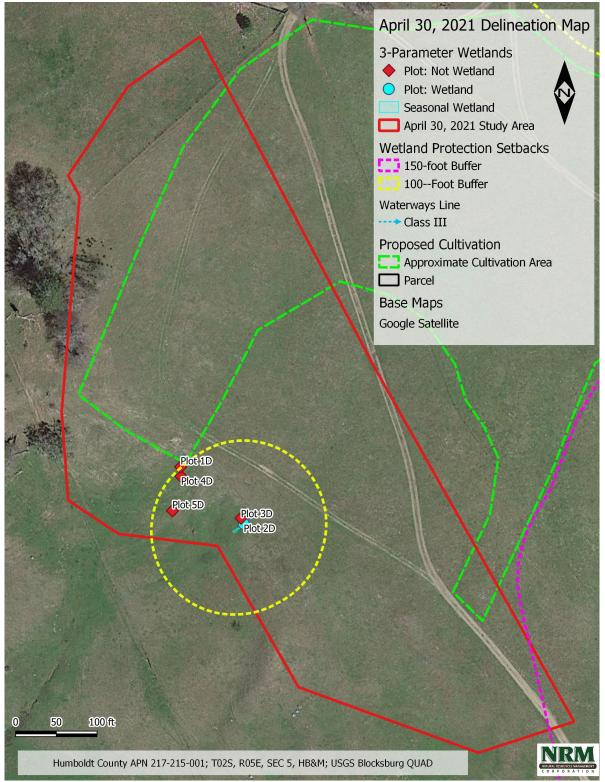


Figure 14c. Wetland Delineation Map (Supplemental Survey, May 2021): Sherman Flat, APN 217-471-001 (See full report in Appendix B).

On March 3rd and 5th, 2021 reconnaissance and surveys were conducted on the project parcel as a component of the proposed rainwater catchment pond site planning. March 5th field surveys identified two small perennial hillslope wetlands and a Class III ephemeral channel within the Study Area. See Figure 14d. and Figure 15. below.

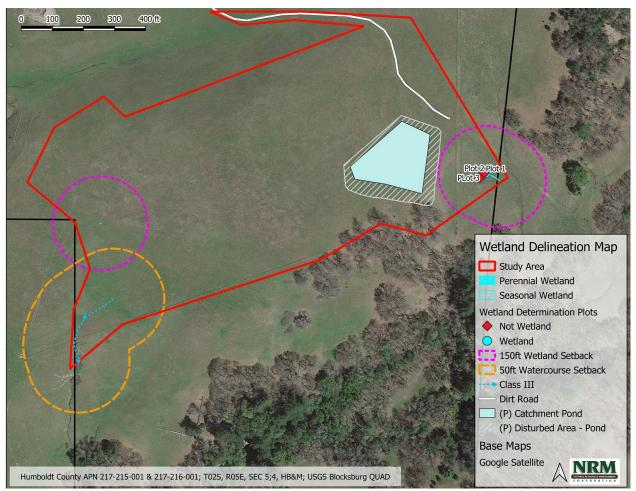


Figure 14d. Wetland Delineation Map (Supplemental Survey- March 2021): Sherman Flat, APN 217-471-001 (See full report in Appendix B).

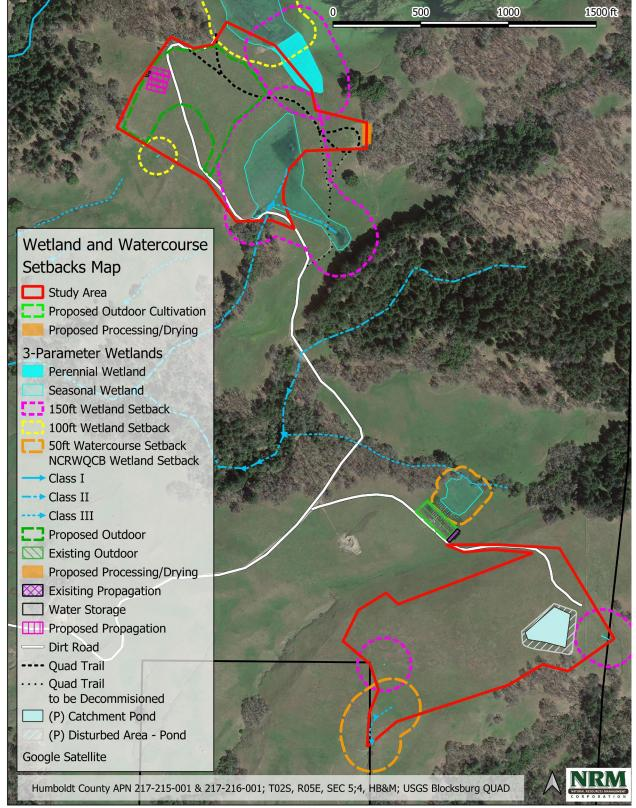


Figure 15. Wetland and Watercourse setbacks (Buffers) (APN 217-471-001)

In Figure 15 above, a road is mapped as crossing the southern portion of the southernmost wetland on Sherman Flat. Thought this road is currently not used by the project, it will be officially decommissioned with a physical blockade and/or clear signage. Currently, the road is a dirt track with grassland vegetation established through the center (road is tire tracks only). The road will be allowed to revegetate naturally.

Well Use and Potential Drawdown of Surface Water

Context/Existing Conditions

The project proposes to use approximately 3,157,826 gallons of water per year at full build out (6 acres of new cultivation, existing 16,800 sq. ft.). The 2.2 million gallon rainwater catchment pond will be in place and will be used as a primary irrigation water source for Phase II and Phase III. Water use in excess of storage capacity (3,157,826 gal demand - 2,210,000 gal storage) will be approximately 947,826 gallons per year. This amount will be drawn from the well.

The 2.2 million gallon rainwater catchment pond and the 1 million gallon rainwater catchment tank will be in place for Phase IV. Storage capacity exceeds water use by 52,174 gallons (3,210,000 gal storage capacity - 3,157,826 gal demand). By Phase IV, the project is expected to have a passive collection and storage capacity that supplies all of the water needs for the project.

Determination

With the review of a licensed engineering geologist, it has been determined that the water bearing geological layer from which the project well withdraws water is hydrologically disconnected from the adjacent surface waters, adjacent wetlands pond or vernal pools (Section 4.7, 4.10; Report in Appendix E).

Furthermore, through evidence presented in the expert analysis, it can be determined that no aspect of the well's construction would provide any significant conduit to drawdown water from nearby surface waters. The well was constructed using PVC casing; bentonite clay is used as the annular material for the first 22-feet below the surface, fulfilling the requirements of the California Well Standards that require a minimum depth of 20-feet below the ground surface (DWR Bulletin 74-81 & 74-90) for agriculture and domestic water wells. The annular material is pea gravel from 22-feet to 195-feet. While pea gravel is commonly used as annular material in wells, it can facilitate the transfer of water from one aquifer to the other in certain conditions.

Potential loss of water from the surface water features to the deep aquifer due to project construction is not expected for several reasons. Most importantly of which is that well log erroneously identified the top layer (0-22ft) as top soil when top soil accounts for only about 2-feet with the majority (2-22ft) actually consisting of landslide deposits (Qls). This is important because Qls deposits are often characterize by chaotic jumbles of boulders and cobbles in a clay matrix. The pea gravel begins at 20ft below the surface within this matrix. The low transmissivity of the Qls matrix is noted by the site specific presence of ephemeral wetlands and vernal pools. In this jumble of materials in a low conducting deposit, the presence of a small amount of pea gravel is not expected to carry any significant amount of water into the deeper aquifer. Secondly, during regular project operations (II-IV), due to the planned installation of water storage, if the well does begin pulling from the groundwater in late summer, most water features will be dry and no water will be available to pull into the well via the pea gravel.

The evidence from the site (soil testing, and well log and geologic report) as well as referenced data (Soil Survey and USGS research) and observable conditions (Sherman Flat 'shelf' with lumpy topography and seepage at the toe slope) support the conclusion that there is a separation between the surface water and the groundwater; and due to a lack of seasonal retention in surface water features and the timing of the well use combined with low soil transmissivity, drawdown of surface waters, if any, by the pea gravel will not result in any significant impact on the seasonal wetlands or the pond.

Riparian Areas

Apart from the wetland features in the immediate vicinity of the project, there are multiple watercourses in the area. McMahon Creek, to the north of the proposed project area on Sherman Flat, is a fish bearing, anadromous stream (CCC & AmeriCorps, 2001). This creek is approximately 675-feet, at its closest point, to the project.

The Lake and Streambed Alteration Agreement (LSA) application and Draft Agreement (Appendix K) to CDFW identifies five (5) stream crossings that will be improved, a bridge that will be replaced, and prescribes work to stabilize and resize the existing pond culvert and berm. (See Section 4.10 for more information). The LSA application also identifies a dirt track that crosses the southern portion of the southernmost wetland on Sherman Flat. This road will be discontinued. The road will be physically blocked. As the road is a dirt track with grassland vegetation already established, the road will be allowed to revegetate naturally. All Humboldt County (SMA) and State (SWRCB) riparian setback areas are observed (Figure 14a-c & 15; see 4.10 for more details)

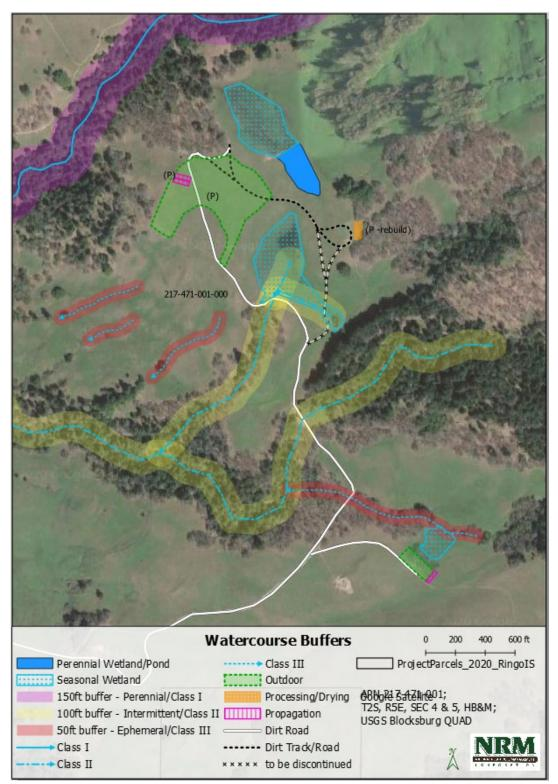


Figure 16. Watercourses and setbacks (protection buffers) on project parcel (APN 217-471-001)

Determination - Wetland and Riparian Areas

Because no project components are or will be located within the designated protection areas (setbacks) the project will have no direct impacts on nearby wetlands or riparian areas. Because the project will manage runoff and water quality (LSA describes applicable BMPs, Multi-Use Building will have gutters with infiltration trenches, roads will be graveled, all irrigation will be monitored and be applied at agronomic rates, and disturbed areas will be seeded immediately after construction), the wetlands and riparian areas will not suffer any indirect impacts as a result of compromised or significantly modified area hydrology. Due to the sensitive nature of the species in the southernmost depressional wetland and the perennial wetland/pond, extra protection of this ESA is called for. As described in Mitigation Measure-Biological 3, the project will install permanent, all-season signs that describe wetland and pond setback areas as an Environmentally Sensitive Area (ESA). Signs will have a clear mandate for 'no entry.' The signs will be installed prior to construction at which point they will be flagged to ensure that they are seen by construction crews. Alternatively, the project can install natural material fencing to act as a physical barrier against intrusion into sensitive areas. As described in *Mitigation Measure- Biological 6* (section 4.4.3, Effect on Sensitive Botanical Species), an additional 50-feet of riparian setback is to be added to the standard 100-foot setback (SWRCB, 2019) around the seasonal depressional wetland in the southeast portion of the Study Area (Figure 12). This buffer increase is recommended as a site specific mitigation to better protect the documented sensitive natural community and special status plant species (Lasthenia glaberrima Herbaceous Alliance, and Navarretia leucocephala ssp. bakeri) from potential project impacts.

While the evidence, from the site (soil testing, well log, hydrologic connectivity assessment) as well as referenced data (Soil Survey and USGS research) and observable conditions (Sherman Flat 'shelf' with lumpy topography and seepage at the toe slope) indicate that no potentially significant drawdown of surface waters as a result of well are expected and no significant impacts on sensitive species will occur.

Impact to wetlands and riparian areas are determined to be Less Than Significant.

4.4.5 Biological Resources - Checklist Summary

a) Less Than Significant with Mitigation Incorporated. With mitigation incorporated, the project will not have a substantial adverse effect, either directly or through habitat modifications, on any species identified as a candidate, sensitive, or special status species in local or regional plans, policies, or regulations, or by the California Department of Fish and Game or U.S. Fish and Wildlife Service. To protect these sensitive species, the project will observe Mitigation Measure- Bio 1, 2, 3, 4, 5, 6.

b) Less Than Significant with Mitigation Incorporated. The proposed project will not have a substantial adverse effect on any riparian habitat or other sensitive natural community identified in local or regional plans, policies, and regulations or by the California Department of Fish and Game or U.S. Fish and Wildlife Service. The southern seasonal wetland depressional wetland and pond are identified as waters of the state that contain special status species; as an Environmentally Sensitive Area (ESA), the Mitigation Measure- Bio 3 and 6 are applied to provide sufficient protection.

c) Less Than Significant with Mitigation Incorporated. The project is not expected to have a substantial adverse effect on state or federally protected wetlands (including, but not limited to, marsh, vernal pool, coastal, etc.) through direct removal, filling, hydrological interruption, or other means. The project does not propose removal, filling, or other direct impact to the wetlands and ponds in the area. There is no likely hydrologic connection between the surface waters and the project well as supported by the research, field investigation, and experience of an engineering geologist (Appendix E); similarly, based on the outcome of the hydrologic investigation, the soil transmissivity is very low and would not allow for significant conduction via the pea gravel around the well casing. With all development set back from sensitive riparian areas to the level at or beyond mandated standards (Mitigation Measure -Bio 6), no significant impacts on wetlands are expected.

d) Less than Significant with Mitigation Incorporated. The project will not interfere substantially with the movement of any native resident or migratory fish or wildlife species or with established native resident or migratory wildlife corridors, or impede the use of native wildlife nursery sites. The nearest fish bearing stream is McMahon Creek; project development will not impact McMahon Creek and will have no impact on migratory fish. Wildlife corridors in the form of riparian traveling corridors used by Fisher will not be impacted by project development (see discussion of Fisher above).

Wildlife corridors, as identified in the CDFW Biogeographic Information and Observation System (BIOS) Essential Connectivity Areas layer DS620 (CDFW, 2014) are also not expected to experience significant impacts. Though wildlife travel could be impacted by noise, light, trash, fencing, rodenticides and other potential human disturbances, careful project design and adherence to County Ordinance limitations on noise and lighting (Humboldt County Ordinance 2559) as well as standard conditions of approval prohibiting the use of synthetic netting, anticoagulant rodenticides, non- wildlife proof trash containment will ensure that the provisions to protect wildlife in these areas are carried out and enforceable.

Migratory bird nesting is not likely due to use of the area by cattle; however, nesting in the area is possible and therefore, the area will be surveyed prior to the initial disturbance of the area (Mitigation Measure-Bio 5)

e)-f) No Impact. The project will not conflict with any local policies or ordinances protecting biological resources or Habitat Conservation Plan or natural community conservation plan. The project parcel is privately owned and managed. The parcel is not included in any habitat conservation plan or natural community conservation plan nor do they carry the legally binding mitigations from any previous HCP. The parcel is bound by a Williamson Act Contract that limits the development of the parcel. The Williamson Act has heard the project proposal and has approved the project as proposed with the condition that the grazing activity on the ranch (of which the project parcel is a component) is continued. See Agriculture and Forest Resources (section 4.2) for more information. The project meets or exceeds requirements for noise impacts as established by the Planning and Building Department Policy Statement NO 16-005.

4.4.6 Biological Resources – Mitigation Summary

<u>Mitigation Measure- Biological 1:</u> If construction takes place during the nesting season for **western pond turtles** preconstruction surveys by a qualified biologist will be conducted. If turtles are found in the construction area, they will be left in place (not handled) and construction activities will stop in the vicinity of the turtle until it leaves the area. If nests are found, they will be buffered and undisturbed until turtles have hatched and left the nest. As is standard practice CDFW will be consulted to help with buffer sizing. Often CDFW considers specific local factors when making buffer size decisions. If work takes place outside of the nesting season, no surveys are necessary.

<u>Mitigation Measure- Biological 2:</u> As an additional protection for **western pond turtles**, if the construction takes place during nesting season, the qualified biologist onsite will provide a short onsite training to construction employees that will be working in the area and may encounter turtles after the preconstruction survey. The training will be successful if after the training, the employees will be able to (1) identify by sight, a Western Pond Turtle, (2) know the appropriate activity buffer to provide the turtle, and (3) know when to resume construction work in the area where the turtle was found.

<u>Mitigation Measure- Biological 3</u>: The project will install permanent, all-season signs that describe wetland and pond setback areas as an **Environmentally Sensitive Area (ESA)**. Signs will have a clear mandate for 'no entry.' Because the proposed six (6) acres of cultivation area will be fenced, the west side of the wetlands and pond will not be directly exposed to intrusion by humans. The east side of the pond and wetlands faces the proposed Multi-Use Building, a future construction site and hub of project activity; the eastern side of the wetland/pond is therefore more likely to see increased human and vehicle intrusion. On this eastern side, the project will install a minimum of six (6) signs that demarcate the riparian area setbacks. The signs will be installed prior to construction at which point they will be flagged to ensure that they are seen by construction crews. Signs will be placed along road borders and/or wetland setback boundaries in such a way that the potential for wetland damage is prevented. Alternatively, the project can choose to install split rail fencing (or an equivalent natural material barrier) in 6 to 10-foot lengths to deter human intrusion into the sensitive area. Sign or fence length locations will be identified by a qualified biologist prior to project construction. The qualified biologist will have the authority to require additional signs.

<u>Mitigation Measure- Biological 4:</u> To ensure that Western pond turtles are not adversely impacted by vehicle traffic, the project will enforce a 10mph speed limit on the unnamed project access road. Before construction begins, the project will post at least two (2) 10mph speed limit signs: once to inform eastbound drivers entering the access road from Alderpoint Rd. and once to inform westbound drivers leaving the Multi-Use Building and returning to the Alderpoint Rd. intersection. The speed limit signs will be posted at a height of five (5) feet above the ground and clearly visible to oncoming traffic. The project speed limit will be enforced by the project proponents as dust reduction is critical for cannabis plant health. Humboldt County Planning and Building, Cannabis Services Division will ensure that the speed limits have been posted as described.

<u>Mitigation Measure- Biological 5</u>: To mitigate for potential impacts to **migratory birds**, 3 consecutive preconstruction surveys for these species should take place no more the one week prior the planting (and

associated mowing and other disturbances) and construction planned for Phase I of the project. The survey area will include the six (6) acres where cultivation is proposed on Sherman Flat and the footprint of the proposed rainwater catchment tank location and burned down barn (Multi-Use Building). The footprint of the disturbance areas and a 300-foot buffer will be surveyed. Should any nests be found CDFW will be consulted for appropriate actions going forward, such as buffers or the delaying of work until nestlings have fledged. Alternatively, if ground disturbance begins in August (or later in the season), these species will have completed breeding for the season and no surveys are necessary.

<u>Mitigation Measure- Biological 6:</u> To ensure that the sensitive species found in the seasonal depressional wetland in the southeast portion of the Study Area, *Lasthenia glaberrima* Herbaceous Alliance, and *Navarretia leucocephala ssp. bakeri*, are adequately protected, an additional 50-feet of riparian setback is to be added to the standard 100-foot setback (SWRCB, 2019) around the seasonal depressional wetland in the southeast portion of the Study Area (Figure 12). This buffer increase is recommended as a site specific mitigation to better protect the documented sensitive natural community and special status plant species from potential project impacts.

<u>Mitigation Measure- Biological 7</u>: To ensure that impacts to *Danthonia californica* prairie are not significant or cumulatively significant, the project will implement a Sensitive Natural Community Mitigation and Monitoring Plan. This plan, found in Appendix O, outlines the onsite location, procedures and success criteria that will result in the creation of 0.70 acres (30,492 square feet) of high-quality California oatgrass prairie (30% or greater relative cover of *Danthonia californica*) to mitigate for impacts to high quality California oatgrass prairie at a 1:1 ratio.

4.5 CULTURAL RESOURCES

Issues and Supporting Information	Potentially Significant Impact	Less Than Significant with Mitigation	Less Than Significant Impact	No Impact
Would the project:				
a) Cause a substantial adverse change in the significance of a historical resource pursuant to §15064.5?		Х		
b) Cause a substantial adverse change in the significance of an archaeological resource pursuant to §15064.5?		Х		
c) Disturb any human remains, including those interred outside of formal cemeteries?		Х		

Regulatory Setting

Federal

National Historic Preservation Act (NHPA) 1966 & the National Register of Historic Places (NRHP) Established criteria for evaluating historic resources and a created/maintains a list of significant historic national resources. Listed resources are entitled to consideration in planning projects, qualification for preservation assistance, and some tax breaks. The listed resources are also required to be analyzed under CEQA.

State

California Register of Historic Resources (CRHR)

The CRHR uses criteria for evaluating potential resources that is similar to the NRHP, but is intrinsically broader in that it includes local and statewide buildings, structures, sites, or places that have been determined to have significance. The listed resources are also required to be analyzed under CEQA.

California Native American Historical, Cultural, and Sacred Sites Act

California Pub. Res. Code Section 5024, 5024.5 & 5097

California Health and Safety Code, Sections 7052 and 7050.5

This Act and sections of the CA Public Resources Code establish inadvertent discovery protocol for human remains and procedures for contacting the California Native American Heritage Commission (NAHC).

SB 18 & AB 52 (Tribal Cultural Resources), 2014

Provides the addition of a new point of evaluation under CEQA titled 'Cultural Resources' and defines steps and rules for tribal consultation.

Local

Humboldt County General Plan (Chapter 10, section 6, Cultural Resources)

Consistent with the goals of CEQA the CRHR, Humboldt County is committed to identifying, enhancing, respecting, and preserving cultural resources. Exceptions are provided in the case that consultation with the affiliated Tribe finds the resource not significant or a public benefit supersedes the value of the resource protection (CU-PU).

Humboldt County Commercial Medical Marijuana Land Use Ordinance (CMMLUO) no. 2559 (1.0)

55.4.10 c) Describes an applicant's responsibility to establish the existence and location of any Tribal Cultural Resources for the purpose of maintaining a minimum of a 600-foot setback. 55.4.10 o) Acknowledges that the county has the right to consult with local Tribes if the cultivation occurs in an area of Traditional Tribal Cultural Affiliation.

Existing Conditions

Historically, the project area was occupied by the Nongatl, part of the Southern Athabaskan peoples. Larabee Creek is noted as having supported multiple villages, though it is not clear which tribe controlled the area of where the boundary of influence was.

Euro-Americans are thought to have first entered the region in 1826, with an increase in settlement occurring in 1848 with the gold rush. Early records indicate that the land was occupied by ranchers in 1873 with a cabin mapped less than 1/2 mile southeast of the project area.

Analysis of Potential Impacts

The project APN has had multiple cultural resource surveys. The first surveys of the proposed cultivation area (45.1 acres) and existing cultivation area (28.9 acres) were performed by Alta Archaeological Consulting in July and August of 2017 (DeGeorgey, Sept 2017 & Jan 2019)). Additional field surveys covered the proposed pond area (14.2 acres); these were performed the Archaeological Research and Supply Company in May of 2021 (Lanthier & Angeloff, July 2021) Together, the professional field surveys covered 88.2 acres of the project parcel; this area included all areas (and a buffer) of potential project development.

No cultural resources were identified within the project area [*existing or proposed*] as a result of the 2017 or 2021 records search, literature reviews, or consultation with Native American groups.

The 2017 archaeological field survey of the proposed project area identified one potentially significant cultural resource (Site 40-1) as present within an area that had been proposed as potential project area. In addition, an isolated prehistoric resource was noted (ISO 40-1), but was located outside of the proposed cultivation area and would not be impacted by the project.

The 2017 archeological field survey of the existing cultivation area found two isolated artifacts.

The 2021 archaeological field survey did not identify any significant cultural resources in or around the surveyed area; there were no historic resources and six isolated prehistoric cultural resources located as a result of this survey.

Discussion of Significance

a-c) Less than Significant with Mitigation Incorporated. In order to avoid disturbing cultural resources identified in the 2017 survey of the proposed project area, the project proponents have modified the proposed project area. Ongoing protection will be provided with the implementation of the Environmentally Sensitive Area (ESA) Action Plan, as developed by the archeology consultant, and reproduced below as *Mitigation Measure- Cultural Resources 1*.

Due to the sensitive nature of the area and in order to ensure that potential future discoveries by contractors or employees are correctly and respectfully managed as the project area as it is scraped/graded by contractors and tilled by employees, standard Inadvertent Discovery Protocols (*Unanticipated Discovery of Cultural Resources* and *Inadvertent Discovery of Human Remains*), included below as *Mitigation Measure- Cultural Resources 2*, will be observed.

By including an ESA Action Plan and by observing standard Inadvertent Discovery Protocols, the project will not significantly disturb human remains or cause a substantial adverse change in the significance of a historical or archeological resource pursuant to §15064.5.

Mitigation

<u>Mitigation Measure - Cultural Resources 1:</u> To ensure that the identified cultural resources are not adversely affected by the proposed project, the Archeology Report provides the following mitigation:

Avoidance of Cultural Resources

This Environmentally Sensitive Area (ESA) Action Plan provides guidance to ensure that Site 40-1 is not inadvertently affected by construction or cultivation activities. The ESA calls for no ground disturbing activities to occur within the limits of Site 40-1. No staging, equipment parking, or laydown of materials shall occur within the ESA. Within the ESA all vehicle traffic will be confined to within existing roadways.

The ESA shall consist of colored stakes placed every 30 feet along the perimeter of the recorded site limits to ensure that no ground disturbing activities associated with the project are allowed into this area without appropriate archaeological and Native American monitors. The ESA boundaries will allow traffic and equipment to move through the ESAs and will provide personnel with clearly defined limits where ground disturbance can take place. Ground disturbing construction activities, however, will be allowed to take place within an ESA only in the presence of archaeological and Native American monitors. The ESA stakes will be erected as a first order of work and prior to any construction/cultivation activities under the direction of a qualified professional archaeologist.

<u>Mitigation Measure - Cultural Resources 2:</u> To ensure that accidentally discovered cultural resources or human remains are not adversely affected by the proposed project, all project employees that will be breaking ground (project construction, tilling, etc.) will be appraised of the accidental discovery protocols, described below. The project proponent will deliver the protocols as an oral presentation or in writing. All employees will acknowledge that they have heard/read the protocols by signing their names. The project proponent will deliver the signed document to the Humboldt County Planning and Building Department.

Unanticipated Discovery of Cultural Resources

If previously unidentified cultural resources are encountered during project implementation, avoid altering the materials and their stratigraphic context. A qualified professional archaeologist should be contacted to evaluate the situation. Project personnel should not collect cultural resources. Prehistoric resources include, but are not limited to, chert or obsidian flakes, projectile points, mortars, pestles, and dark friable soil containing shell and bone dietary debris, heat-affected rock, or human burials. Historic resources include stone or abode foundations or walls; structures and remains with square nails; and refuse deposits or bottle dumps, often located in old wells or privies.

Inadvertent Discovery of Human Remains

If human remains are discovered during project construction, work will stop at the discovery location, within 20 meters (66 feet), and any nearby area reasonably suspected to overlie adjacent to human remains (Public Resources Code, Section 7050.5). The Humboldt County coroner will be contacted to determine if the cause of death must be investigated. If the coroner determines that the remains are of Native American origin, it is necessary to comply with state laws relating to the disposition of Native American burials, which fall within the jurisdiction of the NAHC (Public Resources Code, Section 5097). The coroner will contact the NAHC. The descendants or most likely descendants of the deceased will be contacted, and work will not resume until they have made a recommendation to the landowner or the person responsible for the excavation work for means of treatment and disposition, with appropriate dignity, of the human remains and any associated grave goods, as provided in Public Resources Code, Section 5097.98.

4.6 ENERGY

Issues and Supporting Information	Potentially Significant Impact	Less Than Significant with Mitigation Incorporated	Less Than Significant Impact	No Impact
Would the Project:				
a) Result in potentially significant environmental impact due to wasteful, inefficient, or unnecessary consumption of energy resources, during project construction or operation?			X	
b) Conflict with or obstruct a state or local plan for renewable energy or energy efficiency?				X

Regulatory Setting

State

State of California, Building Energy Efficiency Standards (Title 24)

California has established energy requirements for new residential and commercial construction; generally known as Title 24. These standards are updated every three (3) years and form a key component of California's zero net energy (ZNE) goal as described in the California Energy Efficiency Strategic Plan. In this plan, all new commercial construction will be ZNE by 2030. The Title 24 requirements for new constructions (commercial and residential) include detailed energy calculations, ventilation, and lighting improvements. Additionally, Title 24 requires (in effect in 2020) solar offsets for new residential construction.

State of California, Department of Food and Agriculture, CalCannabis

• § 8102(s); § 8305; § 8306.

County

Humboldt County General Plan (Part 3, Ch 12, Energy)

• E-G1/E-P5. Regional Energy Authority.

The county is actively pursuing partnerships with alternative energy providers and attempting to streamline permitting for alternative energy sources. To that end, Humboldt County is one of the governing agencies of the Redwood Coast Energy Authority; whose purpose is:

To develop and implement sustainable energy initiatives that reduce energy demand, increase energy efficiency, and advance the use of clean, efficient and renewable resources available in the region for the benefit of the Member agencies and their constituents.

• E-IM14

Local regulations and requirements for general residential and commercial energy consumption are not yet standardized. In the 2017 General Plan Update, the county declared the intention to "adopt a residential and commercial energy conservation ordinance for building construction and retrofit that establishes energy conservation incentives and performance standards for projects exceeding state building codes".

Humboldt County Commercial Cultivation and Land Use Ordinance, No. 2559 & 2599 Ordinance 2559 (1.0)

55.4.8.3

Humboldt County has developed specific energy requirements for cannabis cultivation. In the Humboldt County Commercial Cultivation and Land Use Ordinance No. 2559 (known as 1.0), the county specifically describes renewable energy requirements for indoor cultivation as being composed of 100% renewable source power or on-site zero net energy; and energy not from renewable sources are to be balanced with carbon offsets. According to the Ordinance 1.0, "indoor" means cultivation using exclusively artificial lighting. Energy for mixed-light cultivation and outdoor cultivation is not described in Ordinance 1.0.

Ordinance 2599 (2.0)

55.4.1.12.5

In the more recent iteration of the Humboldt County Commercial Cultivation and Land Use Ordinance, No. 2599 (known as 2.0), all cultivation, manufacturing, or processing activities that have grid power must be supplied from 100% renewable sources or from non-renewable sources with the purchase of carbon offset credits.

Existing Conditions

According to the General Plan (2017 update), Humboldt County receives most of its primary energy from out of the area (90% of Humboldt's natural gas is imported). However, there are some natural gas fields near Tomkins Hill and in the Grizzly Bluff area near Alton. The other locally available energy source is the energy produced from local biomass resources – these are wood residues from lumber mills and are anticipated to expand to utilize logging slash, forest thinning and/or other fuel load reduction techniques. Currently, local biomass resources provide 25-30% of the area's electrical needs.

In the updated General Plan, the county encourages solar and alternative energy production through specific allowances for alternative energy infrastructure (height exceptions and setback allowances) as well as large scale support of county wide systems development and ongoing support of the existing Community Choice Program (Redwood Coast Energy Authority).

The California Department of Food and Agriculture (CDFA) that regulates and manages cannabis permitting (Cal Cannabis) has specific renewable energy requirements that will apply to indoor and Tier 2 mixed light licenses in 2023. Tier 2 mixed light licenses are those that use artificial lighting at a rate of six (6) and below or equal to 25 watts per square foot. Beginning January 1st, 2023, cultivators will "ensure that electrical power used for commercial cannabis activity meets the average electricity greenhouse gas emissions intensity required by their local utility provider." While the project does not fall into these categories, the need to reduce greenhouse gas emissions is a part of the ongoing changes in state and local legislation.

Analysis of Potential Impacts

The project proposes adding additional six (6) acres of outdoor (full term and light deprivation) to the existing full term 16,800 sq. ft. of existing garden and expanding the propagation space from 2,000 sq. ft. to 10,000 sq. ft. The expansion will also include a drying and storage facility (Multi-Use Building with septic), a 2,200,000 rainwater catchment pond, and 1,000,000 gallon rainwater catchment tank. Because PG&E power is not available to the project, the project will build an alternative energy system.

The project is currently working with Six Rivers Solar (Eureka) to develop an integrated alternative energy system that will provide climate control systems for the Multi-Use Building as well as provide electric energy for project lights. The interior climate control system for the Multi-Use Building includes a 100-foot long earth tube that will be buried 12 feet underground and have a diameter of four (4) feet and will include a passive (unpowered) exhaust fan. Climate control will also include a solar water heating component (roof mounted) that will provide hot water for the restrooms and an in-slab hydronic system for interior space heating. The roof of the Multi-Use Building will carry a solar electric array that will provide electricity for the interior and exterior lights and equipment in the Multi-Use Building and power security systems. The propagation greenhouse located near the 16,800 sq. ft. existing garden and the four (4) proposed propagation greenhouses on Sherman Flat will have a freestanding solar array with backup batteries (30 kwh) that will provide the electricity necessary to run the greenhouse fans and lights; the batteries will be available as a source of power during evenings/nights and during cloudy days. The solar requirements will be evaluated and designed by the project's electrical engineer (Norm Ehlrich) and located adjacent to the greenhouses.

Currently onsite, there is an existing small solar collection system (seven (7) panels) that provides the necessary electricity to power the well pump during most weather conditions. The project is inactive and no people are on site during the winter months (late Nov-Feb); the cultivators have determined that a battery bank is unnecessary and do not plan to add batteries to the well pump system.

The alternative energy system will be in place by of the end of Phase III. During Phase I-II, the project will use two (2) gasoline powered generators (Honda 3000 and 7000) to run the propagation lights and fans in the propagation greenhouses and for harvest drying. During Phase II and III, an additional Honda 7000iS may be used in the fall to run dehumidifiers and fans in the Multi-Use Building. It is estimated that the generators will be active for eight (8) weeks for propagation and 2.5 weeks for drying during Phase I and for up to 16 weeks for propagation and up to 6.5 weeks for drying during Phase II. Phase III will likely decrease generator time, but actual hours will depend on timing of alternative energy system installation.

When the alternative energy system is active during Phase III, the generators will be discontinued to the extent possible, with most electrical power needs will be met through the alternative energy system. These needs include, but are not limited to, supplemental lighting in the propagation greenhouses, work space lighting, fans, dehumidifiers, and electric trimmers (if used) in the Multi-Use Building as well as heating and cooling systems.

At the conclusion of Phase III, the alternative energy system will be evaluated and improved if necessary, such that Phase IV will include zero use of petroleum based fuels for energy.

The materials and dimensions of the propagation greenhouses are known (have been built before by project proponents). The Multi-Use Building is engineered (Appendix D) and, like many steel buildings,

is expected to be constructed on site with a portable roll forming machine (for standing seam steel siding/roofing). The project, therefore, expects an efficient work period with very little wasted materials. The construction of the propagation greenhouses and the Multi-Use Building will not include multiple small deliveries of materials or extra deliveries and pickups due to miscalculations (over ordering). All project construction will take place during working, daylight hours and will not require night lighting.

If the project has not fully installed, tested, and improved the solar system by the year 2025, the project will, nonetheless, remove all gasoline/diesel generator support for the project and only those components that can be supported by onsite solar power and alternative energy systems will continue.

Discussion of Significance

a) Less Than Significant Impact. The implementation of the project as proposed will not have a significant impact on the environment due to wasteful, inefficient, or unnecessary consumption of energy resources during project construction or operation. Project construction will only take place during daytime hours and utilize efficient construction methods (reduced overbuying and returns of materials) by constructing the large Multi-Use Building (7200) sq. ft.) with steel framing and siding/roofing and utilizing a propagation greenhouse structure that is familiar to the proponents. The cannabis propagation greenhouses are designed to supplement the natural energy of the sun, which will support most of the cannabis growing cycle. The entire cultivation area, six (6) acres proposed and existing 16,800 sq. ft. is outdoor cultivation; light deprivation does not add lighting or fans. These areas will never rely on any energy source other than the sun for growth and flowering.

b) No Impact. The project will not conflict with or obstruct a state or local plan for renewable energy or energy efficiency. Under the county's cannabis cultivation Ordinance no. 2559, generators are an allowable component of a cultivation plan. As the Multi-Use Building is new construction, all of California's applicable energy saving requirements will apply to this project (Title 24). Beginning in Phase III and fully online in Phase IV, the project will draw 100% of its power from renewable sources. This is in line with local and state efforts to increase renewable energy use.

Cumulative Impact

The alternative energy system proposed for installation in Phase III means that this outdoor cultivation project, with propagation and six (6) acres and 16,800 sq. ft. of outdoor cultivation with onsite drying, will use 100% renewable energy. This project supports CA energy goals for a clean energy future. The project will not have significantly cumulative impact on Energy.

4.7 GEOLOGY AND SOILS

Issues and Supporting Information	Potentially Significant Impact	Less Than Significant with Mitigation Incorporated	Less Than Significant Impact	No Impact
Would the Project:				
a) Directly or indirectly cause potential substantial adverse effects, including the risk of loss, injury, or death involving:			X	
i) Rupture of a known earthquake fault, as delineated on the most recent Alquist-Priolo Earthquake Fault Zoning Map issued by the State Geologist for the area or based on other substantial evidence of a known fault? Refer to Division of Mines and Geology Special Publication 42.				X
ii) Strong seismic ground shaking?			X	
iii) Seismic-related ground failure, including liquefaction?				X
iv) Landslides?			X	
b) Result in substantial soil erosion or the loss of topsoil?				X
c) Be located on a geologic unit or soil that is unstable or that would become unstable as a result of the project, and potentially result in onsite or offsite landslide, lateral spreading, subsidence, liquefaction or collapse?			X	
d) Be located on expansive soil, as defined in Table 18-1-B of the Uniform Building Code (1994), creating substantial direct or indirect risks to life or property?				X
e) Have soils incapable of adequately supporting the use of septic tanks or alternative wastewater disposal systems where sewers are not available for the disposal of wastewater?				X
f) Directly or indirectly destroy a unique paleontological resource or site or unique geologic feature?				X

Regulatory Setting

<u>State</u> California Alquist-Priolo Earthquake Fault Zoning Act (1972) The purpose of this law is to mitigate the hazard of surface fault rupture by regulating development on or near active faults.

California Seismic Hazards Mapping Act (1990)

The purpose of this law is to identify and map areas at risk of strong seismic shaking, landslides, potential liquefaction, and other possible risk area. The local authority is to use the information when reviewing projects with discretionary permits.

California Public Resources Code, Ch 17, Sec 5097.5 Archeological, Paleontological, and Historical Sites

Outlines the parameters of the State's jurisdiction (public lands only) over known or buried archeological, paleontological, and historical sites. CEQA, Appendix G requires evaluation of these resources on private lands.

California Building Code, 2016; Chapter 18 (1803.5.3 Expansive soil)

Soils meeting all four (4) of the following provisions shall be considered expansive, except that tests to show compliance with Items 1, 2, and 3 shall not be required if the test prescribed in Item 4 is conducted:

Plasticity index (PI) of 15 or greater, determined in accordance with ASTM D4318.

- 1. More than 10 percent of the soil particles pass a No. 200 sieve (75 μ m), determined in accordance with ASTM D422.
- 2. More than 10 percent of the soil particles are less than 5 micrometers in size, determined in accordance with ASTM D422.
- 3. Expansion index greater than 20, determined in accordance with ASTM D4829.

Regional

Humboldt County General Plan (2017 Update) Part 4, Health and Safety

• S-P11.

Site Suitability. New development may be approved only if it can be demonstrated that the proposed development will neither create nor significantly contribute to, or be impacted by, geologic instability or geologic hazards.

• S-S1.

Geologic Report Requirements. Site specific reports addressing geologic hazards and geologic conditions shall be required as part of the review of discretionary development and ministerial permits. Geologic reports shall be required and prepared consistent with land use regulations (Title III, Land Use and Development, Division 3, Building Regulations, Chapter 6—Geologic Hazards.)

• S-S2.

Landslide Maps. Utilize California Division of Mines and Geology, North Coast Watersheds landslide mapping as information to assist in review of developments.

• S-S3.

Alquist-Priolo Fault Hazard Zones. Utilize California Mines and Geology Board Policies and Criteria for Alquist-Priolo Fault Hazard Z

 S-S5.Flood Regulations. Regulatory standards for flood mitigation shall be based on FEMA Flood Insurance Rate Maps and regulations and local ordinances.

Humboldt County Code, Section 331-14 -Grading, Excavation, Erosion, and Sedimentation Control This section describes the requirements and thresholds for grading permits and associated engineering reports.

• Grading permit for any activity disturbing greater than 50 cubic yards of material.

• Grading of more than 5,000 cubic yards of material must be conducted in accordance with an approved grading plan prepared by a civil engineer and including a soils engineering report and engineering geology report prepared by a licensed professional.

Humboldt County Commercial Medical Marijuana Land Use Ordinance (CMMLUO) no.2559 (1.0)

- 55.4.8.2.1 Approvals for New Outdoor and Mixed-Light Cultivation Areas
 - The natural slope of the land is 15% or less.

Existing Conditions

Geologic Structure

A general geological review comes, in part, from the Northern California and the National Resources Conservation Service (NRCS) Soil Survey data and the work of R.J. McLaughlin, et. al (USGS, 2000) in the Geology of the Cape Mendocino, Eureka, Garberville, and Southwestern Part of the Hayfork 30 x60 Minute Quadrangles and Adjacent Offshore Area. Site specific geological information is available via the well log, pump test and a recent assessment of hydrologic connectivity from engineering geologist David Lindberg (Appendix E).

The regional geologic structure consists of north-northwest-trending, fault bounded blocks of Franciscan Complex mélange and meta-sandstone. The Mule Ridge Fault Zone is less than two miles east of the project site (Figure 17).

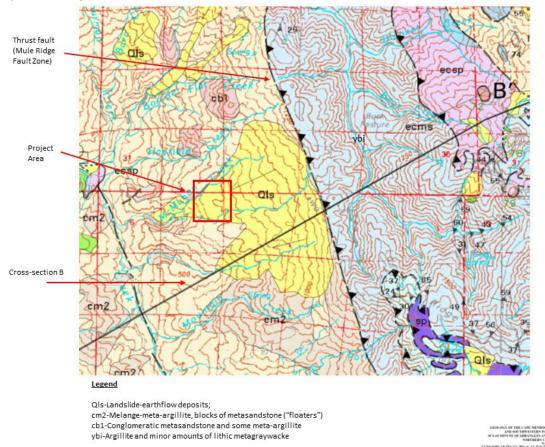


Figure 17. Geology of Project Site; modified from McLaughlin, 2000

Bedrock and Surficial Deposits

McLaughlin et. al. describes the surficial geology (includes materials that overlie bedrock) within the proposed project area (Sherman Flat) as 'Qls: Extensive landslide complex (earthflow) consisting of poorly sorted clay, meta-argillite and meta sandstone rock fragments, and blocks of coherent graywacke. Landscapes exhibit irregular, lumpy topography, with numerous springs, seeps, sag ponds and wetlands; hillslopes lack well incised drainage features. Shallow groundwater perches on a dense clay layer at concave to planar hillslope locations or dense, weakly fractured argillite on some convex to planar hillslope locations. Seeps and springs are evident in hillslope swales and along margins of toeslopes. Sherman Flat closely matches this description in that the area has multiple wetlands, supported by soils with high clay content with the toe slope of the flat exhibiting characteristic seeps and slope wetlands (Section 4.4).

Underlying the landslide complex would be the regionally common Central Belt Melange (cm1) and Central Belt broken formation sandstone (cm2). According to the geologic report by David Lindberg (2021), the determination of cm2 is easily seen in the field as outcrops of oak covered knolls and ridges rising out of and around landslide deposits as broken formation sandstone supports oak woodlands.

Soils

Soils within the proposed project area are mapped by the NRCS as Map Unit 4421—Highyork-Elkcamp-Airstrip complex. Such soil series, described as "complex" units are mapped at very coarse scale, and soil qualities onsite may be some combination of the three soil series, or of an entirely different quality. Highyork soils in the project map unit are estimated to be 50% of all soils. Highyork soils are very deep (>60" to bedrock) somewhat poorly-drained, with redoximorphic features related to wet season saturation starting at a depth > 12". Redoximorphic refers to a type of mottling (pattern) that is associated with periodic saturation and resulting anaerobic conditions in a soil. Soil textures are silt loam or loam in the very dark brown or black surface horizons, and clay to a depth of 70", with redoximorphic features throughout. Highyork is derived of sandstone or schist earthflow deposits. Elkcamp soils, 25% of the map unit, are very deep and well drained, with redoximorphic features related to wet season saturation starting a depth of >40". Soils often have a significant amount of rock fragments derived from mudstone and sandstone in the subsurface. Airstrip soils, 15% of the map unit, are moderately deep (20 to 40 inches to bedrock) and well drained. Soils textures are gravelly loam is the very dark brown to black surface horizon and very gravelly loam in subsurface horizons (NRCS, 2021).

Available data and field observations indicate that the soils were developed on earthflow or other landslide deposits and that, while the transmissivity of the Highyork-Elkcamp-Airstrip complex is described as low to moderately high, the presence of ephemeral ponds and vernal pools means that the site specific soil transmissivity is low.

Existing Well and Geologic Context

Well data, overall, supports geologic mapping within the project site (Table 18). The well log show topsoil from the soil surface to a depth of 25 feet and clay from 25 to 40 feet. While the topsoil determination is likely to be more accurately described as 0-2ft, this mistake is likely to be a result of the chaotic and heterogeneous deposits found in the Qls landslide materials, which occupy the upmost layers. The landslide 'slip plane' is likely present at the top of the "Franciscan shale" or meta-argillite noted from

40 to 90 feet depth that is described by the Central Belt melange (cm1). The lowest layers of the well log describe the Central Belt broken sandstone formation with consolidated and fractured sandstone present from 90 to 200 feet.

Depth from Surface (ft to ft)		Description
0	25	Topsoil
25	40	Clay
40	90	Franciscan Shale
90	110	Solid Blu Sandstone
110	140	Frac ""
140	200	Solid ""

Table 18. Geologic Log for project well - Reproduced from Well Completion Report

The well, in the context of the geologic structure of the site as well appears to access an aquifer between 110 to 140 feet below ground that exist within a layer of fractured water bearing sandstone that is hydrologically disconnected from the upper layer of landslide deposits. Engineering geologist, David Lindberg, in his 2021 review of the well concludes that the observable nearby surface water features are confined to the Qls surface layer that dips to the southwest (seeps, slope wetlands, etc.); while, consistent with regional geology, the underlying broken the sandstone layer dips to the northeast. This directional element of flow, combined with the low transmissivity of the surface layer leads the report to conclude that the well is drawing from an aquifer the has no hydrologic connection to or influence on the surface flow in McMahan creek, nearby ephemeral wetlands, ponds or vernal pools, or the ephemeral McMahan tributary.

Discussion of Significance

a) Less than Significant. The proposed project will not directly or indirectly cause potential substantial adverse effects, including the risk of loss, injury, or death involving:

i) Fault rupture. The project is outside any Alquist-Priolo Fault Zones (as mapped by Hum GIS). According to the Revised Special Publication 42 from the California Department of Conservation (2018), the purpose of the Alquist-Priolo Earthquake Fault Zoning Act is to regulate development near active faults so as to mitigate the hazard of surface fault rupture As mapped by Humboldt County's GIS, there is an unnamed fault, or fault trace, approximately 3.2 miles South of the project area near Blocksburg; approximately 5.0 miles to the west of the project area is the Eaton Roughs fault zone and 5.0 miles to the east is the Mule Ridge Fault Zone. No nearby fault is identified as an Alquist-Priolo Fault Zone. **No Impact.**

ii) Strong seismic ground shaking. The likely impact of strong seismic ground shaking combines the proximity to a fault with the underlying soil composition. The geologic unit of the area is described as Geologic Unit (NEHRP Soil Type) C. This is in the middle of the scale for seismic wave amplification. As mapped by Humboldt County's GIS, there is an unnamed fault, or fault trace, approximately 3.2 miles South of the project area near Blocksburg; approximately 5.0 miles to the west of the project area is the Eaton Roughs fault zone and 5.0 miles to the east is the Mule Ridge Fault Zone. The California building codes accommodate a large range of ground acceleration numbers as part of building in

California, a state that experiences earthquakes regularly. The industrial Multi-Use Building, will be built to the standards of the CA building code. The 200,000 gallon rainwater catchment tank will be sited by professional engineers. The CA building code accounts for seismic shaking, so the addition of the planned Multi-Use Building and the proposed propagation greenhouse structures will have a **Less Than Significant** impact on the potential for loss, injury, or death.

iii) Liquefaction. The project is not in a mapped potential liquefaction zone. The parcels are outside of an area of potential liquefaction; the nearest zone, according to the Humboldt County GIS, that has liquefaction potential is almost 30 miles northwest of the project area near Rio Dell on the Eel River. The parcels are located over 1000 feet above and over 1.75 miles (to the west) away from Larabee Creek, the nearest FEMA 100yr and 500yr predicted flood zone area. The project development is not located on alluvial flood plain soils or coastal sands, soil types that pose the highest liquefaction hazard (Humboldt County, 2017). All groundwater from the well will be used at agronomic rates and no agricultural runoff or excessive deep percolation or saturation is expected. Rainwater from the Multi-Use building will be managed through french drains, infiltration trenches and additional or additional rainwater catchment as funding allows. **No Impact.**

iv) Landslides. According to the Humboldt GIS map (reflecting the authoritative Landslide Inventory compiled by the California Dept. of Conservation and mapped by the California Geological Society), there is no data providing mapped landslides on or immediately adjacent to the project parcels. The USGS mapping, while describing the surficial geology as derived from earthflow, does not indicate that there would be an increased risk of landslides. The scale of the earthflow is that of regional formation, not that of active impacts to surface features. There are no active landslides at the proposed project area, and neither were any observed on the access road between Alderpoint road and the project area. The site development will not disrupt the foot of any recent landslide that could impact environments downslope. The area will experience irrigation, but deep percolation is not expected, nor desired. The project will have **Less Than Significant Impact** on Landslides. At this time, the California Department of Conservation, Division of Mines and Geology does not have any mapped historic landslides data available for the project area (CA dept of Conservation and mapped by Hum GIS).

b) No Impact. The project will not contribute to the loss of topsoil. The project will plant all proposed additional cannabis acreage (six (6) acres) directly into the ground. The individual plant areas will be hand tilled and fertilized. After fertilization, the plant areas will receive transplants from the propagation greenhouses; no topsoil will be lost in this process. There will be some scraping to build the Multi-Use Building and to establish the pad for the rainwater catchment tank. These areas are on low slope areas (<15%) and will require minimal grading. The large Multi-Use Building (7,200 sq. ft.) is a rebuild of a burned down barn and will only be 'bladed' to clear the area. The construction of the rainwater catchment pond will move 6385 cubic yards. Any soil removed through grading/blading will be relocated out of riparian setbacks where it will be contoured to the natural slope and reseeded with a native plant mix. Straw will be applied at a rate of two (2) tons per acre if determined to be necessary based on site conditions (slope, wind exposure, etc.).

The project will add four (4) new propagation greenhouses for a total of five 5) on the project parcel. The proposed greenhouses, like the existing greenhouse, will be built directly on the native land; the topsoil will remain in place, covered with weed matting to provide a stable and dust-free surface.

No topsoil will be lost to wind erosion. The earthwork portions of the project (Phase I, Part 1 and Phase II, Part 1) of the project are expected to last a combined total of approximately two to three (2-3) weeks. During these times, the project will utilize water (zero to three (0-3) times per day as necessary; to be determined by soil moisture level and meteorological conditions) to keep dust from becoming airborne. Water may be applied to roads, spoils piles, and grading/scraping areas during earthmoving. This will result in zero (0) loss, or a negligible loss, of topsoil during construction. All cut and fill is expected to be balanced on the property; no topsoil will be physically removed from the site. Project operations will not impact topsoil in that the soil will remain in place (gravel added on top of dirt roads, weed matting on top of native ground in propagation greenhouses) with the addition of gravel on roads and in greenhouses.

Project construction will limit wet erosion of soil (mobilization of sediment) through scheduling and use of erosion control BMPs. All work will take place during the dry season; ideally occurring in early spring when the ground is moist, but without standing water. The project will implement construction BMPs including the installation of preventative wattles around bare soil areas (downslope of disturbed areas not on-grade), and immediate (within seven (7) days of disturbance) reseeding of bare ground. The amount of sediment captured by wattles is expected to be minimal and will remain in place. The project operations will maintain the erosion control system by promoting vegetation growth and checking wattles for effectiveness and intactness.

c) Less Than Significant Impact. The proposed project development will not be located on a geologic unit that would become unstable as a result of the project, and potentially result in onsite or offsite landslide, lateral spreading, subsidence, liquefaction, or collapse. The area collects water in the seasonal and perennial wetlands and there are multiple streams in the area, but there is no indication (mapped occurrences or published evaluation of risk) that liquefaction or subsidence would be recognized as a hazard in the project vicinity.

The number of landslides and the potential for slope instability, both active and inactive (dormant), is comparable to other hillsides in southern Humboldt County. The project parcel, as a whole, has a relative slope stability of 'High Instability' (Hum GIS). This rating was a result of the digitizing of the 1984 Humboldt County General Plan Geologic Map. In the 1984 and 2017 General Plan, Humboldt County specifies that the level of detail and accuracy of the geologic maps is variable and more specific onsite review is often necessary (Part 1, 2.6). A specific review of the proposed project location means first understanding the fundamental components involved in determining relative slope stability. In 1979, the USGS released a professional publication (PP 944) titled, "Relative Slope Stability and Land-Use Planning." This document outlined the four (4) most important factors that cause slope failures as (1) the nature of the underlying bedrock or unconsolidated deposits, (2) the angle of slope, (3) rainfall, and (4) the presence of older landslide deposits. Humboldt county identifies six (6) factors relating to landslide susceptibility: (1) type and structure of earth materials, (2) steepness of slope, (3) water, (4) vegetation, (5) erosion, and (6) earthquake-generated ground shaking (Part 4, 14.3; 2017). Of all of these, the most

relevant to this project is slope, an established indicator of landslide susceptibility. Most landslides, irrespective of other factors, occur on slopes greater than 15% slope (USGS, 1979).

The project cultivation will occur on slopes less than 15%; the proposed rainwater catchment tank and propagation greenhouses will be located on slopes less than 15% and the Multi-Use Building will be located on slopes less than 15%. Therefore, while the underlying geology and the hilly nature of the area may contribute to the generalized rating of 'High Instability,' the project's proposal for limited development and inground cultivation on a grassy, low slope area means that the project will not contribute significantly to the risk of future landslides, lateral spreading, subsidence, liquefaction, or collapse.

d) No Impact. Expansive soils swell or shrink with increases in moist content and shrink with decrease in moisture content. Smectite clay minerals are most susceptible to expansion. The project parcels' soils were evaluated by an engineer that produced a Prime Agricultural Soils Review and a general Soils Report (Appendix E). The Prime Ag Soils Report concludes that all of the soil in the project area can be classified as Class I soils (Prime Ag). Prime Ag soils are not considered expansive soils, as defined in Table 18-1-B of the Uniform Building Code (1994).

e) No Impact. The project will not have soils incapable of adequately supporting the use of septic tanks. A septic system is planned for installation adjacent to the Multi-Use Building (to support the ADA restrooms and handwashing planned for project employee use). Septic suitability soil testing has been performed (Appendix E) in the area; the suitability testing demonstrated that, in at least two locations, a standard septic system would be adequate. Additionally, the project area is not in an area identified by Humboldt County as being within a Variance Prohibition Area. The project will secure a septic permit with all testing and design standards as required by the Humboldt Department of Environmental Health.

f) No Impact. The project will not directly or indirectly destroy a unique geologic feature as there are no unique geologic features on the parcels. By implementing the mitigation described in the Cultural Resources section, 4.5, and establishing an Environmentally Sensitive Area Buffer around the cultural resource discovered by the archeologists (Alta, 2017), there will be a less than significant impact paleontological resources on the project parcel. Standardized inadvertent discovery protocols will be incorporated.

Cumulative Impact

As described previously, the project will develop four (4) additional greenhouses for propagation and a rainwater catchment tank on low slope areas, add a rainwater catchment pond, additional outdoor cultivation on low slope areas (in ground cultivation with hand tilling only), rebuild a burned down barn, and improve existing access roads. Because the project will avoid overwatering (automated drip system), is developing an area with low slopes, the cumulative effects of this project will not create a more unstable geologic and edaphic environment than exists at present.

4.8 GREENHOUSE GAS EMISSIONS

Issues and Supporting Information	Potentially Significant Impact	Less Than Significant with Mitigation Incorporated	Less Than Significant Impact	No Impact
Would the project:				
a) Generate greenhouse gas emissions, either directly or indirectly, that may have a significant impact on the environment?			X	
b) Conflict with an applicable plan, policy or regulation adopted for the purpose of reducing the emissions of greenhouse gases?				X

Regulatory Setting

State

Executive Order B-30-15:

Sets a greenhouse gas emissions reduction goal of 40 percent below 1990 levels by 2030.

 Senate Bill 32: Codifies the 2030 emissions reduction goal of Executive Order B-30-15 by requiring a reduction goal of 40 percent below 1990 by 2030.

CDFA CalCannabis Cultivation and Licensing Regulations, Cal. Code Regs. tit.3, § 8000 et seq.

• § 8102(s); § 8304(e); § 8305; § 8306

<u>County</u>

Climate Action Plan (CAP)

Compliance with state mandates for reduction in greenhouse gas emissions is best achieved at the regional scale. To this end, in 2019, Humboldt County, the Redwood Coast Energy Authority, and the cities of Arcata, Eureka, Blue Lake, Ferndale, Fortuna, Rio Dell and Trinidad began working together to create the regional CAP. The policies are in progress and no draft is available to date.

Humboldt County General Plan (Part 3, Ch 12, Energy)

E-G1/E-P5. Regional Energy Authority.

The county is actively pursuing partnerships with alternative energy providers and attempting to streamline permitting for alternative energy sources. To that end, Humboldt County is one of the governing agencies of the Redwood Coast Energy Authority; whose purpose is:

To develop and implement sustainable energy initiatives that reduce energy demand, increase energy efficiency, and advance the use of clean, efficient and renewable resources available in the region for the benefit of the Member agencies and their constituents.

Existing Conditions

Greenhouse Gas (GHG) Emissions are understood to result in an increase in the earth's average surface temperature commonly referred to as global warming. This change in global temperature is associated with long-term changes in precipitation, temperature, wind patterns, and other elements of the earth's climate system, known as climate change. These changes are now broadly attributed to GHG emissions, particularly those emissions that result from the human production and use of fossil fuels. Climate changes resulting from GHG emissions could produce an array of adverse environmental impacts including water supply shortages, severe drought, increased flooding, sea level rise, air pollution from increased formation of ground level ozone and particulate matter, ecosystem changes, increased wildfire risk, agricultural impacts, and ocean and terrestrial species impacts among other adverse effects.

In 2006, the state passed the Global Warming Solutions Act of 2006, commonly referred to as AB 32, which set the greenhouse gas emissions reduction goal for the State of California into law. The law requires that by 2020, state emissions must be reduced to 1990 levels by reducing greenhouse gas emissions from significant sources via regulation, market mechanisms, and other actions.

It should be noted that an individual project's GHG emissions will generally not result in direct impacts under CEQA, as the climate change issue is global in nature, however an individual project could be found to contribute to a potentially significant cumulative impact.

The gasses most commonly associated with climate change are identified as greenhouse gases and include carbon dioxide (CO₂), methane (CH₄), nitrous oxide (N₂O), and fluorinated gases. Carbon dioxide is commonly identified as a major contributor of climate change for several reasons: it remains in the climate for a very long time and has a very "high radiative efficiency", or ability to absorb energy. It is also the most common greenhouse gas emission. In 2017, CO₂ constituted 82% of all US greenhouse gas emissions (EPA, 2017). In California, CO₂ was 83% of the total greenhouse gas emissions (CARB, 2019).

Because carbon dioxide is the primary contributor of global climate change and the largest component of US greenhouse gas emissions, CO_2 will be evaluated in this document. The other greenhouse gasses, methane (CH₄), nitrous oxide (N₂O), and fluorinated gases will not be considered at this stage of evaluation for several reasons. Primarily, because the proposed project is not expected to have significant greenhouse gas impacts and the use of CO_2 provides clear indication of proximity to possible greenhouse gas thresholds. A close proximity to threshold would be expected to trigger further investigation.

Another reason that CO_2 alone will be used to evaluate greenhouse gas emissions in this document, is that the proposed project sees the largest contributions to emissions as a result of the project geography and subsequent motor vehicle use (Tables 19 and 20). The EPA (2018), describes the evaluation of other emissions, methane (CH4), nitrous oxide (N2O), and fluorinated gases, as dependent on the vehicle design (engine type and year) and maintenance. This lack of accuracy coupled with the fact that, on average, CO_2 emissions are 95-99% of the total greenhouse gas emissions from passenger vehicles means that the use of CO_2 as a means of determining greenhouse gas emissions is appropriate. The conversion of pounds of carbon dioxide per gallon of gas (19.5 lbs./gal) or diesel (22.4 lbs./gal) constituted the methodology used in the analyses below to determine potential project contributions to greenhouse gases.

Analysis of Potential Impacts: Project Construction

The total cumulative time for project construction is estimated to be a total of 16 weeks. The heavy equipment phase of construction is estimated to take three (3) weeks; the finishing phase of construction is estimated to take an additional 13 weeks. The construction components of the project include short term, specific goal oriented transportation trips that are not reoccurring. These are the delivery and return of earthmoving equipment and the delivery of project specific materials needed to achieve project construction goals (construction of the Multi-Use Building, the installation of the rainwater catchment tank and other water tanks, road rocking, installation of a septic system, and the alternative energy system.

The expected vehicle trips, frequency, and combined emissions from construction related vehicle use is detailed below in Table 19. The calculations below use Garberville as the source for construction vehicles and materials as a local business (Randall Sand & Gravel) was named as a likely source by the project contractor. This location was also used as a base for construction employee traffic in the absence of specific origin details. The analysis shows that construction related vehicle use could result in a one-time release of 62,513 pounds or **28.4 metric tons of carbon dioxide** into the environment.

Activity	Vehicle Type	Number of round trips for construction	Total miles traveled From Garberville = 70 miles roundtrip	Miles per gallon of fuel † D -diesel G- gasoline	Total gallons of fuel burned (miles/mpg)	CO ₂ pounds released per year 22.4lbs/1gal diesel 19.5 lbs./1gal gas
Deliver concrete	Concrete Truck	36	2,520	3.5†† (D)	720 gallons	16,128 lbs. CO ₂
Deliver excavator	Class 8 truck or truck and trailer	1	70	5.3 (G)	13.2 gallons	257.4 lbs. CO ₂
Deliver Backhoe/loader	Class 8 truck or truck and trailer	1	70	5.3 (G)	13.2 gallons	257.4 lbs. CO ₂
Deliver Gravel	Dump truck	1	70	5.3 (G)	13.2 gallons	257.4 lbs. CO ₂
Onsite transport of gravel/dirt	Dump truck	n/a	30 onsite miles	5.3 (G)	5.7 gallons	111.2 lbs. CO ₂
Dust abatement	Water truck	1	70	5.3 (G)	13.2 gallons	257.4 lbs. CO ₂
Deliver Compactor/roller	Class 8 truck or truck and trailer	1	70	5.3 (G)	13.2 gallons	257.4 lbs. CO ₂
Deliver Propane Tank	Class 8 truck or truck and trailer	1	70	5.3 (G)	13.2 gallons	257.4 lbs. CO ₂
Deliver Building Materials	Flatbed truck	5	350	6.5 (G)	53.8 gallons	1049.1 lbs. CO ₂
Construction Employees*	Light duty truck	560	39,200	17.5 (G)	2,240 gallons	43,680 lbs. CO ₂

Table 19. Project Construction Estimated GHG (Metric Tons of Carbon dioxide) From Vehicle Use

In the event that Eureka is the location from which construction equipment/vehicles are sources, the CO₂ release would be essentially doubled (from 70 miles round trip to closer to 140 miles round trip), resulting in an approximate release of 56.8 metric tons of CO₂.

It is also true that the equipment brought onto the site for use in construction (backhoe, dump trucks, water truck, etc.) will be burning fuel while onsite. The amount of fuel burned onsite and the corresponding amount of emissions released are directly related to the number and type of equipment onsite, including the engine year and horsepower (EPA 2010), the "duty hours" and "duty cycles" of the equipment use, where "cycles" is used to differentiate equipment activities (idling, hauling, digging, etc. (Lewis, 2009)), and even the specific haul routes of the proposed project site (Ahn, C., et al, 2009).

To reduce fuel consumption and GHG emissions, the project construction team will follow best practices and will not allow engines to idle. Fuel use will be limited to active work times. Active work times by heavy equipment will occur over a period of approximately two to three (2-3) weeks. No heavy equipment will be used during the finishing phases (building of the Multi-Use Building and proposed propagation greenhouses, electrical, plumbing, etc.).

Because this project proposes to use heavy equipment for a limited amount time and in support of agricultural activities on rural ranching land, the emissions from this onsite work is expected to be less than significant.

Analysis of Potential Impacts: Project Operations

The components of the project that will contribute to greenhouse gases are the use of propane gas as a primary heating source for the propagation greenhouses and Multi-Use Building, the vehicle traffic associated with the project operations (employees, delivery of supplies to the site, and product transport off site), and the use of generators during some project phases. A carbon neutral gasifier is proposed for Phase III; because gasifiers burn biomass, they are considered carbon neutral (EPA, 2018c), it will not produce significant emissions and will not be further discussed in this section.

Propane

Heating fuel for the project will be provided by propane. Propane is not regulated by the Aboveground Petroleum Storage Act (APSA) as it volatilizes when not under pressure. The propagation greenhouses and the Multi-Use Building will utilize propane heaters to manage climate during propagation and drying of the crop.

Propagation

The propagation greenhouses are expected to use between 25 to 50 gallons of propane per week (per greenhouse). In a typical year, propagation heating will only be needed in the spring (not anticipated for mid-season clones) for an average of eight (8) weeks. With three (3) propagation greenhouses running, Phase I will use 1,200 gallons of propane (6.8 MT of CO_2).

^{*} Assuming an average load of eight (8) cubic yards of concrete per truck; † Fleet Survey Final Report, Table 12; NRMCA, 2014

^{**} Assuming 20 yards per delivery with truck and trailer transfer option from Randall Sand and Gravel in Garberville

^{***}Construction employees (5 maximum onsite daily) will be onsite daily for the duration of the project (16 weeks maximum for all phases).

[†] Average Fuel Economy, FHA Highway Statistics, 2016; mpg given in 'Gasoline Gallon Equivalents'

^{† †} Concrete truck fuel economy from Fleet Survey Final Report, Table 12; NRMCA, 2014

During Phases II-IV, with all five (5) propagation greenhouses running, the average amount of propane used to heat propagation greenhouses will be **2,000 gallons of cumulative propane** for propagation greenhouse heating. Propane will be sourced from portable 100-pound bottles of propane (approx. 24 gallons each).

Drying

During Fall harvest, the drying room in the Multi-Use Building will be carefully controlled. Propane heat sourced from the Multi-Use Building's propane tank will be used during this time to bring up the ambient temperature in the Multi-Use Building; propane from 100-pound propane bottles will be used if Fall harvest drying is expanded into the propagation greenhouses. The mid-season, light deprivation harvest will not require supplemental heating as temperatures are usually already quite high at that time. Approximately 75 gallons of propane per week is anticipated during harvest season.

Phase I drying, estimating an average of one week of drying per acre of cannabis harvested, is expected to take a maximum of 2.5 weeks, and burn approximately 187.5 gallons of propane (1.06 MT of CO_2).

Phases II-IV includes drying 3 acres and 16,800 sq.ft. of outdoor and 3 acres of light deprivation; drying in the fall for Phase II-IV is estimated to take a maximum of 6.5 weeks and up to 487.5 gallons of propane. This number is expected to diminish in Phase III/IV, as the alternative energy system will also provide hydronic heating to the Multi-Use Building.

Therefore, during normal ongoing project operations (Phase II and Phase III), maximum annual propane use (propagation and drying) is estimated to reach **2,488 gallons of propane per year**.

Table 20. Annual Metric Tons of CO₂ from Propane - Propagation and Drying

Phase II-IV: Propagation I	Heating – 8 Weeks			
2000 Gal of Propane	x 12.5 pounds CO2 / Gallon of propane	= 25,000 lbs. CO ₂ (11.34 MT)		
Phase II-IV: Drying – 6.5 Weeks				
$487.5 - \frac{1}{\text{Gallon of propane}} = 6,094 \text{ lbs. CO}_2 (2.76 \text{ MT})$				
Ongoing Annual (Phase II-IV) Propane Use = $2,488$ gallons and 14.1 MT CO ₂				

According to the EPA Emission Factors for Greenhouse Inventories (2018), one (1) gallon of propane burned will result in 5.7 kg of CO₂, or 12.5 lbs. of CO₂. Using the conversion from the EPA, the heating from propane will contribute a maximum of **14.1 metric tons** of carbon dioxide to the atmosphere during every year. See Table 20 above.

Gasoline and Diesel

Vehicle Contributions

Carbon dioxide comes from many different sources, but the largest contributor of CO_2 in California is transportation. In 2017, transportation contributed 41% of total CO_2 in the state (EPA, 2019). The project has reoccurring vehicle traffic that will be consistent as part of normal project operations. The existing traffic includes the one to two (1-2) employees that the project uses to help plant, tend and harvest the

existing 16,800 sq. ft. garden (one to two (1-2) vehicles per day). When the proposed project operations are running, this traffic will increase to include additional employees and vehicle trips. During Phase I, the project will have an average of six (6) employees onsite per day. The vehicle traffic for project operations will also include weekly supply runs, seasonal clone pick-ups, and delivery of product and waste off site. The project will see a maximum of 6.25 vehicle trips per day during Phase I (see section 4.16). During Phase II/III, the number of employees will increase to 20-25 onsite per day. With the incorporation of one or more passenger vans (**Transportation Mitigation 1**), the employee travel will be reduced to two (2) trips per day; including weekly supply runs, seasonal clone pick-ups, and delivery of product and waste off site, the total daily average will be 2.25 trips per day during Phase II/III.

The expected vehicle trips, frequency, and combined annual emissions from operational vehicle use is detailed below. While the project will use employees and products that come from a variety of locations around the county, the calculations below, based on project proponents' descriptions, use Alderpoint as a maximum anticipated distance for employee travel (40 miles roundtrip) and Eureka as a maximum baseline source for weekly supply/chore runs and delivery of product (120 miles roundtrip).

Phase I - Based on the analysis below (Table 21), the estimated maximum production of operational CO_2 Emissions from Vehicles = 79,507 lbs. or **36 metric tons of CO_2**

Phase II/III - Based on the analysis below (Table 21), the estimated maximum production of operational CO_2 Emissions from Vehicles = 54,420 lbs. or **25 metric tons of CO₂**

Activity	Vehicle Type	Number of roundtrips /month (30 days)	Number of roundtrips /year The project is active March – November (240 days / 8 months)	Total miles traveled /year	Miles per gallon of fuel D -diesel G- gasoline	Total gallons of fuel burned (miles/mpg)	CO2 pounds released per year 22.4lbs/1gal diesel 19.5 lbs./1gal gas
Employee travel* Phase I: (6 personal vehicles making one roundtrip each)	Light duty truck/sedan	180	1,440	57,600	17.5 (G)†	3,291	64,174.5
Employee travel* Phase II-IV (van/s making 2 round trips)	12 or 15 passenger van	60	480	19,200	11 (G)†	1,745	39,088
Clone/potting soil pick up**	Truck & trailer	-	3	360	11 (D) ††	32.7	732.5
Product offsite**	Truck & trailer	-	6	720	11 (D) ††	65.5	1,467.2
Propane fuel delivery** (Refill every 6 months)	Propane truck	-	3	360	5 (G)†	72.0	1,404.0
Nutrients and supplies to site; Garbage and recycle off site**	Truck and trailer	5	48	5,760	11 (D) ††	523.6	11,728.6
-	ı	Phase I: Estin	mated Annual Oper	cational CO ₂ Emiss	sions from Vehicle	es = 79,507 lbs. or	36 metric tons of CC

Table 21. Project Operations Estimated Annual GHG (Metric Tons of Carbon dioxide) from Vehicle Use.

Phase II-IV: Estimated Annual Operational CO_2 Emissions from Vehicles = 54,420 lbs. or 25 metric tons of CO_2

* Number based on the expectation that employees will be traveling from as far away as Alderpoint (40 miles round trip).

** Number based on expectation that these trips will not extend past Eureka (max of 120 miles roundtrip)

† Average Fuel Economy, FHA Highway Statistics, 2016; mpg given in 'Gasoline Gallon Equivalents'

†† Fuel use numbers from project specific vehicle

Generator Contributions

Propagation

During the initial phases of the project, Phase I and Phase II, the project will use gasoline powered generators ((1) Honda EU3000iS and (up to 2) Honda EU7000iS) as a primary power source.

During Phase I, a Honda 3000iS gasoline generator will run the supplemental lighting and fans in the existing (1) propagation greenhouse at the existing garden and a Honda EU7000iS generator will run the supplemental lighting and fans in two (2) of the proposed propagation greenhouses. Based on experience, the project anticipates using seven (7) gallons of gas every four (4) days (1.75 gallons per day and 0.583 gallons per greenhouse) for three (3) propagation greenhouses. Because Phase I is an outdoor only run, the propagation greenhouses will run up to eight (8) weeks during the early season and no longer. Accordingly, the combined use of the (3) generators for propagation lighting, over eight (8) weeks, will be around 98 gallons of gas. The project plans to keep four (4) five-gallon containers on hand (split between the two (2) generators). The project will refill gas cans once a week or more as needed during the anticipated weekly supply run. The eight (8) weeks of propagation lighting will result in a total of **1,911 pounds of carbon dioxide** released into the atmosphere.

During Phase II, the project will have two 'runs' in the propagation greenhouses to provide for the second light deprivation cycle for three (3) of the six (6) new acres. By Phase II, if the project has not built all four (4) new propagation greenhouses, the remaining propagation greenhouses will be constructed and put into use. The project proponent will continue to use only one (1) Honda EUR7000iS to run all four (4) new propagation greenhouses and one (1) Honda EU3000iS. Running all propagation generators for a maximum of 16 weeks, Phase II will contribute a total of **3,822 pounds of carbon dioxide** released into the atmosphere.

During Phase III, the project intends to have the alternative energy system in place and active for all project components. If the system cannot support propagation during Phase III, the maximum total CO_2 released during Phase III propagation will equal that of Phase II, **3,822 pounds of carbon dioxide** released into the atmosphere.

Propagation generator use (490 gallons of gas) for Phases I-III is expected to contribute approximately 9,555 pounds or 4.33 metric tons (MT) of Carbon Dioxide. Phase IV (ongoing) will not use generators.

Phase I: Propagation Greenhouses- 8 Weeks						
98 Gal of gasoline	x 19.5 pounds CO ₂ / Gallon of gasoline	= 1,911 lbs. CO ₂ (0.87 MT)				
Phase II: Propagation Greenhouses- 16 Weeks						
196 Gal of gasoline	x 19.5 pounds CO ₂ / Gallon of gasoline	= 3,822 lbs. CO ₂ (1.73 MT)				
Phase III: Propagation	Phase III: Propagation Greenhouses- 16 Weeks					
196 Gal of gasoline	x 19.5 pounds CO2 / Gal of gasoline	= 3,822 lbs. CO ₂ (1.73 MT)				
Total Propaga	tion Gasoline = 490 gal	lons and 4.33 MT CO ₂				

Table 22. Generator CO₂ Contribution – Propagation

Drying

In October of Phase I, when harvest and drying of cannabis begins (all crops are outdoor in Phase I: new one to two (1-2) acres, and existing 16,800 sq. ft.), the project proposes to use one to two (1-2) Honda 7000iS generators to run the indoor circulation fans and dehumidifiers in the drying rooms of the Multi-Use Building. The cannabis will be harvested and dried in batches with the generators used as needed to maintain appropriate climate control. If the weather is hot and dry, the project proponents expect that the energy use will be minimal or not required; if the weather is cloudy and rainy, the fans and dehumidifiers may be needed 24 hours a day. Based on their experience, the project proponents estimate that it will take approximately one (1) week to dry one (1) acre of harvested product. Therefore, the maximum estimated drying time for the potential Phase I planting of two (2) new outdoor acres plus existing full sun garden will be 2.5 weeks. If the Phase I acreage is planted as light deprivation harvest occurs mid-summer at which point the heat and humidity typically mean that no additional fans or dehumidifiers are generally required.

According to the generator specification provided by Honda (Appendix G), five (5) gallons of gas results in 6.5 hours of runtime, or 0.769 gallons/hr. So, 24 hours of runtime would be 18.462 gallons of gas. If one (1) generator runs (to power dehumidifiers and fans during cloudy weather) 24 hours a day for 2.5 weeks, the project will burn approximately 323 gallons of fuel. The use of one (1) Honda 7000IS to power the dehumidifiers and fans for 2.5 weeks will result in 6,300 pounds of carbon dioxide released into the atmosphere. The use of two (2) Honda 7000IS generators to power the dehumidifiers and fans for 2.5 weeks will result in 646 gallons of fuel burned and **12,600 pounds of carbon dioxide** released into the atmosphere.

Phase II will mean that up to six new acres of cannabis will be planted along with the existing garden, which will mean approximately 6.5 weeks of drying. Three (3) acres will be light deprivation, which means two drying cycles; however, the drying cycle of the first light deprivation harvest occurs midsummer at which point the heat and humidity typically mean that no additional fans or dehumidifiers are generally required. For Phase II, if two generators are run 24 hrs./day for 6.5 weeks with at a rate of 18.462 gallons per 24 hours, the drying stage will result in approximately **1,680 gallons of gasoline** burned and **32,761 pounds of carbon dioxide** released into the atmosphere. During this time of increased fuel use, the project will increase fuel runs to every day and use eight (8) 5 gallon containers (approx. 40gal/day).

Phase I: Drying – 2.5 Weel	ks (2 generators)					
646 Gallons of gasoline	x 19.5 pounds CO ₂ / Gallon of gasoline	= 12,600 lbs. CO_2 (5.72 MT)				
Phase II: Drying – 6.5 Wee	Phase II: Drying – 6.5 Weeks (2 generators)					
1,680 Gallons of gasoline	x 19.5 pounds CO ₂ / Gallon of gasoline	= 32,761 lbs. CO ₂ (14.9 MT)				
Phase II: Drying – 6.5 Weeks (2 generators)						

Table 23. Generator CO₂ Contribution - Drying

1,680 Gallons of gasoline	x 19.5 pounds CO ₂ /	= 32,761 lbs. CO ₂ (14.9 MT)
1,000 Guillons of gasonine	Gallon of gasoline	

During Phase III, generators are expected to supplement the alternative energy system as the system will be in a testing/monitoring stage. The exact use of the generators is speculative, but is not expected to significantly exceed that of the combined generator use in Phase II. Therefore, for the purposed of this analysis, the total carbon dioxide that will be released due to generator use during Phase II will be 32,761 lbs., or 14.9 metric tons of CO₂

Phase IV will see the alternative energy system fully installed and tested such that the project will discontinue petroleum fuel based generator use. The project will use a gasifier, a wood burning, carbon neutral generator, to make up seasonal shortfalls in solar electrical production. Because gasifiers burn biomass, effectively re-releasing stored carbon back into the atmosphere in the same way that a decaying tree would, they have been determined to be carbon neutral (EPA Policy Statement, 2018c). Therefore, effectively, the total carbon dioxide that will be released due to generator use during Phase IV is **0 lbs., or 0 metric tons of CO₂**.

Over the life of the project, generator use for drying is anticipated to burn, at a maximum, 4,006 gallons of gasoline and contribute approximately 78,117 pounds or 35.4 metric tons (MT) of Carbon Dioxide.

Combined greenhouse gases resulting from generator use for propagation and drying for Phase I is 6.59 MT of CO₂.

Combined greenhouse gases resulting from generator use for propagation and drying for Phase II and III is 16.63 MT of CO₂.

Discussion of Significance

a) Less than Significant. Humboldt County does not have a threshold for determining the significance of a single project. The General Plan includes a policy, AQ-P11 that describes the county's obligation to review the potential GHG emissions of "new large scale residential, commercial and industrial projects for compliance with state regulations and require feasible mitigation measures to minimize GHG emissions" (General Plan, 2017; Ch.11). The review of discretionary projects for GHG emissions most commonly occurs as a component of the CEQA process.

The CA Office of Planning and Research's (OPR) CEQA and Climate Change Advisory (Discussion Draft, Dec 2018) suggests that quantification of a project's emissions is preferable, even when numeric thresholds have not been established. The quantification allows a clear picture of the sources and amounts of greenhouse gasses.

Accordingly, this project's annual greenhouse gas contribution (using carbon dioxide as the primary indicator) has been quantified (Tables 19-23). The results are summarized in Table 24 below. The combined temporary emissions (two (2) years of development that includes construction, Phase I, and Phase II) are projected to be 133.8 Metric Tons of CO_2 . The average annual for temporary emission for

Phase I and Phase II is approximately **70 Metric Tons** (MT) per year. In Phase III, the project is operating with close to 100% onsite renewable energy and minimized (Transportation Mitigation 1) vehicle contributions. The Phase III long term emissions are anticipated to be **42.9 Metric Tons per year**.

	issions for reject operatio	
		<u>CO₂ emissions</u>
<u>Phase</u>	Source	(Metric Tons)
Construction	Construction Vehicles	28.4
		Construction Total = 28.4
Temporary/Phase I	Propane	7.86
	Operational Vehicles	36
	Generator Use	6.59
		Phase I, $Total = 50.45$
Temporary/Phase II/III	Propane	14.1
	Operational Vehicles	25
	Generator Use	16.63
		Phase II/III, Total = 55.73
Long Term/Phase IV	Propane	14.1 (or less)
	Operational Vehicles	25
	Generator Use	0
		Phase IV, Total = 39.1

Table 24. Projected CO₂ Emissions for Project Operations (All Phases)

Because no specific county thresholds have been established, and while CEQA state guidelines are currently in the discussion and draft stage, the GHG analysis for the ongoing project operations will be set into the context of other local projects and potential thresholds. In the analyses below, additional gases (Methane (CH₄), Nitrous oxide (N₂O), and Fluorinated gases) are not included. Carbon dioxide alone, as the most substantial gas emission, is used to determine proximity to established thresholds from which further investigation could, if necessary, be pursued.

Samoa Peninsula Wastewater Project Draft EIR

By reference, this document incorporates the conclusions made by the Samoa Peninsula Wastewater Project Draft EIR (Jan 2019). The Samoa Peninsula Wastewater Project is used here because, as a Humboldt County project, the Wastewater Project will be reviewed by some of the same agencies (lead and responsible agencies) that will review the cannabis project proposed herein; therefore, the thresholds and analysis applied in the Wastewater Project can be assumed to be applicable to the project proposed in this document. The Samoa Wastewater Project applies, in lieu of established state or local thresholds, the national level thresholds established by the Council on Environmental Quality (CEQ) in the 2010 Draft NEPA Guidance on Consideration of the Effects of Climate Change and Greenhouse Gas Emissions. In this document, the project identifies an annual indicator threshold of 25,000 MT of CO₂ equivalent emissions. Projects producing an amount of greenhouse gas emissions near this threshold would indicate a need for further evaluation and mandatory reporting under the Clean Air Act and possible mitigation.

This project will produce an average annual total of 84.13 MT of CO₂ (temporary -Construction and Phase I-III) and 31.9 MT of CO₂ (long term – Phase IV). Using the 2010 threshold recommended by the

CEQ and used in the Samoa Peninsula Wastewater Project Draft EIR -25,000 MT per year of CO₂, this project would produce a Less Than Significant amount of CO₂.

Bay Area Air Quality Management District (BAAQMD)

The BAAQMD, like many agencies, is currently in the process of updating their CEQA guidelines for GHG compliance. Their available metric for analyzing GHGs comes from their CEQA Guidelines, May 2017.

These guidelines are used in this document because the Bay Area is an area in close physical proximity to Humboldt County that has clear, evidence based thresholds of significance (2017, BAAQMD)). The BAAQMD distinguishes between stationary and non-stationary sources of GHG emissions. Stationary sources have an annual threshold of 10,000MT of CO_2 equivalent emissions. Nonstationary sources have an annual threshold of 1,100MT of CO_2 equivalent emissions. If determined to be under the threshold, a project's operational level GHGs would not be expected to substantially conflict with existing California legislation adopted to reduce statewide GHG emissions. For both stationary and non-stationary projects, the BAAQMD has not created a threshold for determining construction related CO_2 significance.

The project has both stationary source emissions and non-stationary emissions. The stationary source emissions come from multiple fixed propane heaters in the greenhouses and the Multi-Use Building as well as a propane sourced water heater (Table 21). The non-stationary source emissions are the project related transportation components (Table 22). The table below compares the BAAQMD thresholds with the project's estimated annual CO_2 contribution for both stationary and non-stationary from Phase III. Generators are not included in this analysis as it evaluated operational emissions and generators are not a long term component of this project.

Parameter	Emission per Year (MT CO ₂)
Propane	14.1 (total stationary)
BAAQMD District Stationary Threshold Applied	10,000
Significant Impact?	NO
Transportation	25 (total non-stationary)
BAAQMD District non-Stationary Threshold Applied	1,100
Significant Impact?	NO

Table 25. BAAQMD Analysis of Significance: Projected Annual CO₂ Emissions for Phase IV Project Operations

Analyzed as stationary and non-stationary using, in the absence of a Humboldt County threshold, the BAAQMD thresholds (Table 25), the project's annual operational emissions (Phase IV) are determined to be **Less Than Significant**. At no point in the project's operation (from Construction to Phase IV), does the project exceed the thresholds established by the BAAQMD.

b) No Impact. Because the GHG emissions anticipated by the project are less than the amount indicated as the threshold by the 2010 CEQ and the BAAQMD, the project would not be considered to substantially conflict with existing CA legislation adopted to reduce statewide GHG emissions.

Cumulative Impact

The accumulation of greenhouses gases in the atmosphere is a cumulative process and this project would contribute GHGs; however, the impact that this project, as analyzed here, would have on the global scale is a less than significant cumulative impact. In terms of employee travel (the largest contributor of CO_2 emissions to the project) there will be very little change from the current, baseline conditions in the area as this project is not growth inducing (See Population and Housing). Cumulative health impacts would also be less than significant as the project's greenhouse gas emissions are less than significant.

4.9 HAZARDS AND HAZARDOUS MATERIALS

Issues and Supporting Information	Potentially Significant Impact	Less Than Significant with Mitigation Incorporated	Less Than Significant Impact	No Impact
Would the project:				
a) Create a significant hazard to the public or the environment through the routine transport, use, or disposal of hazardous materials?			X	
b) Create a significant hazard to the public or the environment through reasonably foreseeable upset and accident conditions involving the release of hazardous materials into the environment?			X	
c) Emit hazardous emissions or handle hazardous or acutely hazardous materials, substances, or waste within one-quarter mile of an existing or proposed school?				x
d) Be located on a site which is included on a list of hazardous materials sites compiled pursuant to Government Code Section 65962.5 and, as a result, would it create a significant hazard to the public or the environment?				X
e) For a project located within an airport land use plan or, where such a plan has not been adopted, within two miles of a public airport or public use airport, would the project result in a safety hazard or excessive noise for people residing or working in the project area?				X
f) Impair implementation of or physically interfere with an adopted emergency response plan or emergency evacuation plan?				X
g) Expose people or structures, either directly or indirectly, to a significant risk of loss, injury or death involving wildland fires?			X	

Regulatory Setting

State

California Health and Safety Code § 25505

The State of California requires an owner or operator of a facility to complete and submit a Hazardous Materials Business Plan (HMBP) if the facility handles a hazardous material or mixture containing a hazardous material that has a quantity at any one time during the reporting year equal to or greater than: 55 gallons (liquids), 500 pounds (solids), 200 cubic feet for a compressed gas

CDFA CalCannabis Cultivation and Licensing Regulations, Cal. Code Regs. tit.3, § 8000 et seq.

• § 8102(q); § 8106(a)(3); § 8304(f); § 8307.

Regional

Certified Unified Program Agency (CUPA)

CUPAs coordinate permits, inspections and enforcement of State Environmental Health programs (Hazardous Materials disclosure, planning and storage, spill prevention, waste treatment) at the local level. Humboldt County CUPA determines, pursuant to state and federal provisions, if a material or mixture of materials is subject to the HMBP and the provisions of the CA Health and Safety Code § 25505

Humboldt County Cannabis Ordinance, no. 2559 (1.0)

55.4.11 Performance Standards for all CMMLUO Cultivation and Processing Operations

j) Refrain from the improper storage or use of any fuels, fertilizer, pesticide, fungicide, rodenticide, or herbicide. Hazardous materials and wastes from agricultural businesses are regulated by the Humboldt County Environmental Health Division, that administers the Hazardous Materials program as one of the Certified Unified Program Agencies (CUPA). This includes the application, inspection, enforcement, and reporting under the program requirements and standards set by the California Environmental Protection Agency (CalEPA). Any uses of pesticide products shall comply with state pesticide laws and regulations enforced by the County Agricultural Commissioner's Office and the California Department of Pesticide Regulation.

Existing Conditions

The project area is in a rural mountainous area characterized by open meadows and mixed evergreens and oak woodlands. Historically, the project parcel and neighboring parcels have been used for cattle grazing and timber production. Today, the project parcel and surrounding parcels are utilized for cattle grazing, timber production and cannabis cultivation. The area has residences that are generally located along the area's primary travel route, Alderpoint Road. The nearest neighbor to the project area is on Alderpoint road, approximately 1.5 miles (3.2 miles by road) southwest of the project area. Sparsely populated, the nearest school, Casterlin School, is located south of Blocksburg; this K-8 school serves approximately 39 students.

Analysis of Potential Impacts

The project will use various natural fertilizers to be determined by soil testing. The project plans to use powdered sulfur to control pests and fungus. The project will not use rodenticides. The project proponents use physical barriers, rodent-proof fencing and gates, around all garden areas to limit rodent access to plants. Because the project plans to test and immediately amend soils, as described by the testing company, significant quantities of fertilizers will not be stored on site. Pesticide product (over 500lbs) may require documentation and registration with the county (CUPA) and the state (CERS). Regardless of quantity, all fertilizers and pesticides will be stored in secondary containment (non-corrosive plastic totes in the Multi-Use Building).

Gasoline will be stored in secondary containment (non-corrosive plastic totes) in generator sheds. The amount of propane fuel on site will be between 350 and 500 gallons in a large tank serving the Multi-Use

Building and six (6) 25-gallon canisters that will serve as heating fuel for the propagation greenhouses. Propane is not regulated as a hazardous material (CUPA or APSA).

The major additions that the proposed project will bring to the location are six (6) acres of irrigated crops, four (4) flame resistant propagation greenhouses, one (1) all steel building (Multi-Use Building), a steel rainwater catchment tank, and an alternative energy system. All structures and energy systems will be built to meet the California building code. The electrical wiring will be done to code and performed by a licensed electrician.

During Phase I-III, the project will use generators to supply propagation greenhouses with power for fans and supplemental lighting. The generators will be located in generator sheds in open grassy areas and will not be left unattended. Fuel for generators at peak use (drying), will require approximately 40 gallons per day for over six (6) weeks. Fuel cannisters (eight (8), five (5) gallon plastic gas containers will be refilled daily during this time by employees that are commuting to work. They will be moved off and onsite in spill containment (plastic totes).

The project's primary access road, the un-named private road, has sufficient turn outs (Road Evaluation, Appendix F) for emergency vehicle access. The signage off of Alderpoint Road and the un-named private road will clearly identify the address of the facility. All equipment shall be kept in a 'fire-safe' condition.

Discussion of Significance a) Less Than Significant.

Use: The project will periodically store, and apply granular and/or liquid fertilizers; some of which will have safety data sheets (SDS). The project will use powdered sulfur and predatory insects as treatments for pests and fungus.

The application of the powdered sulfur will comply with all OSHA mandates for safety as described in the product's safety data sheet. The powdered sulfur is applied with a fogger by hand; the distributor of the sulfur wears a respirator, gloves, goggles and protective clothing. The sulfur will be stored in the Multi-Use Building in sealed plastic totes. One to two (1-2) 40-pound bags are kept on hand.

The project will supply all safety data sheets provided by product manufacturers to the designated CUPA agent at Humboldt County for evaluation. If the product is determined to be a hazardous material in the amount on hand, the project will be enrolled in the California Environmental Reporting System (CERS), and create a Hazardous Materials Business Plan (HMBP). If a HMBP is required, the project will comply with the Plan and agree to periodic inspections.

Additional produce review is built into the CalCannabis cultivation and licensing process. Every license application requires applicants to disclose active ingredients of all pesticides that will be used.

Transport: The propane tank connected to the Multi-Use Building will be refilled by a permitted, professional (Sequoia Gas or equivalent). The project will pick up nutrients and pesticides and self-deliver. The products are transported in sealed bags/drums from the distributer. Gas fuel transport will be in spill containment. No more than 40-gallons will be on hand at any time.

Disposal: The project will rinse and recycle all fertilizer drums if used. Plastic bags will be disposed of in the trash containment area and taken with the recycling to the transfer station (Recology) in Fortuna. The petroleum products (gasoline and propane canisters), will also be filled by the cultivator or an employee during once weekly supply runs. The gas cans are five (5) gallons each; two (2) will be filled per supply run at a gas station. The gasoline is needed to supply the generators (one (1) Honda 3000 and one (1) Honda 7000) that will be used to run the propagation greenhouse lighting and fans during the spring in Phase I. The propane canisters that are used to heat propagation greenhouses are 25 gallons; one (1) or two (2) will be filled per supply run during the spring when the propagation greenhouses will be in use. These cannisters will be filled at a gas station/ propane provider in Fortuna or Eureka.

Through compliance with federal, state, and local agency regulations, the project will create a less than significant hazard to the public or the environment through the routine transport, use, or disposal of hazardous materials

b) Less Than Significant. Through compliance with federal, state and local agency regulations, the project will not create a significant hazard to the public or the environment through reasonably foreseeable upset and accident conditions involving the release of hazardous materials into the environment. As discussed above, the potentially hazardous materials, nutrients, and pesticides onsite will be evaluated by the local CUPA and managed according to state and federal law. The nutrients and pesticide/fungicide will be stored in secondary containment in the Multi-Use Building; this building has a concrete slab foundation. Secondary containment will consist of hard plastic (non-corrosive) totes with labels to be stored in a designated storage area. These products will be removed from storage when needed and replaced in totes in the Multi-Use Building immediately after use. The gasoline will be contained in totes. The generators will be located on impermeable surfaces with spill basins. Accidental release of hazardous materials is insignificant given that appropriate secondary containment is planned.

c) No Impact. The project will not emit hazardous emissions or handle hazardous or acutely hazardous materials, substances, or waste within one-quarter mile of an existing or proposed school. The project will not emit hazardous emissions or handle acutely hazardous materials, substances or waste as defined in Section 355.61 of Title 40 of the Code of Federal Regulations. The nearest school is Casterlin School at 24790 Alderpoint Road, Blocksburg, CA. This K-8 school is located approximately 5.4 miles south of the most southern project component (existing 16,800 sq. ft. garden).

d) No Impact. The project is not located on a site which is included on any list of hazardous materials sites compiled pursuant to Government Code Section 65962.5. The project site is not on any list of which constitute the Cortese List (CALEPA). A search of the EnviroStor database (a searchable database from the CA Department of Toxic Substances Control; envirostor.dtsc.ca.gov/public/) shows the nearest hazardous materials records to be two (2) oil/diesel contamination points located near Blocksburg and approximately 3.5 miles from the project location. See Appendix M for EnviroStor results and related records.

e) No Impact. The project is not within two (2) miles of any airport or designated military training route. The nearest airport is the Dinsmore Airport, located over 10 miles to the north of the project area. Excessive noise from air traffic will have no impact on project employees working in the project area.

f) No Impact. Humboldt County has a county wide Emergency Operations Plan (2015) as well as a Humboldt County Community Wildfire Protection Plan (CCWPP) (2019) and a "mini CCWPP" specifically for the Eel Planning Unit. For all emergencies, these plans encourage people working and living in the area to sign up for the county's mass notification system, Humboldt Alerts. It also encourages people to have a plan and evacuate early. For residents and employees in the project area, Alderpoint Road is the only likely evacuation route in case of an emergency. The project facilities are located directly south of Alderpoint Road. During construction, and throughout project operations, Alderpoint Road will remain an open and unimpeded route for daily traffic and in case of emergency evacuations. The project will not impair implementation of or physically interfere with an adopted emergency response plan or emergency evacuation plan.

g) Less than Significant Impact. The project will not expose people or structures, either directly or indirectly, to a significant risk of loss, injury or death involving wildland fires. As discussed in the Wildfire Section (4.19), the area is in, according to the Humboldt County Web GIS, a designated a High Fire Hazard Severity Area. This designation is a result of computer modeling that considers a variety of fire hazard elements including fuel, topography, weather, crown fire potential, ember production and movement, and likelihood. The model uses a 200 acre unit for analysis and is therefore not scaled to the project level (CalFire, 2007a). At the project level, fire hazard exposure and associate risk is minimal. The project areas (existing and proposed) do not include key risk factors: fuel loads are low because the project area is within an open meadow environment; slopes are low and therefore less of a risk as fires travels faster up steep slopes; crown potential is limited to the outside of the project footprint because the project footprint, ember production and movement caries the most risk when it is associate with their intrusion into building cracks and this project will not have any residential buildings; the likelihood of a fire in the specific project area is informed by the factors previously discussed in addition to existing fire history. The fire history of the project site (discussed in Wildfire Section (4.19)) shows previous burns in the surrounding tree line to the north of the project and on the timbered slopes to the east, but not in the open meadow area in which the project will be located. Considering the specific project level location parameters, the risk to commuting construction workers and employees will not constitute a significant risk of loss, injury or death involving wildland fires.

Indirect exposure includes the use of heavy machinery during construction, the project's use of generators and the addition of an onsite alternative electrical system. Construction will begin in early spring of 2020 as allowed by the permitting process. The construction equipment will first be used to gravel all primary access routes and designated parking areas. This will limit production of fugitive dust and establish a firesafe driving surface for the duration of the construction and project traffic activities. All construction equipment will be inspected before use so that it is in a fire safe condition. The California Wildfire Coordinating Group, which includes CalFire and the USDA Forest Service, cites the following as important spark prevention points: do not allow dragging (towing chains are common drag points), maintain vehicle breaks, check tire pressure and avoid parking on vegetation (2019). Observing standard firesafe recommendations, adding gravel as the first component of construction, and beginning heavy equipment use in spring when vegetation is not dry are components of the construction plan that limit the indirect exposure of people or structures to significant risk of loss, injury or death involving wildland fires

of make the risk of wildfire and for a limited amount of time (spring 2020); generators are new models that will be located in open grassy areas inside of generator sheds with fuel stored away from the generators. Generators will not be left unattended (i.e.: they will not be left on when project employees are not on site). All electrical will be professionally installed. See Wildfire Section (4.19) for more details.

Cumulative Impact

The project, as proposed, will not significantly contribute potential hazards in the form of stored hazardous materials or hazard risks to the environment impacted directly and indirectly by the proposed project. The current practices in the vicinity around the project site include ranching, agriculture, and cannabis cultivation. The cumulative transport and storage of hazardous materials for this site and others will increase the overall amount of these products in the area. This project will observe the rules and regulations surrounding these materials that are designed to minimize and mitigate the risk to an acceptable and Less Than Significant level. Assuming that the other cannabis operators and ranching operations also observe the rules and regulations for the storage, use and transport of hazardous materials, the risk of a spill or associated increase in fire hazard is not cumulatively significant.

4.10 HYDROLOGY AND WATER QUALITY

Issues and Supporting Information	Potentially Significant Impact	Less Than Significant with Mitigation Incorporated	Less Than Significant Impact	No Impact
Would the project:				
a) Violate any water quality standards or waste discharge requirements or otherwise substantially degrade surface or ground water quality?			X	
b) Substantially decrease groundwater supplies or interfere substantially with groundwater recharge such that the project may impede sustainable groundwater management of the basin?				x
c) Substantially alter the existing drainage pattern of the site or area, including through the alteration of the course of a stream or river or through the addition of impervious surfaces, in a manner which would:			X	
(i) result in substantial erosion or siltation onsite or offsite?			X	
(ii) substantially increase the rate or amount of surface runoff in a manner which would result in flooding on- or offsite			X	
(iii) create or contribute runoff water which would exceed the capacity of existing or planned stormwater drainage systems or provide substantial additional sources of polluted runoff; or			х	
(iv) impede or redirect flood flows?				X
d) In flood hazard, tsunami, or seiche zones, risk release of pollutants due to project inundation?				x
e) Conflict with or obstruct implementation of a water quality control plan or sustainable groundwater management plan?			Х	

Regulatory Setting

Federal

National Flood Insurance Act of 1968

The Federal Emergency Management Agency (FEMA) produces Flood Insurance Rates maps that delineate flood zones. These maps guide local agencies in management decisions.

Clean Water Act (CWA) of 1972

Initial Study, Blocksburg Family Farms, LLC. Humboldt County APN: 217-471-001 PLN-12265-CUP Gives authority to the CA State Water Resources Control Board (SWRCB) (and its regional control boards) to identify beneficial uses and adopt applicable water quality objectives.

Army Corps of Engineers

CWA, Section 404: regulates discharge into connected waters of the U.S. Includes tributaries and adjacent/connected wetlands.

State

Sustainable Groundwater Management Act of 2014

Calculates the 'at-risk' level of each identified groundwater basin in CA and ranks each as high-mediumlow or very low priority basins based on a variety of factors. Provided local agencies the opportunity to establish a local control and submit a groundwater sustainability plan (GSP) for basins within local jurisdiction that were ranked medium or high priority. In lieu of a GSP, basin jurisdictions could submit an alternative to the GSP in the form of an existing plan, a plan pursuant to an adjudication, or an analysis of basin conditions that demonstrate a sustainable yield over the last 10 years.

State Water Resources and Control Board (SWRCB)

• Water Rights Division

The water board, in consultation with CDFW, evaluate the cumulative impacts of surface water diversion on the instream flows of impacted water courses. Cannabis cultivators must disclose all water sources (including wells and ponds) used for cultivation. Cultivators must have a valid water right to divert surface water for irrigation and are subject to limits and seasonal forbearance.

• Section 401 & 402 CWA

Implemented by State and Regional Water Boards (nonpoint source pollution).

• Order no. WQ 2019-0001-DWQ

General Waste Discharge Requirements and Waiver Of Waste Discharge Requirements For Discharges Of Waste Associated With Cannabis Cultivation Activities

The Cannabis Cultivation Policy defines water quality control criterium for cannabis cultivators including diversion forbearance periods, riparian buffers and erosion control best management practices.

CDFA CalCannabis Cultivation and Licensing Regulations, Cal. Code Regs. tit.3, § 8000 et seq.

• § 8102(p); § 8102(v); § 8102(w); § 8102(dd); § 8107(b); § 8216; § 8304(a and b); § 8307.)

Table 26. Riparian Buffers from Attachment A, SWRCB WQ2019-0001-DWQ Minimum Riparian Setbacks^{1,2}

Common Name	Watercourse Class ³	Distance
Perennial watercourses, waterbodies (e.g. lakes, ponds), or springs ⁴	I	150 ft.
Intermittent watercourses or wetlands	Ш	100 ft.
Ephemeral watercourses		50 ft.
Man-made irrigation canals, water supply reservoirs, or hydroelectric canals that support native aquatic species	IV	Established Riparian Vegetation Zone
All other man-made irrigation canals, water supply reservoirs, or hydroelectric canals	IV	N/A

¹ A Regional Water Board may adopt site-specific WDRs or an enforcement order for a cannabis cultivator with requirements that are inconsistent with the setbacks in this table if the Executive Office determines that the site-specific WDRs or enforcement order contains sufficient requirements to be protective of water quality.

² Cannabis cultivators enrolled in a Regional Water Board order adopting WDRs or a waiver of WDRs for cannabis cultivation activities prior to October 17, 2017, may retain reduced setbacks applicable under that Regional Water Board order unless the Regional Water Board's Executive Officer determines that the reduced setbacks applicable under that order are not protective of water quality.

Regional

North Coast Regional Water Quality and Control Board (NCRWQCB)

• Order No. 2015-0023

Waiver of Waste Discharge Requirements and General Water Quality Certification for Discharges of Waste Resulting from Cannabis Cultivation and Associated Activities or Operations with Similar Environmental Effects in the North Coast Region

Humboldt County General Plan (2017)

Chapter 10. Conservation and Open Space Streamside Management Area (SMA) Ordinance: 10.3.4

BR-S5

- 1. 100 feet, measured as the horizontal distance from the top of bank or edge of riparian drip-line whichever is greater on either side of perennial streams.
- 2. 50 feet, measured as the horizontal distance from the top of bank or edge of riparian drip-line whichever is greater on either side of intermittent streams.
- 3. The width of Streamside Management Areas shall not exceed 200 feet measured as a horizontal distance from the top of bank

BR-S10.

Development standards for wetlands shall be consistent with the standards for Streamside Management Areas, as applicable except that the widths of the SMA for wetlands are as follows:

seasonal wetlands = 50 ft., perennial wetlands = 150 ft. and the setback begins at the edge of the delineated wetland.

Humboldt County General Plan (2017) Chapter 11. Water Resources Element

- Watershed Planning
- Storm Water Management and Drainage

Humboldt County Code

Grading Ordinance

Title III, Land Use and Development Division 3, Building Regulations Section 331-14 Grading, Excavation, Erosion, and Sedimentation Control

The County establishes requirements for a grading permit for any activity disturbing greater than 50 cubic yards of material. Larger projects involving the grading of more than 5,000 cubic yards of material must be conducted in accordance with an approved grading plan prepared by a civil engineer.

Wells

Title VI, Water and Sewage- Division 3, Wells

Existing Conditions

The proposed development area is situated on a wide, low gradient topographic bench known as Sherman Flat; it is at an approximate elevation of 2,440 feet on the western slope of Charles Mountain, north of the Blocksburg. The proposed cultivation area drains both to the southwest towards McMahon Creek and to the northeast towards a seasonal depressional wetland. The seasonal wetland maintains standing water through May or June. Adjacent to this seasonal wetland is a historic pond (perennial wetland) that can retain water year-round on normal to heavy rainfall years. Both the seasonal wetland and the perennial wetland appear to primarily receive rainwater runoff, although a spring may exist within the perennial wetland. According to the biological report, there are multiple channelized inflows and outflows associate with both the seasonal wetlands and perennial wetland as well as (Appendix B).

The existing development is located on a smaller low slope bench approximately one half mile (0.5) to the south of the proposed development on Sherman Flat. In 2019, the existing 16,800 sq. ft. garden area was surveyed by a botanist. A seasonal wetland was located just outside (north) of the existing cultivation (See Relocation Report, Appendix B; Figure 13); the wetland is drained by a Class III stream on the north side of the wetland. A wetland delineation revealed that a portion of the garden site was within the mandated riparian setback. To comply with Humboldt County Streamside Management Area ordinance and the North Coast Regional Water Resources Control Board riparian setback requirements (site was originally enrolled under R1-2015-0023 and therefore a 50-foot setback from the edge of the delineated wetland is required in lieu of the SWRCB's current order that requires a distance of 100-feet), the cultivation area was shifted slightly southwest and out of the wetland setback of 50-feet. This shift out of the wetland setback occurred in early 2019, prior to planting. All pots, soil, and infrastructure has been removed from within the setback and the garden has been reestablished with plants in beds, watered with drip irrigation, and surrounded by a perimeter of rodent-proof fencing.

Bordered on the north by McMahon Creek and to the south by Cooper Creek, the project parcel is part of the Upper Larabee Creek hydrologic unit (HUC12 180101050601), and constitutes an important component of the Lower Eel River Watershed. The Lower Eel River Watershed is an impacted watershed for temperature and sediment, with total Maximum Daily Load values established by the EPA (2007).

During site visits in 2019, the biologists from NRM identified, between the existing cultivation area and the south end of the northernmost wetland on Sherman Flat, at least five (5) Class III streams and two (2) Class II streams seasonal wetland and a pond.

Analysis of Potential Impacts

All planned development will meet or exceed SWRCB and SMA development setback requirements -SWRCB order (WQ-2019-001-DWQ) and the Humboldt County Stream Streamside Management Area (SMA) Ordinance (Humboldt County General Plan, 2017; Ch.10.3.4, BR-S5). Figures 14a-c and Figure 18. The SMA and the SWRCB both mandate a 50-foot development setback for Class III streams. The SWRCB requires that Class II streams are provided a 100-foot development setback versus the 50-foot required by the SMA. The SWRCB mandate is more conservative and therefore, the intermittent Class II streams are given the 100-foot setback. Class I streams are given a 150-foot setback.

The perennial and seasonal wetlands were delineated by an NRM biologist in 2019 and 2021 (Wetland Delineation and Supplemental Delineation Reports, Appendix B); the map below shows that there are both seasonal and perennial wetlands where proposed development will be located. The seasonal wetlands, under the SWRCB general order (WQ-2019-001-DWQ) receive a 100-foot setback to development. The perennial wetland (pond) receives a 150-foot setback.

The existing cultivation area meets the 50-foot setback from the seasonal wetland per the NCRWQCB R1-2015-0023 order; the NCRWQCB setbacks were transferred, 'grandfathered,' in to SWRCB order as the proponents have maintained continuous enrollment). The 50-feet meets the 50-foot seasonal waterbody setback requirements described by Humboldt county's SMA guidelines.

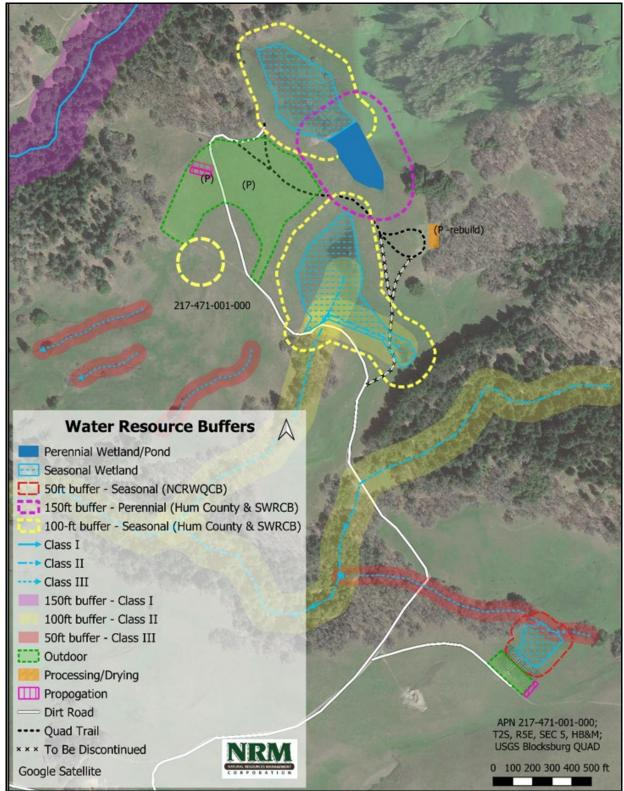


Figure 18. All water resources and setbacks (buffers) on project parcel (APN 217-471-001)

LSAA 1600 Agreement Status and Projects

The project proponents visited the proposed project location in May 2019, with Natural Resources Management (NRM) staff, North Coast Regional Water Quality and Control Board (NCRWQCB) representatives Adona White, Connor Macintee and with Greg O'Connell, a representative from the regional California Department of Fish and Wildlife (CDFW). During the visit, the agencies, listed above, recommended the following components as steps toward project approval:

- 1. LSAA will be prepared for this property, multiple culverts and bridge on main access road need to be brought up to meet standards.
- 2. Proponents will eliminate driving through the wetland in Sherman flat and will restore to original condition, the track through the wetland (refers to the track through the southern end of the southern wetland on Sherman flat; this track is noted on Figures 18 as 'to be decommissioned').
- 3. Delineate wetlands around the proposed cultivation area to ensure future cultivation is outside of wetlands and buffers.
- 4. Sherman pond: engineer to repair outlet and assess berm. NRM will delineate current wetlands and map areas of fill with in the pond complex. NRM and engineer will assess possibility of removing some fill and the possibility of reconnecting the swale on the east side of the pond that was interrupted by the berm.

A July 31, 2020, follow up site visit by NRM and CDFW staff, David Manthorne and Jonathan Hollis, reviewed the progress and recommendations presented by NRM as discussed in the May 2019 visit (wetland determinations and pond stability assessment and recommendations; CDFW staff gave direction to NRM for completion and approval of the proposed LSAA permit application. This direction included recommendations for culvert replacement and confirmed that the berm by the perennial wetland/pond would be stabilized and remain in place (LSA application available in Appendix K)

The Draft LSAA, notification no. 1600-2020-0271-R1, was issued on September 11, 2020. The draft was signed and submitted to CDFW on September 14, 2020. The LSAA includes seven (7) projects (Figure 19): a bridge replacement (Crossing-2), five (5) culvert replacements (Crossing-1, Crossing-3, Crossing-5/6/7), and action to stabilize the pond (perennial wetland) berm (Crossing-4). There will be approximately 50 cubic yards of cut/fill needed to accomplish all seven (7) LSAA projects. When the final LSAA is awarded and the project also has the required permits from the SWRCB (401 and 404), the project will pursue grading permits from the county if necessary. The project sto accomplish the projects in the next few years, but timing will depend on permitting from CDFW and the SWRCB.

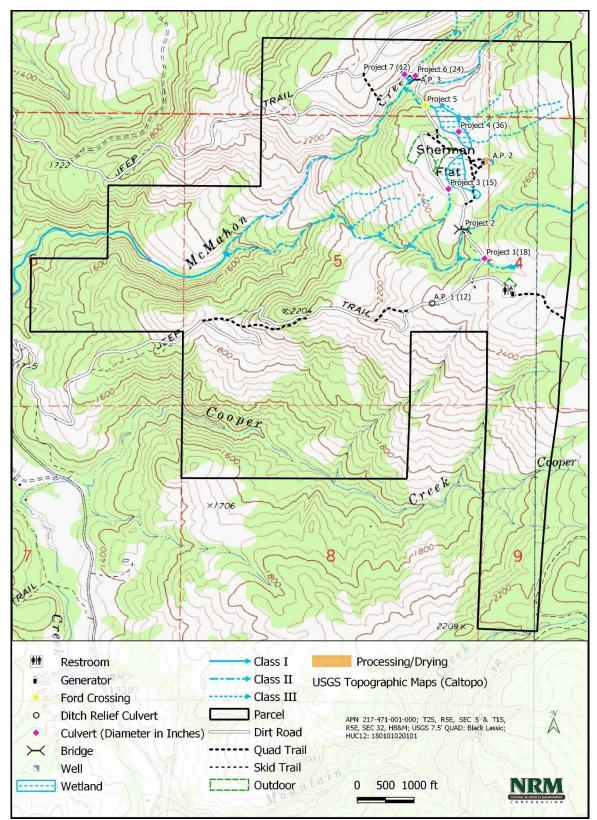


Figure 19. Projects described in Draft LSAA no. 1600-2020-0271-R1

Irrigation Water Source

In rural Humboldt County, wells are a traditional source for irrigation water. All water for irrigation for the existing garden and the proposed cultivation, and domestic use will be supplied from the ground water well, the rainwater catchment tank and rainwater catchment pond. There is one (1) well from which the project will draw irrigation and domestic water. This well is located approximately 100-feet to the E of the proposed location of the Multi-Use Building (40.3280, -123.6247). The elevation of the well is approximately 2,760 feet and the depth of the well is 200 feet. The static water level was recorded as 108 feet. The nearest waters are the wetlands located between 440 and 500-feet to the North (McMahan creek. The well was evaluated immediately after it was drilled (June 23, 2017); the well was evaluated with an air-lift test that showed a yield of 10 gallons per minute. Suspecting a higher yield, the project proponents commissioned a supplemental test for yield. This test, conducted on May 13, 2020, by Jacob Bushnell of Bushnell Enterprises Water Well Drilling, resulting in a yield of 28 gallons per minute. See Appendix I for Well Report and drawdown test details.

The potential for hydrologic disruption due to groundwater withdrawal is discussed in Section 4.4.4 and 4.7 and in a hydrologic study by an engineering geologist (Appendix E); the study concludes that the project well is not hydrologically connected to surface waters.

Storm Water Drainage and Erosion Control

Construction

All areas that will be graded or disturbed will follow standard construction stormwater management protocols and observe site specific erosion control and sediment capture measures as mandated by the State Water Resource and Control Board Order WQ 2019-0001 DWQ (Section 2, Attachment A). Specifically, after grading for the 1 million gallon rainwater catchment tank, and before the rainy season, the project will install straw wattling perpendicular to the flow of any potential runoff coming off graded slopes. The natural slope at this location is less than 15% and the graded slope is expected to be at or below this gradient. The project will install a minimum of one (1) wattle; the wattle will be left in place and any accumulated soil will be left in place. The area will not be seeded as this area is a grassland and natural recruitment is expected; however, straw will be applied at a rate of two (2) tons per acre if determined to be necessary based on site conditions (slope, wind exposure, etc.).

The 2.2 million gallon catchment pond will result in a disturbed area of approximately 61,756 sq.ft. The pond has a Grading and Erosion Control Plan from A.M. Baird Engineering and Surveying (Appendix H). The erosion control includes a rocked overflow with velocity dissipator, requirements for temporary silt fencing as well as long term sediment control and bank stabilization in the form of linear wattles, straw mulching and seeding.

Project Operations

The project will replace the burned down barn that was onsite with a new Multi-Use Building that will be built in the footprint of the barn (7,200 sq. ft.). To discourage sheet flow and sediment mobilization from concentrated storm water runoff, the project will direct gutter runoff from the Multi-Use Building directly into french drains/infiltration trenches; additional rainwater catchment will be applied to capture storm water runoff from the Multi-Use Building as project funds allow. With the combination of distance (the

rebuilt Multi-Use Building will be approximately 40-feet in elevation above the wetlands/pond and over 100-feet from the wetland/pond buffers) and the use of infiltration technology to manage stormwater, the sensitive hydrology and associated ecology (see Biological Resources, section 4.4) will be protected. The rainwater catchment tank, also over 100-feet from the wetland/pond buffers, will not have storm water runoff as most water will be captured by the tank; in case of overflow, the tank will have a standard pipe to ground infiltration system.

The propagation and light deprivation greenhouses, both existing and proposed, will not contribute to storm water runoff because they are taken down at the end of every fall and put up every spring; the sheeting (polyethylene sheeting) is removed and put into storage. The stormwater that falls on greenhouses during the growing season will be shed in sheet flow on either side of the greenhouses and fall onto a vegetated area with low slope. The existing propagation greenhouse is surrounded by grass, set in a grassy meadow on a slope of approximately 2%, and outside of all riparian setbacks; the growing season runoff that may occur will not create erosion or contribute significantly to sediment mobilization.

The proposed cultivation area on Sherman Flat will be hand tilled; to manage the soil for moisture retention and against disturbance from winter storms, the project will use mulch around plants on disturbed soil /tilled areas. Due to the very low slope in the area, no additional storm water measures are anticipated. Specific site conditions, evident on project development, may result in additional measures.

Sie winterization steps will be taken in preparation for the wet season (SWRCB WQ 2019-0001 DWQ,). Compliance with SWRCB winterization includes, but is not limited to:

- Implementation of applicable Erosion Control and Soil Control Requirements (including the use of linear sediment controls and seeding and mulching of bare ground)
- Cessation of all heavy equipment use.
- The clearing and maintenance of all ditches and culverts
- The use of a cover crop to stabilize soils during the wet season.

Road surfacing will be improved such that the entire access road from its intersection with Alderpoint Rd. to the Multi-Use Building will be surfaced with gravel. Parking areas will also be surfaced with gravel; gravel surfacing will disperse surface flows and reduce sediment mobilization. Annual monitoring and adherence with the SWRCB order no.WQ 2019-0001 DWQ will ensure that no surface erosion will be allowed to form on project roads.

Septic System

A septic system will be designed for the project to accommodate anticipated peak employee numbers and use (during labor intensive times, planting and final harvest, the project may see up to 25 employees on site). The project has had soil testing for septic siting completed by David Lindberg in 2016 (Appendix E). Out of five (5) test pits, several revealed samples characterized as "Zone 2" soils. Soils in these zones are loam to sandy clay loam, typical of a Prime Ag. designation, and are readily permitted for conventional septic systems (i.e.: tank and leach field). There are several areas in the vicinity of the large Multi-Use Building that are potential locations for a leach field as they are in open grassland and outside of riparian setbacks. The final septic siting and design will be completed during the building permitting

stage and all permitting will meet the standards of Humboldt County Department of Environmental Health.

Discussion of Significance

a) Less than Significant Impact. The project will not violate any water quality standards or waste discharge requirements or otherwise substantially degrade surface or ground water quality. Setbacks required by the County of Humboldt's Streamside Management Areas and the State Water Board have been considered during the planning of this project. See Figure 18 above for stream and wetland buffers. Additional compliance is observed and documented as the project is enrolled with the State Water Resource and Control Board Order WQ 2019-0001 DWQ. Per the requirements of the WQ-20019-0001-DWQ, the project will complete a Nitrogen Management Plan and a Site Management Plan that will detail the source and amount of nitrogen used on site and all additional sources of sediment and pollution that the project might contribute to the surrounding water resources (respectively). The Site Management and Nitrogen Management Plans are under development and will be submitted to the NCRWQCB following project approval.

Adherence to the Porter- Cologne Water Quality Control Act, Water Code section 13000, et seq., and the Federal Clean Water Act 301 et seq. (33 U.S.C. section 1251, 1311, 1344 et seq.) the Regional Water Quality Control Board, the State Water Resources Control Board and requirements of the permitting agencies will ensure that water quality is not degraded.

b) No Impact. The project will not substantially decrease groundwater supplies or interfere substantially with groundwater recharge such that the project may impede sustainable groundwater management of the basin. The nearest identified ground water basin is the Larabee Valley groundwater basin (1-033); this basin is approximately 6.8 miles north of the project parcel boundary in the Butte Creek Hydrologic Unit (HUC 12) and the Lower Eel River Watershed. Due to the distance from this basin, the project water will not have any impact on this groundwater basin.

c): (i) - (ii) Less than Significant Impact. The project will not contribute substantial erosion or siltation on or off-site or increase the rate or amount of surface runoff in a manner which would result in flooding on or offsite.

The project reduces the risk of sediment and pollutant delivery to waters of the state by observing the stream and wetland setbacks (Figure 18 above) established by Humboldt County and those established by the State Water Resources and Control Board. The project reduces the risk of sediment and pollutant delivery to waters of the state by managing storm water runoff from the roof of the Multi-Use Building in french drains/infiltration trenches. Adherence to the Porter-Cologne Water Quality Control Act, Water Code section 13000, et seq., and the Federal Clean Water Act 301 et seq. (33 U.S.C. section 1251, 1311, 1344 et seq.) the Regional Water Quality Control Board or the State Water Resources Control Board and requirements of the permitting agencies will ensure that water quality is not degraded.

c: (iii) Less than Significant Impact. The project will not create or contribute runoff water which would exceed the capacity of existing or planned stormwater drainage systems or provide substantial additional

sources of polluted runoff. There are no existing stormwater drainage systems on or near the project site. The project will not add new (above baseline) impervious surfaces to the area. The roofing of the Multi-Use Building will, like the barn that it is replacing, be impervious and cause runoff. However, unlike the barn that was there before, the new building will manage runoff from the rooftop. The Multi-Use Building will connect downspouts to infiltration tranches/french drains as determined by the contractor, to avoid point source erosion around the perimeter of the building and eliminate potential polluted runoff (sediment). The infiltration trenches/french drains will allow infiltration of storm water. The natural hydrology of the site will not be impacted by the storm water runoff.

Potential polluted runoff from the agricultural activities is negligible in that the project will use drip irrigation for all outdoor cannabis cultivation (six (6) acres proposed and existing 16,800 sq. ft) and water at agronomic rates. The propagation greenhouses will hand water plants to provide exact and plant specific watering amounts in order to maximize clone survival.

c: (iv) & d) No Impact. The project will not substantially alter the existing drainage pattern of the site or area, including through the alteration of the course of a stream or river or through the addition of impervious surfaces, in a manner which would impede or redirect flood flows. The project will not alter or impact in any way, a stream course or river. All state (SWRCB) and local (Humboldt County SMA) setbacks are observed (Figure 18). The site will not add a significant area of impervious surfaces to otherwise undeveloped agricultural land. As discussed above, c(iii), the Multi-Use Building will replace the barn that burned down in 2019; the 7,200sq. ft. of impermeable surface will be the same amount that was previously existing. The Multi-Use Building will connect downspouts to infiltration trenches/french drains as determined by the contractor, to avoid point source erosion around the perimeter of the building. The infiltration trenches/french drains will allow infiltration of storm water. The project parcels are not within a 100-year flood zone. The project will not, in flood hazard, tsunami, or seiche zones, risk release of pollutants due to project inundation. The project is not in a tsunami or seiche zone.

e) Less Than Significant Impact. The project will not conflict with or obstruct implementation of a water quality control plan or sustainable groundwater management plan. The Environmental Protection Agency's 2007 Lower Eel River TMDL for temperature and sediment (total Maximum Daily Load) document applies to Larabee Creek and its tributaries. McMahon Creek and Cooper creek to the north and south, respectively, of the project areas (existing and planned) are tributaries to Larabee Creek and therefore the Lower Eel River TMDL apply to this project. The EPA analysis of the Lower Eel River describes the human causes of increase stream temperatures "the result of many physical factors, such as air temperature, solar radiation, shade (i.e., riparian vegetation and topography), channel geometry (i.e., width to depth ratio), and surface water and groundwater flow." Because the project will observe all setback to water resources and will not remove any trees (among other factors), the project will not negatively impact water temperature. The TMDL document describes human contributions to sediment loads in tributaries as primarily due to timber harvesting and road maintenance. In order to achieve the daily load limits for sediment from human contributions, "the greatest reductions are required from roadrelated sources (including skid trails), and from chronic sources in particular (e.g., erosion from runoff on inappropriate road surfaces)." Because the project proponents plan to rock all access roads and because the CDFW LSA include evaluation and recommendations of stream crossings on the parcel (Appendix

K), the project is working toward reducing the area's active and potential sediment inputs and helping meet the TMDL for the Lower Eel River.

The nearest groundwater basin (6.8 miles from the project area) is the Larabee Valley Groundwater Basin; this basin does not have a groundwater management plan. See above (b) for more details on the Larabee Valley Groundwater Basin. Adherence to the Porter-Cologne Water Quality Control Act, Water Code section 13000, et seq., and the Federal Clean Water Act 301 et seq. (33 U.S.C. section 1251, 1311, 1344 et seq.) the Regional Water Quality Control Board or the State Water Resources Control Board and requirements of the permitting agencies will ensure that water quality is not degraded.

Cumulative Impacts

The project is new construction and therefore, built to the most current and most environmentally protective code. The building design, the bridge and all stream crossings, and the septic will be designed and reviewed by professionals to eliminate erosion and runoff. The water for irrigation will come from a well that draws from a hydrologically isolated aquifer and from over 3 million gallons of rainwater catchment storage. As the parcel is over 1,000 acres in size with the nearest neighboring development consisting of another cannabis cultivation operation run by the project proponents, there is little risk any drawdown from the project well will result in a cumulative negative impact on neighbors. This project will have a less than significant cumulative effect on hydrology and water quality.

4.11 LAND USE AND PLANNING

Issues and Supporting Information	Potentially Significant Impact	Less Than Significant with Mitigation Incorporated	Less Than Significant Impact	No Impact
Would the project:				
a) Physically divide an established community?				X
b) Cause a significant environmental impact due to a conflict with any land use plan, policy, or regulation adopted for the purpose of avoiding or mitigating an environmental effect?				X

Regulatory Setting

State

California Department of Fish and Wildlife

Lake and Streambed Alteration Program (LSA; code section 1600) Natural Community Conservation Planning (NCCP; code section 2800) State Water Resources Control Board Cannabis Cultivation General Order (WQ 2019-001-DWQ)

General Waste Discharge Order Requirements for Composting Operations (WQ 2015-0121-DWQ) Construction Stormwater Program (SWPP)

Regional

Humboldt County General Plan (2017) CMMLUO no. 2559 Zoning Regulations (County Code, Title III, division 1)

Existing Conditions

The proposed project is located on private land. The access to the site is an un-named private dive, approximately 3.2 miles long off of Alderpoint Road. Alderpoint Road is a classified as a rural major collector. According to the US Department of Transportation (2000), a rural collector is a road that connects local roads and streets with arterials; collectors provide less mobility than arterials at lower speeds and for shorter distances. Alderpoint road has an average speed limit of 45 mph and two lanes of traffic.

The principal land use on the project parcel is Agriculture Grazing (AG). In addition to cattle ranching, the Humboldt County General Plan (Table 4-G; Land Use Element) allows an AG land use designation to include general agriculture and intensive agriculture among other uses. The zoning is reported (HUM GIS) as Agriculture Exclusive and Timber Production (AE-B-5(160);TPZ). The B-5(160) means that the parcel must meet specific conditions for development; in this case, the parcel density range is established at a minimum of 160 acres. The project leases the land for cannabis production on a portion of the over 1,000 acre parcel, which is otherwise used primarily for cattle ranching.

Discussion of Significance

a) No impact. The projects will not physically divide an established community. The employees that travel to and from the project for work will travel on Alderpoint Road. They will park in the proposed parking area of the private road off of Alderpoint Road and carpool with other employees the 3.2 miles to the project parking area near the Multi-Use Building. From there, they will walk to their assigned daily workstations. The entirety of the private road and the project footprint (existing and proposed) will be located off of Alderpoint Road on private property that is leased by the project proponent. Alderpoint Road is a rural collector and is therefore intended and maintained as commuting route (connecting to larger capacity roads like Hwy 36 or Hwy 101) for rural residents. This project will not divide a community.

b) No Impact. The project will not cause a significant environmental impact due to a conflict with any applicable land use plan, policy, or regulation adopted for the purpose of avoiding or mitigating an environmental effect. The proposed development will take place on one (1) parcel of land with the principal land use as Agriculture Grazing and Timber Production. The Humboldt County General Plan specifies the land use as AG, which allows for general and intensive agricultural use. Adjacent lands to the project are zoned similar to the project area and are utilized for agriculture (including large scale greenhouse agriculture and other cannabis cultivation), rural residential, ranching, open space, and wildlife habitat. Water quality compliance is planned for and checked by CDFW LSA and SWRCB regulated Clean Water Act compliance. The project is enrolled in the SWRCB Cannabis General Order and regional air quality conformance is supported with project design elements that include the application of gravel to all project access roads and the watering of graded areas and stockpiles during construction when meteorologically conditions apply. These components reduce the impact on air quality to less than significant. The biological regulations for land use are described in detail in the Biological Section.

The project, per the requirements of the CMMLUO and the General Plan (AG-P16), will be designed to minimize the placement of buildings, impermeable surfaces, or non-agricultural uses on land defined as prime agricultural land. The large Multi-Use Building is a rebuild; it will be located on upland areas and not on the delineated Prime Ag land (Site Plan, Appendix A). The cultivation will be directly inground, and the propagation greenhouses will have weed matting (permeable) over native ground. The only hardening will be associated with the engineered foundation for the 1,000,000 gallon rainwater catchment tank (167-foot diameter). This tank has a direct agricultural use as it will provide irrigation water for the proposed cultivation; therefore, the hardening of the prime ag land by the tank does not conflict with a land use policy.

The project area is not part of a regional conservation plan, habitat conservation plan (HCP) or natural community conservation plan (NCCP). Neither Humboldt County, nor any areas within the county are a part of a binding, regional conservation plan with the California Department of Fish and Wildlife (CDFW, 2019).

Cumulative Impact

These projects will not physically divide an established community. The project consists of activities historically and currently present in the surrounding area. The projects will not conflict with any applicable land use plan, policy, or regulation of any agency with jurisdiction over the project; the project will not have a cumulatively considerable impact.

4.12 MINERAL RESOURCES

Issues and Supporting Information	Potentially Significant Impact	Less Than Significant with Mitigation Incorporated	Less Than Significant Impact	No Impact
Would the project:				
a) Result in the loss of availability of a known mineral resource that would be of value to the region and the residents of the state?				X
b) Result in the loss of availability of a locally- important mineral resource recovery site delineated on a local general plan, specific plan or other land use plan?				X

Regulatory Setting

Humboldt County General Plan (2017) Chapter 10: Conservation and Open Space

• MR-P3. Right to Mine.

Discretionary projects within 1,000 feet of vested and permitted surface mining extraction sites or a minimum of 300 feet along existing haul routes shall be required to record a notice of the right to mine against the property for which a discretionary permit is sought. The notice shall advise owners and subsequent interests in ownership that the existing mining operation has a permitted right to continued mining operations.

• MR-S7. Hearing Notification.

For discretionary decisions associated with SMARA mining operations shown on maps in Appendix F - Map Book, public notice shall be provided to landowners within 1,000 feet of the mining operation or 1,500 feet from any associated processing plant, and a minimum of 300 feet along proposed haul routes. Similarly, for discretionary projects within 1,000 feet of mining operations, notice shall be provided to the mine owners.

Existing Conditions

Riverine sediment (gravel) is considered an important mineral resource and is widely mined for construction aggregate in Humboldt County. Streamside landslides are important local sources of sediment in places where rock units are highly fractured, slopes are steep, or barren soils are exposed. There is an abundance of riverine aggregate in the Mad River system. According to the example provided by the Humboldt County General Plan (2017; 10.4.2), in 2007, around 70% of all local sand and gravel production came from mining along the Eel and Van Duzen Rivers. There are no Surface Mining and Reclamation Act parcels (SMARA) on or directly adjacent to the project parcel. There is a sand and gravel surface mining operation northwest of the project parcel on Thurman Creek (Mine ID no. 91-12-0060; Figure 20). The California Department of Conservation's Division of Mine Reclamation (DMR) describes this as an active gravel bar skimming/pitting mine owned and operated by Humboldt County. The haul road is assumed to be the main road, Alderpoint Road, with travel to the north and south. The county of Humboldt Public Works Dept, when contacted (April 2, 2020, personal communication), explained that the site was skimmed once to date in an effort to reduce flows and protect the existing

bridge (Alderpoint Road) at the site. Public Works indicated that, pending permitting, the site may be impacted again in the next year to maintain road and bridge integrity.



Figure 20. SMARA parcel located on Alderpoint Road in project vicinity

The project site has an onsite borrow pit that is an established and ongoing source of rock for ranch road maintenance. This borrow pit will continue to be utilized at baseline levels by the ranch; the ranch's lessee, the project proponent, will source rock for roads and parking from local, offsite sources.

Discussion of Significance

a) No Impact. The project will not result in the loss of availability of a known mineral resource that would be of value to the region and the residents of the state. Discussion for finding b applies to both finding a) & b). There is a mineral resource recovery site located in the vicinity of the project. The project will have no potentially direct impacts to the mining operation or the mineral resource. Indirect impacts to the mining project would be possible congestion of the mining parcel's haul routes. The haul route, Alderpoint Road, will experience increased traffic during the morning and evening as the project construction workers and then the project employees will add additional vehicles on the road (See Transportation, 4.16, for more information on vehicle traffic). However, because the Humboldt County Department of Public Works describes this SMARA parcel as an operation designed to provide bridge and road security with inconsistent and infrequent activity, the project expects that no direct or indirect impacts to mineral resources or mining operations.

b) No Impact. The project will not result in the loss of availability of a locally important mineral resource recovery site delineated on a local general plan, specific plan, or other land use plan. A search of the most recent California Department of Conservation data includes a map of currently producing aggregate

mines in the area (Map Sheet 52, 2018) revealed one gravel skimming/pitting mine on Thurman Creek. Apart from the registered mines in the area, Humboldt County remains unclassified in terms of Mineral Land Classifications or designated Mineral Resource Zones (Special Pub 51, 2000).

Cumulative Impacts

These projects will not result in the direct loss of availability of a known mineral resource that would be of value to the region and the residents of the state. There are no other SMARA parcels (HUM GIS) on Alderpoint Road. Any traffic increases due to cannabis projects in the area could not, therefore, create a cumulative adverse impact by effecting haul routes. The project is not expected to have a cumulatively considerable impact on mineral resources.

<u>4.13 NOISE</u>

Issues and Supporting Information	Potentially Significant Impact	Less Than Significant with Mitigation Incorporated	Less Than Significant Impact	No Impact
Would the project:				
a) Generation of a substantial temporary or permanent increase in ambient noise levels in the vicinity of the project in excess of standards established in the local general plan or noise ordinance, or applicable plans of other agencies?			X	
b) Generation of excessive groundborne vibration or groundborne noise levels?			X	
c) For a project located within the vicinity of a private airstrip or an airport land use plan or, where such a plan has not been adopted, within two miles of a public airport or public use airport, would the project expose people residing or working in the project area to excessive noise levels?				X

Regulatory Setting

State

CDFA CalCannabis Cultivation and Licensing Regulations, Cal. Code Regs. tit.3, § 8000 et seq.

• § 8104(e); § 8306.

Regional

Humboldt County General Plan (2015); Land Use/Noise Compatibility Standards (as reproduced in the 2017 Draft EIR for Amendment to Humboldt County Code Regulating Commercial Cannabis Activities)

	.	Land Use Interpretation for L _{dn} Value					
Land Use Category	Maximum interior exposure, L _{dn} ı	Clearly Acceptable	Normally Acceptable	Normally Unacceptable	Clearly Unacceptable		
Auditoriums, Concert Halls, Music Shells	35	Under 50	50-60	60-70	Above 70		
Sports Arenas, Outdoor Spectator Sports	N/A	Under 60	60-65	65-75	Above 75		
Playgrounds, Neighborhood Parks	N/A	Under 55	55-65	65-75	Above 75		
Golf Courses, Riding Stables, Water Rec., Cemeteries	N/A	Under 60	60-70	70-80	Above 80		
Office Buildings, Personal, Business and Professional	50	Under 65	65-75	75-80	Above 80		
Commercial-Retail, Movie Theaters, Restaurants	50	Under 65	65-75	75-80	Above 80		
Commercial-Wholesale, Some Retail, Ind., Mfg., Util.	N/A	Under 70	70-80	80-85	Above 85		
Manufacturing, Communications (Noise Sensitive)	N/A	Under 55	55-70	70-80	Above 80		
Livestock Farming, Animal Breeding	N/A	Under 60	60-75	75-80	Above 80		
Agriculture (except Livestock), Mining, Fishing	N/A	Under 75	Above 75	N/A	N/A		
Public Right-of-Way	N/A	Under 75	75-85	Above 85	N/A		
Extensive Natural Recreation Areas	N/A	Under 60	60-75	75-85	Above 85		
Notes: N/A=Not applicable			•	•			

Table 3.10-3 Land Use/Noise Compatibility Standards

Due to exterior sources.

Source: Humboldt County 2015

Humboldt County General Plan (2017 update) Part 4, Ch13. Noise Element

N-S7. Short-term Noise Performance Standards (Lmax).

The following noise standards, unless otherwise specifically indicated, shall apply to all property within their assigned noise zones and such standards shall constitute the maximum permissible noise level within the respective zones.

SHORT-TERM NOISE STANDARDS (Lmax)									
Zoning Classification	Day (maximum) 6:00 a.m. to 10:00 p.m. dBA	Night (maximum) 10:00 p.m. to 6:00 a.m. dBA							
MG, MC, AE, TPZ,TC, AG, FP,									
FR, MH	80	70							
CN, MB, ML, RRA, CG, CR C-1, C-2. C-3,	75	65							
RM, R-3, R-4	65	60							
RS, R-1, R-2, NR	65	60							

Exceptions.

The Short Term Noise levels shown in the above table shall not apply to uses such as, but not limited to:

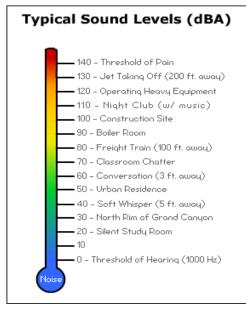
- 1. Portable generator use in areas served by public electricity when electrical service is interrupted during emergencies as determined by the Planning Director.
- 2. Temporary events in conformance with an approved Conditional Use Permit.
- 3. Use of chainsaws for cutting firewood and power equipment used for landscape maintenance when accessory to permitted on-site uses.
- 4. Heavy equipment and power tools used during construction of permitted structures when conforming to the terms of the approved permit.
- 5. Emergency vehicles.

Humboldt County CMMLUO no 2559 (1.0)

55.4.11 Performance Standards for all CMMLUO Cultivation and Processing Operations - (o)
 The noise produced by a generator used for cannabis cultivation shall not be audible by humans from neighboring residences. The combined decibel (dBA) level for all noise sources, including generators, at the property line shall be no more than 60 decibels. Where applicable, sound levels must also show that they will not result in the harassment of Marbled Murrelet or Spotted Owl species.

Existing Conditions

As the area has long been used for grazing land, and more recently, for cannabis cultivation. The unnamed private road that serves as the pirmary access to the project area is currently used by an existing project employee to reach the existing garden (16,800 sq. ft). The cattle rancher that operates on the project parcel will also travel this raod as it provides an established and maintained route into the parcel. The rancher uses a truck and trailer as well as horses to find and reach dispersed cattle.



Analysis of Impacts

The following description and analysis of noise created by the proposed project and its components relies on several basic definitions of sound and types of sound measurements.

Ambient- in this document, refers to the typical background sounds at the project location.

Attenuation- refers to the reduction of noise levels in relation to distance, interference, etc. A point source of sound attenuated at a rate of six (6) dB for every doubling of the distance away from the source.

Decibels- (dB) express sound intensity as a logarithmic unit of sound. dBA is the expression of the decibel with the most common method of weighting applied –'A' weighting. dBA is often described as the measurement of noise perceived by the human ear.

Figure 21. Typical sound levels; retrieved 4/19 from OSHA.gov

The sensitive receptors in the vicinity of the project sites include rural residences and sensitive wildlife. The nearest residence is at the junction of the unnamed access road with Alderpoint Road (approximately 1.5 miles due west, southwest of the proposed development).

Sensitive receptors – wildlife, are discussed in detail in the Biological Resources section (4.3) of this document.

Construction

The construction noise will come from a variety of heavy equipment (Table 27) and be intermittent, depending on the phase of construction and equipment in use. The project anticipates that all construction

(earthwork, propagation greenhouses, Multi-Use Building, septic, and finish work) will be completed in a time frame of 13 - 20 weeks (not consecutive; see construction details, section 2.8) All outdoor construction activity and use of heavy equipment outdoors shall take place between 7:00 a.m. and 6:00 p.m., Monday through Friday, and between 9:00 a.m. and 6:00 p.m. on Saturday and Sunday. The primary source of noise will be concentrated in the first several weeks as the construction focuses on completing the surfacing of the access road, scraping/grading for the Multi-Use Building and the rainwater catchment pond, and the excavation work for the septic system and the alternative power system. Additional noise will come from the concrete trucks delivering loads (potenailly over several days) for the Multi-Use Building slabs. Similarly, in Phase III, there will be some noise distrubance when the rainwater catchment tank site is leveled and the slab poured.

Sound Source	Receptor	Level (dBA)	dBA at 50ft	dBA at 1000ft	dBA at 2000ft	dBA at 4000ft
	Dist. (ft)					
Backhoe/ Loader Operation	20	84	≈76	≈50	≈44	≈38
Concrete Truck/Mixer	20	84	≈76	≈50	≈44	≈38
Compactor	50	80	80	≈56	≈46	≈43
Dump Truck	50	84	84	≈ 60	≈54	≈48

Table 27. Sound levels for heavy equipment

Source: Federal highway administration Construction Noise Handbook. Accessed 12/10/18 https://www.fhwa.dot.gov/Environment/noise/construction_noise/handbook/handbook09.cfm

• Operational noise

Operational noise will come from project employees driving on project roads and talking/laughing while working in the gardens and in the Multi-Use Building. The project will also experience noise from operational systems. Operational systems include fans, dehumidifiers, and generators.

Vehicle Travel

Vehicle traffic associated with daily project operations will be, primarily, the employees (Phase I) or the project van(s) (Phase II/III) traveling to and from the site. During Phase I, the employees are anticipated to number approximately six (6); the trips for Phase I employee travel will be six (6) round trips per day. During Phases II and III, the project will use a van or vans to pick up the 20-25 employees from their place of residence. The van trips for employee travel will be two (2) round trips. Additional anticipated vehicle traffic will come from a weekly project trip that will include, among other things, garbage/recycle removal, propane refilling, and general supply pickup (fertilizers/pesticides, wood product for gasifier if needed, and miscellaneous.). There will also be a clone and potting soil pickup and delivery to the site two (2) times a year that will be made by the project proponents or an employee, and an annual (or biannual) refill of the propane tank. The project traffic will have a maximum daily average of 6.25 vehicles during Phase I and a maximum daily average of 2.25 during Phase II/III (See Transportation, 4.17).

The project will increase the number of cars and trucks driving on the primary access road, Alderpoint Road during morning and evening commute times when the road is likely to receive much of its daily traffic. Because Alderpoint Road is paved, and because the road is a major collector that is designed for commuting traffic, a daily addition of 6.25 round trips per day will not add a significant level of new traffic and therefore will not add a significant level of noise.

The unnamed access road will also see project traffic, though less than 6.25 due to the carpooling strategy that will be followed during Phase I, whereby only one to two (1-2) vehicles (accommodating around 6 employees) will travel the full length of the access road, and the vanpooling that will be implemented during Phase II/III. This limited daily traffic numbers (less than three (3) round trips on the unnamed private road), and a posted low speed limit of the unnamed private access road (10 mph), and the distance from neighbors, mean that traffic related noise is not expected to have any impact on nearby neighbors or community members. The potential impacts on sensitive wildlife are discussed in more depth in the Biological Resources section of this document (4.4).

Employee Generated Noise

It is generally agreed that conversation and background music in an office is around 60 dBA (Figure 21). The work taking place inside of the Multi-Use Building will include talking, listening to music, etc., but these noise levels will be attenuated by the walls of the building and will not have a significant impact outside of the building. The employees will generally be working alone in the gardens. The project proponents expect that the employees will listen to music on headphones or occasionally communicate with other employees that are near as they work in the cultivation areas. Employee work includes soil preparation and plant tending. The soil preparation will include tilling by hand (non-motorized) and mixing in of amendments. Plant tending includes application of sulfur with a gas powered fogger. The equipment is used sporadically (once or twice a season) and will have a temporary and less than significant impact (similar to string trimmer or a chainsaw). The work areas (six (6) acres of proposed outdoor on Sherman Flat and 16,800 sq. ft. of existing) are very large and located on a large parcel (over 1,000 acres). Occasional talking at various and variable locations at a level of average conversation (60dBA at 3-feet) and the temporary and uncommon use of a motorized sprayer will not have any significant impact on sensitive receptors.

Fan/Trimmer Noise- Multi-Use Building

There will be systems that make noise inside of the Multi-Use Building. These consist of ceiling mounted interior circulation fans (they do not vent to the exterior) and the possible use of an electric trimmers. The County of Humboldt, in the 2017 draft EIR of the Cannabis Ordinance, 2.0, described the noise from motorized trimmers as meeting the General Plan Noise Compatibility Standards (daytime) by virtue of established setbacks alone (Impact 3.10-2). This means that the noise from the project's interior processing systems are expected to comply with the county nuisance regulations. However, each site is a unique combination of components and should be individually analyzed. The following is a site specific analysis of expected noise generated by the Multi-Use Building.

Humboldt County's General Plan describes a standard frame house as reducing sound transmission by 15dBA (Ch13, 2017a). This degree of sound reduction is reproduced from the Humboldt County Framework Plan from 1984 (Volume 1, section 3240. Other sources describe the reduction of noise as more significant, depending on the materials the sound will pass through. For example, the U.S. Department of Housing and Urban Development's (HUD) *Noise Guidebook* (2009) lists a 2-inch piece of cedar and a sheet of 24 gauge steel as having a Transmission Loss (TL) value of 18 dBA where TL represents the amount noise levels will be reduced when the sound waves pass through the material. The reduction in noise transmission will be more than the result of the specific material used on the outside of

the building; The interior fans and sporadic potential use of motorized trimmer noises on this project will have the additional noise reduction provided by the insulation in the walls of the Multi-Use Building. as well as the material that covers the walls (gypsum board/dry wall, etc.). Therefore, while the benefit from the wall insulation and cover is greatly dependent on the wall assembly (spacers, dead air, insulation type, etc.) and the frequency of the sound itself, it can be assumed that structure will result in no less than 18dBA loss in noise volume (dBA).

If a power trimmer is used, it can be quite loud, around 81 dBA at 3-feet away, according to the source used in the Humboldt County Draft EIR for the CCLUO (2017). Assuming that the trimming machine is located at least 1-foot off the wall (on a table) and that there is at least 23-feet between the outside of the building and the forest edge, distance attenuation, most commonly understood to be 6dBA every doubling of the distance away from the source, will result in drop from 81dBA to 51dBA (Table 28). A further, minimum reduction of 18 dBA is taken to account for the attenuation of the building with the result an estimated noise level of 33 dBA at 23-feet from the source (effectively, the tree line).

Table 28. Estimated mechanized trimmer noise (dBA) with distance attenuation*

Feet	3	6	12	24
dBA	81	75	69	51

* Distance attenuation is a result of an increase in distance from the source only. Sound attenuated (is reduced) from a point source at a rate of 6dBA per doubling of the distance from the source. Other factors, such as topography, physical, barriers, humidity, wind, etc. are not included in this table.

Fan Noise- Propagation Greenhouses

The propagation greenhouses on the project will require environmental controls for managing interior conditions and clone success. Ventilation fans are the primary source of air exchange in the greenhouses and have the potential to impact total project noise. In the existing propagation greenhouse, just south of the 16,800 sq. ft. cultivation, there are two (2) endwall fans (one (1) on each side of the greenhouse): 28-inch AC fans from Snap-Fan in Arcata. The project will also install one (1) endwall fan on each end of the four (4) proposed propagation greenhouse on Sherman Flat. According to the Snap-Fan representative (See correspondence in Appendix C), these fans, at 100% power, produce a noise level of 45 dBA at three (3) meteres (9.8-feet) which attenuates to 39 dBA at six (6) meters (19.7-feet). See Table 29.

Table 29. Sna	p-Fan noise levels	(dBA) at selec	t distances (excerpt	t from Snap-Fan	provided data, Appendix	C)
---------------	--------------------	----------------	----------------------	-----------------	-------------------------	----

% DutyCycle	RPM	Distance	dB(A) Sound Pressure
50%	470	3m	32
50%	470	6m	26
100%	940	3m	45
100%	940	6m	39

At the location of the proposed porpagation greenhouses, it is possible that the sound levels will compounded; sound is calculated using a logarthmic scale and not merely added togeter. Using the table

provided by the engineering toolbox below (Table 30), combining the sounds between the two proximal and identical propagation fans on the end walls of each propagation greenhouse results in the additon of three (3) dB.

Due to spacing of greenhouses, compnding noise from more than one (1) pair of adjacent enwall fans (ie: from three or four (3-4) greenhouses) is not anticipated.

Number of Identical Sources	Increase in Sound Power Lever (dB)				
2	3				
3	4.8				
4	6				
5	7				
10	10				
15	11.8				
20	13				

 Table 30. Adding Identical Noise Sources: Engineeringtoolbox.com

Sound power and sound pressure are not identical factors; however, there is a generally a correlation between the increase in overall power (dB) and the increase in percieved level of noise (dBA). One source describes it, in simplified terms, as cause and effect (sengpielaudio.com), with the source of the noise, the fan power, remaining constant. The data from Snap-Fan upholds this assumption, demonstrating that at 3m at 100% power, the sound power is 66 dB and the sound pressure is 45 dBA. After doubling the distance to 6m, the sound power (the cause of the sound that is heard) is still 66 dBA. The three (3) decibel increase in sound power (cause) discussed above (Table 30) will result in an increase in sound pressure (effect). For the purposes of this analysis, we will assign the three (3) decibels directly to the sound pressure measurements provided by Snap Fan. Therefore, with the combined sound power level and resulting sound pressure level described as a 3 dB increase in sound pressure, two (2) fans from two (2) nearby greenhouses could have the potential to contribute 48 dBA at around 10 feet from the greenhouse endwall fans (Table 31).

Table 31. Estimated fan noise with distance attenuation*

2 - 28" Snap-Fans	Distance (m)	3	6	12	24	48
@ 100% power	((nearest foot))	(10)	(20)	(40)	(79)	(158)
potential increase of 3dB	Decibels	48	42	36	30	24

* Distance attenuation is a result of an increase in distance from the source only. Sound attenuated (is reduced) from a point source at a rate of 6dBA per doubling of the distance from the source. Other factors, such as topography, physical, barriers, humidity, wind, etc. are not included in this table.

The four (4) proposed seasonal propagation greenhouses (on Sherman Flat) will be in an open grassland area over 150-feet from nearby forested habitat, around 1.5 miles from the nearest rural resident, and approximatly 1,784-feet (just under 1/3 mile) to the nearest parcel boundary (Figure 23).

The existing propagation greenhouse is located on the south side of the existing 16,800 sq. ft. garden in an open grassland area over 300-feet from nearby forested area, around 1.5 miles from the nearest rural resident, and approximatly 825-feet to the nearest parcel boundary (Figure 23).

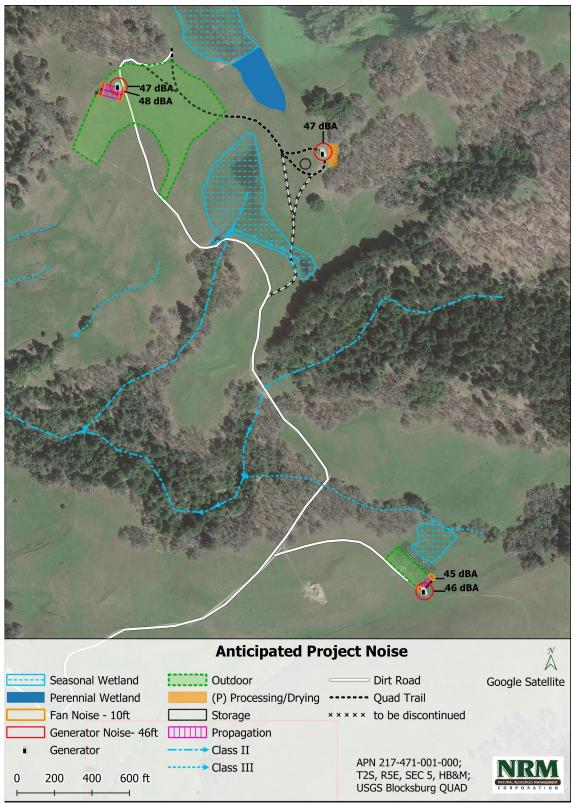


Figure 22. Anticipated Project Noise: Temporary Power, Phase I layout: Location of existing and proposed generators and fans with estimated noise levels (Tables 33 and 35). Note: generator noise at (P) Processing/Drying Building represents one (1) generator.

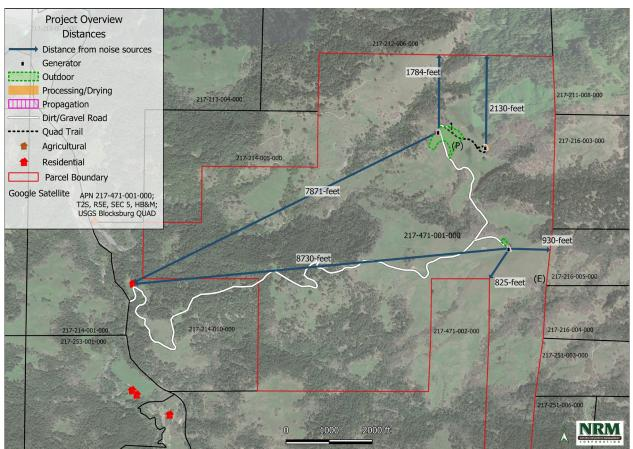


Figure 23. Distances between noise sources, parcel boundaries, and nearest neighbor

Gasifier

The noise level of the gasifier is directly related to that of the generator used; because the proposed generator, a 4kw generator, is significantly smaller and quieter than the project's primary generators (2.7.1.1), and because it will occupy the same location as the project's primary generators, all analysis associated with the primary generators (see below and section 4.4.2) will include the potential impacts of the gasifier and no further discussion or analysis regarding the gasifier/generator noise impacts are required.

Generator Noise

The project will use one (1) Honda EU7000iS generator to run lights and fans in the propagation greenhouses during Phase I to grow clones to an appropriate outdoor planting stage and one (1) or two (2) Honda EU7000iS generators at the Multi-Use Building for flower drying. The project will use one (1) Honda EU3000iS generator to run lights and fans in the existing propagation greenhouse.

The noise that each generator produces fluctuates as the engines run at various loads. At 100% rated capacity (7,000 Watts AC), the Honda 7000iS generator produces 58 decibels (dBA) at 23 feet away from the generator. At 1/4 load the Honda 7000iS generator produces 52 dBA at 23 feet away. The smaller powered generator that is located at the existing garden runs only slightly quieter. At 100% rated capacity (3,000 W), the Honda EU3000iS generator produces 57 decibels (dBA) at 23 feet away from the

generator. Attenuating over distance, the 7000iS generator and the 3000iS generators would be reduced to a noise level below 50 dBA at a point before 92 feet away from the generators. See Table 32 below.

	Distance (feet)	23	46	92	184	368	736
Honda EU 7000 iS	Decibels (dBA)	58	52	46	40	34	28
Honda EU 3000 iS	Decibels (dBA)	57	51	45	39	33	29

Table 32. Estimated generator noise (dBA) with distance attenuation*

* Distance attenuation is a result of an increase in distance from the source only. Sound attenuated (is reduced) from a point source at a rate of 6 dBA per doubling of the distance from the source. Other factors, such as topography, physical, barriers, humidity, wind, etc. are not included in this table.

In addition to the physical attenuation over distance, the noise from the generators is further diminished by their location inside of a generator shed (planned shed for the 7000iS and an existing shed for the 3000iS). The existing generator shed is constructed with 2x4s and plywood with no insulation. The planned generator sheds for the 7000iSs will be similarly constructed. As discussed in the Draft EIR (2017) for the Humboldt County CCLUO (no. 2599), shielding of the noise source that is high enough to break the line of sight between the source and the receiver will, on average, result in five (5) decibels of noise reduction. Incorporating the five (5) dB noise reduction to the initial noise measurement (58dB at 23-ft away and 57dB at 23-ft away) the initial sound that is attenuated becomes 53-dB and 53dB at 23-ft eet. The subsequent noise for project generators, attenuating due to the physical barrier of the sheds and over distance, results in the following:

The 7000iS generator and the 3000iS generator will produce a level of noise below 50 dBA at a point before 46 feet away from the generators.

By the time the sound reaches the nearest parcel boundary at 825-feet away from the existing cultivation area, the noise from the Honda EU3000iS generators is less than 23 dBA and is not likely to be distinguishable from ambient noise. The sound from either generator at any place of use will be almost imperceptible at distances over 736-feet. See Table 33 below and Figures 22 & 23 above. No property boundary or resident will perceive noise from the fans or generators used during project operations.

Tuble 35. Estimated gen	Distance (feet)	23	46	92	184	368	736
Honda EU 7000 iS	Decibels (dBA)	53	47	41	35	29	23
Honda EU 3000 iS	Decibels (dBA)	52	46	40	34	28	22

Table 33. Estimated generator noise (dBA) with distance* and barrier attenuation

* Distance attenuation is a result of an increase in distance from the source only. Sound attenuated (is reduced) from a point source at a rate of 6 dBA per doubling of the distance from the source. Other factors, such as topography, physical, barriers, humidity, wind, etc. are not included in this table.

Cumulative Noise

Generators

As discussed previously, if needed, the project will use two (2) Honda EU7000iS generators to power the Multi-Use Building during Phase I and Phase II (though Phase II use is not anticipated). In this parallel configuration, the generators are expected to produce additional noise. Using the Engineering Toolbox resource (Table 30), adding two identical noise sources will result in an increase of 3 decibels. Accordingly, the noise from the parallel configuration of Honda EU7000iS generators will result in 61 (58+3) dBA at 23-feet. With barrier attenuation, a 5-dBA noise reduction, the noise is reduced to 56 dBA at 23-feet away. With attenuation (See Table 34), the result is that, at a distance greater than 46-away from the source, the noise level will be less than 50dBA.

Table 34. Estimated noise (dBA) of two (2) generators in parallel configuration with distance* and barrier attenuation

	Distance (feet)	23	46	92	184	368
Honda EU 7000 iS (2 generators, parallel configuration)	Decibels (dBA)	56	50	44	38	32

* Distance attenuation is a result of an increase in distance from the source only. Sound attenuated (is reduced) from a point source at a rate of 6 dBA per doubling of the distance from the source. Other factors, such as topography, physical, barriers, humidity, wind, etc. are not included in this table.

Generators and Fans

At Sherman Flat, the proposed greenhouse fans and the generator are unlikely to impact the cumulative noise present in the immediate vicinity of the project. However, in the event that the frequencies of the noise sources do overlap, using the reference table from the Engineer's Toolbox for adding different signal strengths (Table 35 below) and assuming the maximum increase in noise – 3dBA, the total potential cumulative noise in the area of overlap could increase to 51 dBA. The cumulative noise would not persist beyond the immediate overlap as the sound sources are different and the sound waves are traveling at different speeds.

Similarly, at the existing garden to the South of the proposed development on Sherman Flat, the generator and the propagation fans could experience limited overlap. Using the reference table from the Engineer's Toolbox for adding different signal strengths (Table 35 below) and assuming the maximum increase in noise – 3dBA, the total potential cumulative noise in the area of overlap could increase to 49 dBA. The cumulative noise, if occurring, would not be significant in that the cumulative impact is reduced to the immediate area and does not propagate outward as it would from two identical sources.

Signal Level Difference between two Sources <i>(dB)</i>	Decibels to Add to the Highest Signal Level <i>(dB)</i>
0	3
1	2.5
2	2
3	2
4	1.5
5	1
6	1
7	1
8	0.5
9	0.5
10	0.5
> 10	0

Table 35. Adding Different Noise Sources: Engineeringtoolbox.com

Cumulative noise from generators and propagation greenhouse fans will not be significant and will not be discussed further.

Discussion of Significance

a) Less than Significant. The project will not generate a substantial temporary or permanent increase in ambient noise levels in the vicinity of the project in excess of standards established in the local general plan or noise ordinance, or applicable plans of other agencies.

Project Construction

The Humboldt County General Plan Short Term Noise Ordinance (N-S7) allows up to 80 dBA for short term construction related noises in Agricultural zoned land. The CMMLUO setback of 30 feet from the property line is met at this site; the closest development to the property line will be the Multi-Use Building planned for Sherman Flat (Figure 23); this building will be approximately 1,500-feet away from the eastern property boundary and 2,130-feet from the northern boundary. The nearest sensitive receptors (neighbors) are approximately 1.5 miles to the southwest and not likely to perceive the noise from any components the project's site construction (Figure 23). The noise created by road improvements, including road scraping and the addition of gravel would not be considered excessive or atypical noise in this rural environment where ranch roads are a necessary part of parcel access.

Project Operations

As required by the Humboldt County CMMLUO no. 2559, the combined decibel (dBA) level for all noise sources, (employees, fans, generators, car noises), at the property line will not exceed 60 decibels.

b) Less than Significant.

Project Construction

The potential for groundborne noise comes, primarily, from the proposed use of heavy equipment during the construction phase. The most commonly associated activities with groundborne noise are piledriving and blasting; these are not a part of proposed project construction. The use of construction equipment will be temporary and removed (1.5 miles) from sensitive human receptors. The temporary nature of the construction (3 weeks of heavy equipment use with 16 weeks maximum for all construction), the rural setting (trucks and trailers, chainsaw and commercial logging activities are common, currently, and

historically, in the project area), and the significant distance from sensitive receptors (neighbors) combine to render any potential groundborne noise from construction equipment (Table 27) to less than significant.

Project Operations

There will be no impact on groundborne vibrations. The nature of the project is agricultural with the majority of the labor put into tending the crops. Generators and fans will be used, but generators use will be temporary. The spacing between the fan groups and between generators (existing garden and proposed development on Sherman Flat) also ensures that any potential vibrations could not be cumulative.

The increase in traffic will primarily occur on a paved road, Alderpoint Road; as discussed in the Draft EIR for the CCLUO 2599 (2017), vibration from traffic on smooth roadways creates a vibration that is rarely perceptible. Increased traffic on rough roads can increase the perception of groundborne noise. This project will have rough roads in the form of a gravel access road that will be used mornings and evenings for employee access. On average, this road will experience 2.25 round per day during ongoing project operations; Phase I will see 6.25 roundtrips per day on average. The access road will have a maximum speed limit of 10mph. The low number of daily trips and low speed limit means that the traffic is not expected to have any impact on groundborne vibrations and noise.

c) No Impact. The project is not located within the vicinity of a private airstrip or an airport land use plan; the project is not within two (2) miles of a public airport or public use airport. The nearest airport (public or private) to the project is the Dinsmore airport, located 10 miles to the north. The project will therefore not expose people residing or working in the project area to excessive noise levels due to the proximity of an airport.

Cumulative Impact

The owner's decision to employ solar power as the project's primary power source has the important effect of eliminating, by Phase III/IV, the need for generators on site and therefore, eliminating a potentially cumulative significant noise impact on the area. The Honda generators that will be used during Phases I-III will produce less than 50-dBA at 46-feet away. When the sound reaches the nearest residential neighbor 1.5 miles to the southwest (located on Alderpoint Road), the sound will be so low as to be imperceptible. Similar to the generators, the fans used in the propagation greenhouses will increase the ambient noise level in the immediate area around the greenhouses themselves, but will be so low as to be imperceptible by the time the sound reaches the nearest neighbor at approximately 1.5 miles away. The noise produced by the project will be under the county mandated decibel limits. The size of the parcel, 1230 acres, eliminates the possibility of any additional projects adding to the ambient noise level in the immediate over distance. The project noise will not have a significant cumulative impact.

4.14 POPULATION AND HOUSING

Issues and Supporting Information	Potentially Significant Impact	Less Than Significant with Mitigation Incorporated	Less Than Significant Impact	No Impact
Would the project:				
a) Induce substantial unplanned population growth in the area, either directly (for example, by proposing new homes and businesses) or indirectly (for example, through extension of roads or other infrastructure)?				X
b) Displace substantial numbers of existing people or housing, necessitating the construction of replacement housing elsewhere?				X

Regulatory Setting

Regional

Humboldt County General Plan (2017 Update) Chapter 8, Housing Element

• 8.3 Background

The housing needs of the very low income and the shelter needs of the homeless are not being adequately met and the supply of land available for multi-family housing is constrained by infrastructure limitations and zoning.

Existing Conditions

The project is located in unincorporated Humboldt County. The project area and the surrounding areas have been historically, and are currently, used for commercial timber activities and ranching. There is a small network of private dirt roads currently used as access roads for ranching use and older roads from past logging operations. Apart from a barn, that burned down in 2019, the project area has remained undeveloped. There is no power, phone, sewer, or natural gas service to the area. The nearest communities (driving) are Blocksburg and Alderpoint. These towns are characterized by a central residential area surrounded by private land; this landscape currently includes existing cannabis cultivation operations in various stages of permitting. According to the project proponents, many of the residents within these communities already work in the cannabis industry.

Analysis of Impacts

It is estimated that the proposed project will have an average of 20 people on site during the planting and harvest season (Phase II/III). These employees are expected to be sourced from the currently unemployed or underemployed people in the surrounding area (Blocksburg and Alderpoint). The average unemployment rate for Humboldt County in November 2019 was 3% (CA EDD, 2019). While this in an exceptionally low unemployment rate for Humboldt County, the recent COVID-19 Shelter in Place mandate has resulted in many new layoffs as "non-essential" business are forced to close. The project expects to find seasonal employees in the immediate area. Local hiring will mean that jobs are not growth inducing and that no new housing will be required as a result of the project. This project will not have an onsite caretakers; no housing will be available onsite. The physical barriers to access (gates) and 24-hr

monitoring capabilities (satellite connected security cameras) will ensure site security during the off season and overnight.

The project will add an engineered alternative system that is designed to match the energy load required by the project. This system will provide energy for the Multi-Use Building and the five (5) propagation greenhouses (fans and lights).

Discussion of Significance

a) No Impact. The project will not induce substantial unplanned population growth in an area, either directly or indirectly. The proposed project will not produce any significant growth inducing impacts. Growth inducing impacts are generally caused by projects that have a direct or indirect effect on economic growth, population growth, or when the project taxes community service facilities which require upgrades beyond the existing remaining capacity. No community services (roads, gas, sewer, water) or utilities are being extended to the site.

Currently in the surrounding areas there are cannabis cultivation operations employing many people. As illegal industry contracts, the county could see a net loss in the number of people employed in the rural areas of the county. In some cases, the illegal operations are eradicated by virtue of county action. In 2018, Humboldt County sent out 330 'Cease and Desist' violations to county residents were suspected of growing illegally (Marijuana Business Daily, 2018). In November 2019, the county sent 470 letters to county residents that were suspected of growing cannabis illegally (Lincoln, 2019). To some extent, the project will replace this previously existing industry and the employees that were previously attending illegal cannabis gardens in the hills. The economic benefits of these projects would not be such that additional people might be attracted to the area. These projects will not be growth inducing; they will not require new housing.

b) No Impact. The project will not displace substantial numbers of existing people or housing, necessitating the construction of replacement housing elsewhere. The project will not displace any existing housing or people. The Humboldt County General Plan (2017) describes progress toward increasing housing as a component of zoning and infrastructure and states policies and goals to reorient community development in ways that encourage housing and shelter for very low income residents. Small scale commercial development, like this project, will offer income and employment for some of the very low income residents thereby potentially moving them into a higher level of income for which housing is not as impacted.

Cumulative Impact

Currently in the surrounding areas there are numerous illegal and unpermitted cannabis cultivation operations employing many people. As illegal industry contracts, the area should see a net loss in the number of employed people in the more rural areas of the county. To some extent, the project will replace this previously existing industry and the employees that were previously attending the crops. The economic benefits of this project would not be such that additional people might be attracted to the area. This project will not be growth inducing.

4.15 PUBLIC SERVICES

Issues and Supporting Information	Potentially Significant Impact	Less Than Significant with Mitigation Incorporated	Less Than Significant Impact	No Impact	
Would the project result in substantial adverse physical impacts associated with the provision of new o physically altered governmental facilities, the construction of which could cause significant environmental impacts, in order to maintain acceptable service ratios, response times or other performance objectives for any o the public services:					
a) Fire protection?			Х		
b) Police protection?			X		
c) Schools?				Х	
d) Parks?				Х	
e) Other public facilities?				Х	

Existing Conditions

Located off of Alderpoint Road, north of Blocksburg, the project area has limited fire and police services. The area is served by the Alderpoint Volunteer Fire Company; the company is based in Alderpoint and has a coverage area of 128 square miles and two engines (2017d). The project area is served by CalFire when they are available (seasonal). Police services are provided by the Humboldt County Sheriff's office. The nearest school is Casterlin School at 24790 Alderpoint Road, Blocksburg, CA. This K-8 school is located approximately 5.4 miles south of the most southern project component (existing 16,800 sq. ft. garden). Other public lands in the vicinity of the project area are the Six Rivers National Forest, located over one (1) mile (1.3 miles from parcel boundary, 1.8 miles from proposed project development areas) to the east. There are not public parks or recreation opportunities with five (5) miles.

Analysis of Potential Impacts

The project is not expected to be growth inducing. Employees are expected to come from nearby populations or nearby farms that have been unable to transition to the legal system (See Population and Housing for more details). Neither schools, park, nor other facilities are expected to see any significant impacts from the addition of this project to the outskirts of the small community of Blocksburg.

The project has developed a security plan. As proposed, the security plan includes the following: physical barriers, cameras, and a security alert system. There will be a perimeter fence (existing property fence will be used without modification) and locked gate at several locations (See Plot Plan, Appendix A). The proposed Multi-Use Building will be an all steel building with a safe room/vault that will contain finished product. All doors (person and roll up) will have lighting in the form of shielded, low B.U.G. rated exterior lighting. The exterior lights will be on throughout the night or as determined necessary for security and employee safety. These access points will also be equipped with satellite security cameras. There will also be security cameras at the gated entrance to the property. The security cameras will be installed by a professional security company. The cameras will be operating 24 hours a day during project operations.

The project will be developed to the highest building standards (new buildings meet updated CA building and electrical codes) and use fire resistant materials (polycarbonate cladding and roofing per Ch. 7A requirements). The project is not mapped as a very high fire hazard severity by California Department of Forestry and Fire Protection (CAL FIRE). A CAL FIRE fact sheet (2007) explains that this rating is based on the features of the area; the project area has low slopes, minimal fuel loads, high number of high humidity days, few significant stands of trees, and no significant fire history. Wildfire is discussed in more detail in this document in the section titled, Wildfire.

Humboldt County has provided a thorough analysis of the potential impacts on fire and police protection in the Draft EIR for the CCLUO. This document hereby incorporates the analysis of the Commercial Cannabis Land Use Ordinance, Draft EIR (Humboldt County, 2017). This document is used herein as a reference document containing pertinent analysis and not as a document under which this project is to be permitted. In this analysis, the county concludes that there is no evidence that permitting cannabis would increase fire protection needs and that, on the contrary, meeting California building codes with requisite electrical code inspections and safe storage of flammable materials is more likely to decrease the risk of fire and fire services. Similarly, the CCLUO analysis determined that permitting cannabis projects would not, in itself, increase the need for police services above baseline. It is recognized that cannabis is a valuable commodity and will continue to be a target for crime, but with increased security measures and an accessible path for reporting crimes, legal projects may also deter crime. Available metrics for evaluating crime, such as that produced by the California Department of Justice do not show that violent crimes are clearly connected to legalized cannabis; in the last ten years (2009 through 2018) Humboldt county experienced the highest number of homicides, (12 per year) in 2015 and 2016, which were years before and during the transition to legal cannabis (DOJ, Executive Summary Homicide in California, 2018).

Discussion of Significance

a) Less Than Significant Impact. The project will not result in physical impacts associated with the provision of new or altered fire protection facilities. As discussed above, Humboldt County found that there is no evidence to suggest that permitting new cultivation under the county ordinance would increase fire protection needs as compared to baseline conditions. This is due to the fact that new buildings and facilities would only be approved if they meet the standards of the current California Fire and Electric codes and pass all requisite inspections. This project is subject to all safety codes and will be more fire resistant due to the use of fire resistant materials in building. The burned down historic wooden barn will be replaced with steel) and the use of gravel on roads will help prevent spark fires. In addition, the project will not use a generator as a primary power source, eliminating another possible fire risk. The impact on fire protection services will be less than significant.

b) Less than Significant Impact. The project will not increase demand for law enforcement to the extent that new facilities would be required. As discussed above, there is no evidence that the security risk for permitted commercial cannabis, like this project, would increase from baseline. Available data on calls for service are not significantly increasing, nor are homicide rates in the county directly or significantly connected to legal cannabis cultivation operations. The project has a security plan that relies on restricting access (locked gates across roads, locked gates to cultivation areas, and a locked product storage area) and

satellite video surveillance. This plan is meant to deter potential criminal activity onsite. The impact on law enforcement would be less than significant.

c)-e) No Impact.

Schools: The project is not growth inducing; the project is expected to draw no new families to the area, but to employ un or underemployed people that live in the area and in nearby communities.

Parks) There are no parks near the project area. The closest public land is the Six Rivers National Forest. This project is not expected to increase the population in the area.; therefore, no public lands will see an increase in visitors due to this project.

Other Public Facilities) This project will not increase population growth and includes no residential development; therefore, it will have no impact on other public facilities.

Cumulative Impact

The project will not directly require the provision of any new or physically altered public services (fire protection, police protection, schools, parks or other). The cannabis agricultural operation proposed by the project is at a higher risk of security problems than other agricultural operations. As described above, the security risk from cumulative cannabis facilities does not depart from the security 'baseline' under which the county has been operating for over a decade and therefore cannot be considered a significant individual or cumulative impact. This is especially true considering that new development that will be permitted by Cal Cannabis is required to increase security in ways that historical, illegal cannabis cultivation operations never did (no regulation or requirements). The requirement for cannabis support structures to be built to meet strict California building codes means that less fires are expected and there will not be any cumulatively considerable impacts on fire services.

4.16 RECREATION

Issues and Supporting Information	Potentially Significant Impact	Less Than Significant with Mitigation Incorporated	Less Than Significant Impact	No Impact
Would the project:				
a) Would the project increase the use of existing neighborhood and regional parks or other recreational facilities such that substantial physical deterioration of the facility would occur or be accelerated?				X
b) Does the project include recreational facilities or require the construction or expansion of recreational facilities which might have an adverse physical effect on the environment?				X

Existing Conditions

The land in and near the project area is privately owned and primarily used for agriculture and ranching. The closest public land is the Six Rivers National Forest (1.8 miles from project development and 1.3 miles from project parcel boundary). The NF is located directly east of the project. There is no direct access in the form of a road or mapped route, and any travel would be over private land. There are no planned trails in the vicinity (2017). There are no county parks in the vicinity (Humboldt County, 2010). The nearest camping areas are located off of Hwy 101 (38 miles, driving, to Humboldt Redwoods State Park) and Hwy 36 (28 miles, driving, to Grizzly Creek State Park) (Estimates from Google Maps, 2020).

Discussion of Significance

a)- b) No Impact. The project does not include recreational facilities and would not increase the use of existing neighborhood and regional parks or other recreational facilities in such a way that the facilities would require construction or expansion; nor would the project cause substantial physical deterioration of the facility. There are no parks near the project. The project is expected to hire from an existing pool of under and unemployed residents of Humboldt County; therefore, the employees will not be in a position to seek temporary shelter in nearby parks or National Forest lands. The project is not growth inducing and the use of recreation facilities would be equivalent to baseline condition.

Cumulative Impact

The project will not increase the use of, nor would it require the construction or expansion of, recreational facilities within the surrounding area. As discussed above, the project is located on private land with no direct access to public lands and it is not in the immediate vicinity of any public parks. Employees will be sourced from existing population of under or unemployed permanent residents and will not lead to increased use of the region's camping facilities. The project will not cause a cumulatively considerable addition to the use or construction of recreational facilities in the surrounding area.

4.17 TRANSPORTATION

Issues and Supporting Information	Potentially Significant Impact	Less Than Significant with Mitigation Incorporated	Less Than Significant Impact	No Impact
Would the project:				
a) Conflict with an applicable plan, ordinance or policy addressing the circulation system, including transit, roadway, bicycle and pedestrian facilities?				X
b)Conflict or be inconsistent with CEQA guidelines section 15064.3 subdivision (b)?		X		
c) Substantially increase hazards due to a geometric design feature (e.g., sharp curves or dangerous intersections) or incompatible uses (e.g., farm equipment)?				X
d) Result in inadequate emergency access?				X

Regulatory Framework

State

California Environmental Quality Act (CEQA)

The framework for analysis of traffic impacts is changing from a level of service (LOS) metric to that of vehicle miles traveled (VMT). The requirement to use vehicle miles traveled as the metric for transportation analysis (CEQA Guidelines Section 15064.3) took effect on July 1, 2020.

Local

Humboldt County Association of Governments (HCAOG) Regional Transportation Plan (2017)

The Regional Transportation Plan (RTP), updated in 2017, sets forth the main objectives and project plans and priorities of the associated agencies and jurisdictions in Humboldt County. The main objectives of the RTP are balanced mode share/complete streets; economic vitality; efficient and viable transportation system; environmental stewardship; equitable and sustainable use of resources; and safety.

Humboldt county Proposed Resolution: Vehicle Miles Traveled (VMT) Screening Criteria and Thresholds of Significance; 2020; PLN-2020-16529

This proposed resolution, addressing California Senate Bill 743 (SB743, 2013), adopts the new metric for CEQA as Vehicle Miles Traveled (VMT) and establishes screening criteria and thresholds for significance as applied to Humboldt County. Criteria and thresholds were guided by the Humboldt County General Plan and developed in coordination with Humboldt County Public Works, Caltrans District 1, and the Humboldt county Association of Governments.

Existing Conditions

The project site can be accessed by traveling on Alderpoint Road (via Hwy 36 or Hwy 101). The entirety of Alderpoint Road is developed to the equivalent of a road category four (4) standard (Road Evaluation

Report, Appendix F). On the Southern Humboldt Circulation Map, Alderpoint Road is considered a "major collector" (2017). According to the US Department of Transportation, a Collector is a road that connects local roads and streets with arterials; collectors provide less mobility than arterials at lower speeds and for shorter distances. Alderpoint road has an average speed limit of 45 mph and two (2) lanes of traffic. Alderpoint Road is not listed as a road that is above or projected to be above capacity in the Humboldt County General Plan (2017a). According to the 2010 County Road Log, Alderpoint Road has a maximum measured current average daily traffic of 2,083 vehicles (both directions).

Analysis of Potential Impacts

Construction

The vehicle trips for the construction component of the project includes short term, specific goal oriented transportation trips (i.e.: concrete trucks, excavator transport, materials delivery) that are not reoccurring. Project construction will also include the commuting of construction employees (five (5) onsite daily on overage). Construction will occur from five (5) to seven (7) days per week for up to 16 weeks. While the specific employees are not yet hired and their origin point is unknown, the project proponents plan on hiring from the local area (communities of Blocksburg, Alderpoint and possibly as far as Garberville). The construction equipment, gravel, and foundation materials (concrete, rebar, etc.) is anticipated to come from Garberville. In order to capture the greatest potential impact on transportation (and Greenhouse Gas Emissions, 4.8), the distance of 70 miles roundtrip to Garberville is used as the baseline for construction traffic analysis. Accordingly, the estimated maximum number of round trips for the project construction is **643 round trips** with a maximum of **45,010 miles** traveled. The daily average will be approximately **5.74 round trips** per day. The breakdown of vehicle trips for construction are detailed in the table below (Table 36).

Activity	Vehicle Type	Number of round trips for construction	Total miles traveled From Garberville = 70 miles roundtrip
Deliver concrete	Concrete Truck**	36	2,520
Deliver excavator	Semi-truck w/flat bed or truck and trailer	1	70
Deliver Backhoe/loader	Semi-truck w/flat bed or truck and trailer	1	70
Onsite transport of gravel and dirt	Dump truck	1	70 30 onsite miles
Dust abatement	Water truck	1	70
Deliver Compactor/roller	Semi-truck w/flat bed or truck and trailer	1	70
Deliver Propane Tank	Flatbed truck	1	70
Delivery of Building Materials (includes gravel***)	Flatbed truck/dump truck	41	2,870
Construction Employees*	Sedan/truck	560	39,200
Total VMT for Construction Total number of round trips Total number of round trips		45,010 VMT 643 trips total tion = 5.74 trips/day	

Table 36. Project Construction: Estimated Daily Trips and VMT

* Construction employees (max of 5 onsite) will be onsite daily for a maximum of 16 weeks (7 days/week).

** Concrete truck estimate based on 4-inch deep slab and assumes that each fully loaded concrete truck can carry 10 cubic yards of material; The 7,400 square foot Multi-Use Building will require approximately 89 cubic yards of concrete. The rainwater catchment tank will require approximately 270 cubic yards of concrete.

*** Approximately 1-mile of road will need gravel from 1-inch to 3-inches deep. This analysis includes a maximum possible 36 dump truck trips from Garberville needed to deliver a maximum of 750 tons of rock.

Project Operations

The project is the expansion of existing agricultural production on the project parcel (existing 16,800 sq. ft.). Like the existing garden and many other agricultural commodities in California, the greatest amount of labor consists of human laborers that plant, tend, harvest, and process the crop. Vehicle traffic associated with daily project operations will be, primarily, the employees (Phase I) or the project van(s) (Phase II/III) traveling to and from the site. During Phase I, the employees are anticipated to number approximately six (6); the trips for Phase I employee travel will be six (6) round trips per day. During Phases II and III, the project will use a van or vans to pick up the 20-25 employees from their place of residence. The van trips for employee travel will be two (2) round trips. Additional anticipated vehicle traffic will come from a weekly project trip that will include, among other things, garbage/recycle removal, propane refilling, and general supply pickup (fertilizers/pesticides, wood product for gasifier if needed, and miscellaneous.). There will also be a clone and potting soil pickup and delivery to the site two (2) times a year that will be made by the project proponents or an employee, and an annual (or biannual) refill of the propane tank that will serve as the heat source for the Multi-Use Building. See Table 37 for the breakdown of trips and miles.

When calculating the vehicle miles traveled (VMT) and daily trips for the project (Table 37), several assumptions were made. The calculations assume that employees will be sourced locally and will travel between 12 miles (Blocksburg) and 40 miles (Alderpoint) roundtrip. The maximum anticipated distance of 40 miles for employee travel is incorporated into the VMT calculations. Supply and product delivery trips in addition to employee travel are assumed to take place between Blocksburg and as far as Eureka (120 miles round trip). The maximum anticipated distance of 120 miles for supply trips is incorporated into the VMT calculations. The calculations for annual rates are not based on a 365 day year, but reflect the actual occupation of the site by the project proponents and employees. As the project is not using artificial lighting for flowering, the project operations are limited to spring through fall; specifically, the project will occupy the site from early March through the end of October (eight (8) months and approximately 240 days).

The estimated maximum total number of round trips for the project operations during Phase I is 1,500 round trips per year. The estimated maximum daily average will be approximately 6.25 round trips per day.

The estimated maximum total number of round trips for the project operations during Phase II/III is **540** round trips per year. The estimated minimum daily average will be approximately **2.25** round trips per day.

Activity	Vehicle Type	Number of roundtrip s /month (30 days)	Number of roundtrips /year The project is active during 8 mo. of the year March – Nov (240 days)	Annual Vehicle Miles Traveled
Employee travel* Phase I, 6 trips/day	sedan/truck	180	1440	57,600
Employee travel* Phase II/III, 2 van trips/day	sedan/truck	60	480	19,200
Clone/potting soil pick up**	truck & trailer	-	3	360
Product offsite**	truck & trailer	-	6	720
Propane fuel delivery** (Refill every 6 months)	Propane truck	-	3	360
Nutrients and supplies to site; Garbage and recycle off site**		5	48	5,760
 * Number based on the expectation far as Alderpoint (40 miles max roun ** Number based on expectation the (max of 120 miles roundtrip) 	ndtrip)		Estimated # of roundtrips/year Phase I: 1,500 Phase II/III: 540 Estimated # of roundtrips/day (total/240 days) Phase I: 6.25 Phase II/III: 2.25	Annual VMT: Phase I : 64,800 Phase II/III: 26,400

Table 37. Project Operations: Estimated Annual Daily Trips and VMT

Discussion of Significance

a. No Impact. The project will not conflict with an applicable plan, ordinance or policy addressing the circulation system. The county circulation system considers the main access road, Alderpoint Road, to be a major rural collector. Alderpoint Road, from Hwy 36 to Redwood Dr. in Garberville (Hwy 101 access), provides 47 miles of paved access for the rural communities of Blocksburg, Alderpoint, and others. Alderpoint Road has an average speed limit of 45 mph and two (2) lanes of traffic. According to the Federal Dept of Transportation, a major collector is designed and maintained with the goal of providing a route between local roads and streets and arterials; arterials generally include highways, freeways, and interstates with speeds of 50-70 mph (US. DOT, 2000). The project's proposed use of Alderpoint Road to connect rural residents to their place of occupation is an appropriate use and the project will have no impact on the local circulation system.

b. Less than Significant with Mitigation Incorporated. The proposed project will not conflict or be inconstant with CEQA guidelines section 15064.3 subdivision (b) in which a project is evaluated for significance based on the potential increase of vehicle miles traveled over baseline. This project is not a

residential, office, or retail development which have the greatest influence on vehicle miles traveled. As a rural, agricultural project, the majority of vehicle trips and miles traveled come from the employees.

The Dec 2018 Technical Advisory on Evaluating Transportation Impacts in CEQA from the California Governor's Office of Planning and Research (OPR) offers several metrics for evaluating Transpiration impacts using vehicle miles traveled. For general application in screening small projects, the number of trips is less than significant if it is fewer than 110 trips per day. The project will generate significantly less than 110 trips per day (6.25); by this definition, the project will not be a significant transportation impact.

Another OPR suggested screening criterium describes projects as having less than significant impacts if they achieve a 15% lower VMT per employee than currently existing. Humboldt county does not currently have VMT data for the transit analysis zone of the Blocksburg area (personal communication with Keenan Hilton, Humboldt Planning and Building; Dec 2020); therefore, to avoid speculation regarding the current VMT of future employees, this analysis will use trips as a stand in for VMT. The project will hire a maximum of 25 employees (peak labor, Phase II/III). Assuming that these employees were working or were looking for work in the same area as they currently or recently worked, these 25 future employees equate to 25 existing vehicle trips (roundtrips). With the vanpool mitigation measure (**Mitigation Measure- Transportation 1**), the 25 existing vehicle trips is reduced to 2 future vehicle trips (roundtrips). A 15% reduction in trips would result in 21.25 trips per day. The vanpool mitigation proposal provides a 92% reduction in trips. Accordingly, the project will reduce trips (and an assumed equivalent percentage of VMT) from baseline by over 15% and will have no significant transportation impact.

Within the context of the Humboldt County Planning Department's proposed resolution, Vehicle Miles Traveled (VMT) Screening Criteria and Thresholds of Significance (PLN-2020-16529), the Screening Criteria describe cannabis cultivation operations with eight (8) or fewer employees as having a less than significant transportation impact (Exhibit A I.E.13). While the language of the document establishes a specific number of project employees (8), the intent of the criteria is to limit vehicle trips and miles traveled in order to "promote infill, encourage active transportation, and reduce greenhouse gas emissions." The employee number was used for cannabis projects as a proxy for trips per day because, as agricultural operations, "employee travel is the most significant source of VMT" (Exhibit B.I.F). Therefore, a reduction of daily trips to less than eight (8) for this project would be consistent with the intention of the Screening Criteria. While the Screening Criteria and Thresholds of Significance (PLN-2020-16529) have not been finalized by the county, the document represents an applicable local mandate on vehicle travel.

This project will have six (6) employees making six (6) roundtrips to the site during Phase I (trips per day = 6.25; annual VMT = 64,800). Phase I will have no significant transportation impacts as the employee numbers are below the screening criteria established in PLN-2020-16529.

During Phase II/III, the project will have 20-25 employees. With the incorporation of one (1) or two (2) 12-15 person passenger vans (*Mitigation Measure- Transportation 1*) to pick up and drop off employees, the trips per day is estimated to be 2.25 trips per day, with an annual VMT of 26,400 miles. Phase II/III will have no significant transportation impacts as the employee numbers are below the screening criteria

established in PLN-2020-16529. With Mitigation Incorporated, the project will have a Less than Significant Impact on transportation.

c) No Impact. The project will not substantially increase hazards due to a geometric design feature (e.g., sharp curves or dangerous intersections) or incompatible uses (e.g., farm equipment). The engineer's assessment (Appendix F) of the private road revealed that, though the road will see additional transportation of materials and people, it has adequate visibility and sufficient pull outs to provide road safety. The project improvements will be to add gravel to existing roads as well as conduct annual basic annual road improvements where needed. The existing project roads have been used in the past to facilitate logging operations and move cattle. Therefore, the movement of construction equipment and truck and trailers during the dry season will not constitute an incompatible use beyond the baseline use.

d) No Impact. The proposed project will not result in inadequate emergency access. As part of the planning process, the project is required to update signage for visibility and provide firetruck accessible access and turn arounds. The project will also have designated parking areas that will prevent road blockage. See Site Plan (Appendix A) and Figures 2 & 3.

Mitigation

<u>Mitigation Measure - Transportation 1</u>: Beginning in the second season of cultivation (Phase II), when the project intends to hire a number above eight (8) employees, the project will provide one or more passenger vans such that the daily number of employee -generated round trips is less than eight (8). The vans will pick up employee in the same way that a school bus picks up and drops off students. The van will be stored overnight at the home of the project proponent or driver and during the day, when employees are on site, vans will be parked at the Multi-Use Building. The project proponent will provide to, the Humboldt County Planning and Building Department (HCPBD), Cannabis Services Division, by Dec 31st of the year, with evidence of van use (lease/purchase agreement, contract, or equivalent) beginning the second season of cultivation after permitting (Phase II) and annually until directed otherwise by the HCPBD.

Cumulative Impact

In addition to the thresholds of trips above, it is important to consider that this project is not growth inducing (See Population and Housing, 4.14). These cannabis garden and harvest jobs are currently in the process of moving from the unquantifiable black market arena to that of the legal and observable markets, as represented by the existing garden in this project. While some cannabis farms succeed in moving into the legal market, other operations disappear (abatement) or relocate (RRR). New cannabis farms are expected to hire displaced workers. This project's potential incremental increase on the vehicle traffic of the area is not expected to be significant as the project will hire local or near local employees for seasonal farm labor.

4.18 TRIBAL CULTURAL RESOURCES

Issues and Supporting Information Would the project:	Potentially Significant Impact	Less Than Significant with Mitigation Incorporated	Less Than Significant Impact	No Impact
a) Cause a substantial adverse change in the significance of a tribal cultural resource listed or eligible for listing in the California Register of Historical Resources, or in the local register of historical resources as defined in Public Resources Code §5020.1(k)?		X		
b) Cause a substantial adverse change in the significance of a tribal cultural resource determined by the lead agency to be significant pursuant to criteria set forth in subdivision (c) of Public Resources Code §5024.1?		X		

Native American Consultation

Assembly Bill 52 is an amendment to CEQA Section 5097.94 of the Public Resources Code. AB52 established a consultation process with all California Native American tribes identified by the Native American Heritage Commission (NAHC) with cultural ties to an area and created a new class of resources under CEQA known as Tribal Cultural Resource.

The following section, describing exiting consultation with tribes that may have cultural ties to the project area, has been adapted from: *Archeological Survey Report: Blocksburg Family Farms*, September 11, 2017 and January 30, 2019, Alta Archaeological Consulting, and *A Cultural Resources Investigation of the Blocksburg Nunez Property Final Report*, July 2021, Archaeological Research and Supply Company.

The Native American Heritage Commission (NAHC) was contacted on June 29, 2017, to request a review of the Sacred Lands file for information on Native American cultural resources in the study area and to request a list of Native American contacts in this area. In the NAHC response, dated July 3, 2017, The Associated Governmental Program Analyst indicated that no known cultural resources are present in the area. On August 2, 2017, consultation letters were sent all Native American groups listed by the NAHC. On August 3, 2017, the Tribal Historic Preservation Officer of the Trinidad Rancheria replied by email to state that the project is situated outside the tribe's area of cultural concern. On August 3, 2017, the Tribal Historic of Blue Lake Rancheria replied by email to state that the project is situated outside the tribe's area of cultural concern. On August 3, 2017, the Tribal Historic Preservation Officer of Blue Lake Rancheria replied by email to state that the project is situated outside the tribe's area of cultural concern. On August 3, 2017, the Tribal Historic Preservation Officer of Blue Lake Rancheria replied by email to state that the project is situated outside the tribe's area of cultural concern. On August 3, 2017, the Tribal Historic Preservation Officer of Blue Lake Rancheria replied by email to state that the project is situated outside the tribe's area of cultural concern. Additional background research by the Bear River Band of Rohnerville Rancheria, upon a request for information, resulted in no known archaeological or cultural resources on the subject property. The Bear River THPO recommended proceeding with the cultural resource survey given the sensitivity of the area. Bear River also requested a copy of the draft report be submitted to them prior to submitting a final report to Humboldt County to afford opportunity for further

comment. The Sinkyone Intertribal Wilderness Council did not respond to requests for information. To date, no additional response(s) has been received.

The cultural resource that was discovered via the 2017 field survey will be avoided with the implementation of *Mitigation Measure- Cultural Resources 1 & 2*. See Section 4.5.

Discussion of Significance

a) No Impact with Mitigation Incorporated. The project would not cause a substantial adverse change in the significance of a tribal cultural resource listed or eligible for listing in the California Register of Historical Resources, or in the local register of historical resources as defined in Public Resources Code §5020.1(k). Avoidance and Inadvertent Discovery Protocols apply: *Mitigation Measure- Cultural Resources 1 & 2.*

b) No Impact with Mitigation Incorporated. The project would not cause a substantial adverse change in the significance of a tribal cultural resource determined by the lead agency to be significant pursuant to criteria set forth in subdivision (c) of Public Resources Code §5024.1. Avoidance and Inadvertent Discovery Protocols apply: *Mitigation Measure- Cultural Resources 1 & 2*.

4.19 UTILITIES AND SERVICE SYSTEMS

Issues and Supporting Information	Potentially Significant Impact	Less Than Significant with Mitigation Incorporated	Less Than Significant Impact	No Impact
Would the project:				
a) Require or result in the relocation or construction of new or expanded water, or wastewater treatment or storm water drainage, electric power, natural gas, or telecommunications facilities or expansion of existing facilities, the construction or relocation of which could cause significant environmental effects?				X
 b) Have sufficient water supplies available to serve the project and reasonably foreseeable future development during normal, dry and multiple dry years 			X	
c) Result in a determination by the wastewater treatment provider which serves or may serve the project that it has adequate capacity to serve the project's projected demand in addition to the provider's existing commitments?				x
d) Generate solid waste in excess of State or local standards, or in excess of the capacity of local infrastructure, or otherwise impair the attainment of solid waste reduction goals?			X	
e) Comply with federal, state, and local management and reduction statutes and regulations related to solid waste?			X	

Regulatory Setting

State

California Integrated Waste Management Act of 1989 (AB 939); updated in 2011 (AB 341)

Designed to minimize the amount of solid waste disposed of in landfills, the California Integrated Waste Management Act requires cities and counties to divert 50% percent of solid waste from landfill facilities. Waste reduction efforts must promote source reduction, recycling and composting.

• Cal Recycle has set an overall statewide diversion rate target of 75% by 2020

State Water Resources Control Board

- WQ 2014-0153-DWQ, General Waste Discharge Requirements for Small Domestic Wastewater Treatment Systems
- WQ 2015-0121-DWQ, General Waste Discharge Requirements for Composting Operations

CDFA CalCannabis Cultivation and Licensing Regulations, Cal. Code Regs. tit.3, § 8000 et seq.

• § 8102(s); § 8108; § 8308.

Humboldt County

Humboldt County Department of Environmental Health: Onsite Wastewater Treatment System Regulations and Technical Manual, November 2017

Humboldt County General Plan, 2017; Chapter 10, Conservation and Open Space 10.5 Waste Management

Existing Conditions

The project site is part of unincorporated Humboldt County. The area is not served by any municipal or community water or sewer districts. As unincorporated agricultural land, the area does not have a stormwater drainage system. The area is rural and over three (3) miles from the nearest county road and grid power source (Alderpoint Road).

Private landowners in unincorporated Humboldt County generally use septic systems for wastewater treatment as municipal systems are not available to them. The County of Humboldt is responsible for permitting and inspect these Onsite Wastewater Treatment Systems (OWTS). In some areas, known as Variance Prohibition Areas, the county imposes stricter than average regulations and inspection requirements due to a combination of challenging site conditions. The project area is not located in a Variance Prohibition Area.

Analysis of Potential Impacts

The power for the project will come from an engineered and permitted alternative energy system that will be installed onsite. The system will not be connected to the grid. Before the alternative energy system is approved and installed , the project will use two (2) generators to provide lights and fans for propagation greenhouses. This is the first part of Phase I and is expected to last up to eight (8) weeks.

The project has had soil testing performed and adequate soil for a standard septic system was identified (Appendix E, soil analysis)

The water for project use will come from a ground water well that will draw at a maximum rate of 28 gallons/minute from 200 feet below the surface. Like many wells in the area, the water is expected to come from an aquifer with no direct connection to surface water (Appendix E).

The project will produce solid waste during both the construction and the operational phases. Waste during construction will be in the form product packaging and shipping waste, concrete clean out spoils, metal cuttings, as well as components of the cultivation set up (pieces of irrigation tubing, tape, etc.). Operations related waste will come primarily from nutrient and pesticide packaging, green waste from harvests and processing, and general food related garbage and recyclables from employees. However, this project, due to its large scale, buys both pesticides and fertilizers in bulk. The ability to buy in bulk means fewer containers and an overall reduction in waste. Operational related solid waste, one large can per week on average, will be removed weekly to the Eel River transfer station.

The stalks, stems, and leaves from the cannabis plants will be composted on-site. The composting area will have impermeable flooring and be covered on three (3) sides and roofed. As agricultural composting that is protected from storm events and less than 500 cubic yards at any one time, the project expects to be exempted from enrollment in SWRCB order WQ 2015-0121-DWQ. All soil used for cultivation activities will be reused with no soil disposal occurring during long-term operations of the project.

Discussion of Significance

a) No Impact. The project would not require or result in the relocation or construction of new or expanded water, or wastewater treatment or storm water drainage, electric power, natural gas, or telecommunications facilities or expansion of existing facilities, the construction or relocation of which could cause significant environmental effects.

There are no public wastewater or public water systems serving the site. The site is rural and no connection to a water system or wastewater treatment facility is currently possible. Wastewater will be treated with onsite septic. They will be no impacts on wastewater treatment providers as there are none serving the project. The project will not exceed wastewater treatment requirements of the applicable Regional Water Quality Control Board. The project will establish one (1) standard septic system with specifications per the designing engineer that provide adequate service. The septic system will not have significant environmental effects because the systems will be designed to meet all specifications of onsite wastewater treatment systems (OWTS) under the County's Local Agency Management Program (LAMP) as approved by the Regional Water Quality Control Board in February of 2018.

The project would not require or result in the construction of new stormwater drainage facilities or expansion of existing facilities, the construction of which could cause significant environmental effects. Storm water runoff will be managed onsite. Runoff from Multi-Use Building will be captured with gutters at the roofline and directed into infiltration trenches/french drains that will allow for a natural percolation of storm water. The access roads and parking areas will be surfaced with gravel to minimize sediment laden sheet flow. The roads that have inboard ditches will have ditch relief culverts that are installed with such frequency as to avoid significant inputs into any stream (See Hydrology Water Quality, 4.10).

The project's increased electric power supply will be met with an onsite alternative energy system. No overhead or underground grid power is onsite; no overhead or underground grid power is planned. See Sections 2.7 and 4.6.

b) Less than Significant Impact. The project will have sufficient water supplies available to serve the project and reasonably foreseeable future development during normal, dry and multiple dry years. The project has a 200 foot deep well that will be the primary water supply for irrigation. When tested, the well produced a 28 gal/min draw (Appendix J); the well can produce up to 40,320 gallons of water per day. The project estimates that the water use will be sustainable for Phase I-IV from the well, and with the addition of the 2.2 million gallon pond and 1 million gallon catchment tank, will be sustainable even in drought or multiple drought years. See section 2.11. for water use and sustainability analysis.

c) No Impact. The project will not result in a determination by the wastewater treatment provider which serves or may serve the project that it has adequate capacity to serve the project's projected demand in addition to the provider's existing commitments. The site is rural and no connection to a water system or wastewater treatment facility is currently possible. Wastewater will be treated with a County DEH approved OWTS.

d, **e**) Less Than Significant Impact. The project will comply with federal, state, and local management and reduction statutes and regulations related to solid waste; it will not generate solid waste in excess of standards or otherwise impair the attainment of solid waste reduction goals. The project will recycle, via weekly drop off at Recology Eel River, all recyclable materials including cardboard/paper packaging, rinsed plastic pesticide and nutrient containers, and glass and aluminum. Employee food waste will be diverted to the composting area. There will be an initial one-time aggregate of project construction and set-up associated solid waste (plastic packaging, ties, scraps from irrigation tubing, etc.). This type of waste is typical of a project initial setup and does not contribute excessively to the amount of waste produced.

Apart from this, the project expects that 80% of average operational waste will be diverted to compost or recycle. The waste produced by the project will be appropriate for any environment with employees. The waste, vis Recology, will go to one of several permitted landfills (Dry Creek near Medford, Oregon and Potrero Hills facility in Solano County, CA) with sufficient capacity. The Dry Creek landfill, according to the Humboldt County General Plan, could operate at its current level for another 75 to 100 years. This project is agricultural and will not contribute a significant amount of solid waste in excess of standards.

Cumulative Impacts

The area is used for agriculture and ranching; wells and septic systems are a typical and permitted source of water and wastewater disposal for these rural unincorporated Humboldt County. Composting of green waste is a beneficial use that will reduce unnecessary inputs into the landfill system. This project, after the initial start, will contribute waste on a weekly schedule (drop off at Recology) and will not contribute to a potentially cumulatively and significant over taxation of any transfer station.

4.20 WILDFIRE

Issues and Supporting Information If located in or near state responsibility areas or lands of	Potentially Significant Impact	Less Than Significant with Mitigation Incorporated	Less Than Significant Impact	No Impact
would the project:	classified as very	lingii line hazard se	eventy zones,	
a) Substantially impair an adopted emergency response plan or emergency evacuation plan?				X
b) Due to slope, prevailing winds, and other factors, exacerbate wildfire risks, and thereby expose project occupants to, pollutant concentrations from a wildfire or the uncontrolled spread of a wildfire?			X	
c) Require the installation or maintenance of associated infrastructure (such as roads, fuel breaks, emergency water sources, power lines or other utilities) that may exacerbate fire risk or that may result in temporary or ongoing impacts to the environment?			X	
d) Expose people or structures to significant risks, including downslope or downstream flooding or landslides, as a result of runoff, post-fire slope instability, or drainage changes?			X	

Regulatory Setting

Federal

United States Department of Agriculture, Forest Service (USDA FS)

• Wildfire Hazard Potential (WHP)

The WHP map developed by the USDA FS, is a spatial representation of wildfire risk, based on fire simulation results as well as fuels and vegetation data and historical fire locations. The tool is meant to help clarify where wildfires are likely to occur and how intense they may be.

State

CalFire

• State Responsibility Area (SRA)

These are lands where the state has financial responsibility for wildland fire protection.

• Fire Hazard Severity Zones (FHSZ)

These zones are mapped as a tool for implementing fire safe construction and building codes, triggering real estate disclosures, informing and influencing property development, and implementing regional and state development requirements. The maps are composed by layering known hazards

including, but not limited to vegetation, topography, weather, likelihood, and the potential for crown fires and ember production.

• Fire and Resource Assessment Program (FRAP)

Fire Probability for Carbon Accounting mapping tool - Based on climate data and fire history, FRAP provides a spatial analysis of fire probability.

California Building Code

Ch. 7A

Established in 2008, the Chapter 7A creates fire safe building codes for new construction in the Wildland-Urban Interface (WUI) areas. These codes mandate that new construction have, among other things, fire resistant roofing, siding, decking materials, and specific vent specifications. State Responsibility Areas (SRAs) require adherence to Ch.7A, WUI, building standards.

Local

Humboldt County General Plan, 2017

(Part 4, Chapter 14. Safety Element)

- S-P17. Joint Planning and Implementation. The county shall plan collaboratively with local fire agencies and companies, CAL FIRE, and federal fire organizations on countywide fire prevention and response strategies. Implementation shall be coordinated to maximize efficiency and ensure efforts are complimentary.
- S-P18. Subdivision Design in High and Very High Fire Hazard Zones. Subdivisions within State Responsibility Area (SRA) high and very high fire severity classification areas shall explicitly consider designs and layout to reduce wildfire hazards and improve defensibility; for example, through clustering of lots in defensible areas, irrigated green belts, water storage, perimeter roads, roadway layout and design, slope development constraints, fuel modification plans, and vegetation setbacks.
- S-P19. Conformance with State Responsibility Areas (SRA) Fire Safe Regulations. Development shall conform to Humboldt County SRA Fire Safe Regulations SRA requirements

Existing Conditions

The project area is in a State Responsibility Area (SRA) and has a mapped Fire Hazard Severity (FHS) level of 'High.' SRAs are areas for which the state of California is financially responsible in the event of a wildfire. CalFire is the state agency that responds to fires in the project area. The Bridgeville Fire Protection District boundary lies on the north of the proposed project area with the Alderpoint Volunteer Fire Company Response Area covering the majority of the project area.

Analysis of Potential Impacts

The project proposes to expand an existing cannabis operation (outdoor 16,800 sq. ft garden and propagation greenhouse) to include four (4) new propagation greenhouses, a 7,200 sq. ft. steel Multi-Use Building, a 1 million gallon rainwater catchment tank, an alternative energy system, and plant an additional six (6) acres of inground cannabis (three (3) acres full sun and three (3) acres light deprivation). These proposed components (with the exception of the Multi-Use Building) will be set in open grasslands on low slopes. The Multi-Use Building will be an all steel building accessory building that has one side (east) within 100-feet of the forest and the other side (W) open to the grasslands. The grasslands

constitute a low risk fire "fuel" source and the project areas are themselves, not historically impacted by fires.

SRA regulations require that new buildings meet the most current version of the California Building Code Chapter 7A (CalFire, Humboldt -Del Norte Unit, 2018). Chapter 7A describes fire prevention requirements for siding, roofing, and exterior vents among other things. The structures themselves will be generally flame resistant: the propagation greenhouses will have a polyethylene sheeting with wooden and metal framing. The Multi-Use Building will be steel and will meet all Ch.7a Building Standards for Wildland Urban Interface (WUI) areas. The electrical wiring will be done to code and performed by a licensed electrician.

The project has planned for emergency water storge (2.5k of designate fire water) and has identified an emergency vehicle turnaround area (See Site Plans, Appendix A). As a category 4 equivalent road, project access, with appropriate gate widening, provides adequate emergency vehicle access.

The fire hazard severity level FHS level is developed with an accuracy of around 200 acres (CalFire, 2007) and is therefore specific to larger areas and not specific sites. Another metric for analysis of wildfire is the Federal, USDA Forest Service, measure of wildfire hazards. Created at a resolution of 270 meters and more representative of a specific area's fire hazard level, the USDA FS reports the immediate project area as a primarily Low Hazard area (Figure 24; USDA FS, 2018). The CalFire, Fire Probability map reflects the generally low incidents of fire with an annual Probability of Fire of <25% (Figure 25). Taken together, these analyses provide a picture of a less than significant fire threat in the immediate project area.

Operationally, the project will use gas powered generators during the first project phases, and use a gasoline powered pesticide (sulfur) fogger maintenance equipment (string trimmer, lawn mower) for the life of the project. In order to enhance fire hazard awareness and limit the risk of fire from operational activities, the project has incorporated procedural safety measures into the Cultivation and Operations Plan (on file with Humboldt County). The project is also subject to OSHA standards (Standard 1910– applies to employers with 10 or more employees) that requires the development of a written Fire Prevention Plan.

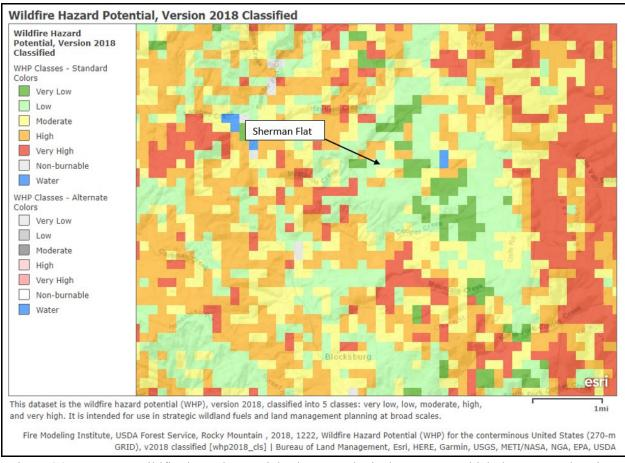


Figure 24. USDA FS wildfire hazard potential; Sherman Flat is the areas on which the proposed project improvements will occur.

	Fire Prob for Carbon Ac					
] Introducti	ion	+				
2 Project Se	lection		Bridgeville	Le 1		Sx River
Project S	ummary		Hunnon	36		Forest
ANNUAL PROBABILITY OF	Fire 2026-2050	18 0	1812 (Introl I
No Data	0 acres	at the second second				
< 0.25%	29,111 acres	the War	rest of the Part			Carl I
0.25 - 0.29%	576 acres	tor the	A COLORISME	met		
0.29 - 0.33%	0 acres	The state of the s			- 12/2 17	Contraction of the
0.33 - 0.40%	0 acres	18 25 69 13	and the second			101
0.40 - 0.50%	0 acres	the state of the	COLUMN TO A		2 📰	
0.50 - 0.67%	0 acres 0 acres	A STATE OF THE STATE OF	SIP			
>1.00%	0 acres	A STANDAR	alson Co	No. of the local division of the local divis		
OTAL:	29,687 acres	Weott		han	()	
		C-LSP MAR	DAR			18957
AEAN:	0.15%		0			Carl Street
INIMUM:	0.06%	101	3.	State L		2 11
AXIMUM:	0.27%		al a		Eligenting	
STANDARD DEVIATION:	0.05%		Rd		1 percent	201/6
		Myers Flat	A CARE A CARE	7 - 1 - 2 - 2 - 2 - 2 - 2 - 2 - 2 - 2 - 2	2. 1	

Figure 25. CalFire Fire Probability Map

Discussion of Significance

a) No Impact. Humboldt County has a county wide Emergency Operations Plan (2015) as well as a Humboldt County Community Wildfire Protection Plan (CCWPP) (2019) and a "mini CCWPP" specifically for the Mad-Van Duzen Planning Unit in which the project area is located. For all emergencies, these plans encourage people working and living in the area to sign up for the county's mass notification system, Humboldt Alerts. It also encourages people to have a plan and evacuate early. The project will sign up for the Humboldt Alerts system. When large numbers of employees are on site, employee evacuation would be efficiently managed with the vanpool van. For residents and employees in the project area, Alderpoint Road is the primary evacuation route in case of an emergency. The project facilities are located approximately 3.2 miles off of Alderpoint Road will remain an open and unimpeded route for daily traffic and in case of emergency evacuations. The project will not impair implementation of an adopted emergency response plan or emergency evacuation plan.

b) Less than Significant Impact. The project area is not in a Very High Fire Hazard Severity area. The addition of six (6) acres of outdoor, inground cultivation of an irrigated crop, four (4) seasonal use propagation greenhouses, two (2) fire resistant structures (build to CA building code Ch.7A standards) and a professionally installed alternative energy system on a low slope topographic bench in an open grassland, will not significantly exacerbate wildfire risks, and thereby expose project occupants to, pollutant concentrations from a wildfire or the uncontrolled spread of a wildfire or change the hazard rating of the area.

c) Less than Significant Impact. The project will not require the installation or maintenance of associated infrastructure (such as roads, fuel breaks, emergency water sources, power lines, or other utilities) that may exacerbate fire risk or that may result in temporary or ongoing impacts to the environment. The access roads and the parking areas are existing project features that provide improved emergency vehicle access to the site. The project will be adding gravel (spark reduction strategy) to the project access roads and parking areas. This will be a hazard reduction as the road is currently used by vehicles to access ranging cattle and as the primary access road for the existing cultivation on the project. The Multi-Use Building is a rebuild (planned fire resistant construction) of a burned down barn and not a new development. All development will meet California Building Code regulations that describe fire safety (Ch. 7a). The construction will be short term and will not constitute a significant fire risk as equipment will onsite for a short duration and travel over rocked roads. Construction equipment will be kept in fire safe condition (no dragging of equipment or towing chains, and will have adequate tire pressure (CalFire, 2019). The project features are located in open grassland and no clearing or fire breaks are necessary.

d) Less Than Significant Impact. The project will not expose people or structures to significant risks, including downslope or downstream flooding or landslides, as a result of runoff, post-fire slope instability, or drainage changes. Because the project is located on relatively level land and observes all state and local setbacks to water features, the post-fire impact on people or structures surrounding the parcel is less than significant as the residual physical materials and environment post-fire would remain localized.

Cumulative Impacts

The area is not in a Very High Fire Hazard Severity area. CAL FIRE describes the basic fire hazard elements: vegetation, topography, weather, crown fire potential, ember production, and likelihood. The area has minimal vegetation to act as "fuel." The proposed project area and the existing project garden is on a low slope bench and is low risk topography. As mostly open space, there is limited crown fire potential. Also, the likelihood, based on the FRAP fire prioritization tool (CalFire) and available fire history (Hum Web GIS) is low (<25%). The risk to employees in the area is not significant; nor is the risk of the project development a significant risk to the environment. Because the project will have an employee present at all times that the generators run and because the roads will be graveled, the presence of more vehicles and activity in the area will not pose a cumulatively significant threat of fire to the area.

4.21 MANDATORY FINDINGS OF SIGNIFICANCE

	Issues and Supporting Information	Potentially Significant Impact	Less Than Significant with Mitigation Incorporated	Less Than Significant Impact	No Impact
a)	Does the project have the potential to degrade the quality of the environment, substantially reduce the habitat of a fish or wildlife species, cause a fish or wildlife population to drop below self-sustaining levels, threaten to eliminate a plant or animal community, reduce the number or restrict the range of a rare or endangered plant or animal, or eliminate important examples of the major periods of California history or prehistory?		X		
b)	Does the project have impacts that are individually limited, but cumulatively considerable? ("Cumulatively considerable" means that the incremental effects of a project are considerable when viewed in connection with the effects of past projects, the effects of other current projects, and the effects of probable future projects.)			X	
c)	Does the project have environmental effects which will cause substantial adverse effects on human beings, either directly or indirectly?			X	

Discussion of Significance

a) Environmental Impacts – plant/animal species

Potential impacts identified by this project are identified in the Biological Resources, Cultural Resources, Tribal Cultural Resources, and Transportation sections of this document. In all other sections: Aesthetics, Agricultural and Forestry, Air Quality, Geology and Soils, Greenhouse Gas Emissions, Hazards and Hazardous Materials, Hydrology and Water Quality, Noise, Population and Housing, Public Services, Recreation, Transportation, and Utilities, and Wildfire, the project was determined to have no potential to significantly degrade the quality of the environment, substantially reduce the habitat of a fish or wildlife species, cause a fish or wildlife population to drop below self-sustaining levels, threaten to eliminate a plant or animal community, reduce the number or restrict the range of a rare or endangered plant or animal, or eliminate important examples of the major periods of California history or prehistory.

In the Biological Resources, Cultural Resources, Tribal Cultural Resources, and Transportation sections, several potentially significant impacts are identified. These impacts are reduced to **Less Than Significant** with Mitigation Incorporated. The potentially significant impacts and mitigations are discussed in the text below.

Biological Resources

The analysis contained in the Biological Resources section of this document concludes that the project does have the potential to degrade the quality of the environment, substantially reduce the habitat of a wildlife species, to threaten to eliminate a plant or reduce the number or restrict the range of a rare or endangered plant or animal.

The Biological Resources analysis demonstrates that several sensitive species, while not directly impacted by the project itself, are present in the vicinity of the project. In order to reduce the potentially significant impact to the species and/or sensitive habitats in the vicinity, the project will incorporate mitigations. To protect the western pond turtle, **Mitigation Measure-Bio 1, 2, 3, and 4** are incorporated. These mitigations encompass standard preconstruction surveys (Bio 1 and 2) as well as expanded protections for potential road mortality (Bio 4) and human disturbance (Bio 3).

As described in the Biological Resources section of this document, there are many other species that may be present in the project area at specific times of year. To protect these species, this project has included standardized preconstruction surveys. The project will perform standard preconstruction surveys for all migratory birds as described in **Mitigation Measure Bio- 5**; surveys for western bumble bee have been accomplished (Revised Biological Report, Appendix B). Inclusion of these standardized preconstructions surveys with a clear mandate for follow up by CDFW in case of a positive animal, nest finds reduces the potentially significant risk of the project construction on sensitive species in the area.

A special status plant, *Navarretia leucocephala ssp. bakeri*, and sensitive plant community, *Lasthenia glaberrima* Herbaceous Alliance, is located in the southern depressional wetland adjacent to the project area. To protect these species, the project incorporates an additional 50-feet of setback to the statutory setback of 100-feet. Mitigation Measure – Bio 6 provides a total setback area of 150-feet. This setback, to be verified by Humboldt County Planning and Building Department, Cannabis Services Division, will ensure that special status plant, *Navarretia leucocephala ssp. bakeri*, and sensitive plant community, *Lasthenia glaberrima* Herbaceous Alliance, are adequately protected from potential project impacts. Direct impacts to *Danthonia californica* prairie will be offset by replanting as outlined in Mitigation Measure – Bio 7.

Mitigation Measures -Bio 3 and **Bio 6** will also add additional protections to the wetland itself; Mitigation Measure – Bio 3 adds an explicit no-entry description to the sensitive buffer area, Bio 6 adds extra buffer area.

See all seven (7) Biological Mitigations below.

<u>Mitigation Measure- Biological 1:</u> If construction takes place during the nesting season for *western pond turtles* preconstruction surveys by a qualified biologist will be conducted. If turtles are found in the construction area, they will be left in place (not handled) and construction activities will stop in the vicinity of the turtle until it leaves the area. If nests are found, a 200-foot no-work buffer will be established. Often CDFW considers specific local factors when making buffer size decisions and will be consulted if nests are found. Nest buffers will remain in place until turtles have hatched and left the nest. If work takes place outside of the nesting season, no surveys are necessary.

<u>Mitigation Measure- Biological 2:</u> As an additional protection for **western pond turtles**, if the construction takes place during nesting season, the qualified biologist onsite will provide a short onsite training to construction employees that will be working in the area and may encounter turtles after the preconstruction survey. The training will be successful if after the training, the employees will be able to (1) identify by sight, a Western Pond Turtle, (2) know the appropriate activity buffer to provide the turtle, and (3) know when to resume construction work in the area where the turtle was found.

<u>Mitigation Measure- Biological 3</u>: The project will install permanent, all-season signs that describe wetland and pond setback areas as an **Environmentally Sensitive Area (ESA)**. Signs will have a clear mandate for 'no entry.' Because the proposed six (6) acres of cultivation area will be fenced, the west side of the wetlands and pond will not be directly exposed to intrusion by humans. The east side of the pond and wetlands faces the proposed Multi-Use Building, a future construction site and hub of project activity; the eastern side of the wetland/pond is therefore more likely to see increased human and vehicle intrusion. On this eastern side, the project will install a minimum of six (6) signs that demarcate the riparian area setbacks. The signs will be installed prior to construction at which point they will be flagged to ensure that they are seen by construction crews. Signs will be placed along road borders and/or wetland setback boundaries in such a way that the potential for wetland damage is prevented. Alternatively, the project can choose to install split rail fencing (or an equivalent natural material barrier) in 6 to 10-foot lengths to deter human intrusion into the sensitive area. Sign or fence length locations will be identified by a qualified biologist prior to project construction. The qualified biologist will have the authority to require additional signs.

<u>Mitigation Measure- Biological 4:</u> To ensure that **western pond turtles** are not adversely impacted by vehicle traffic, the project will enforce a 10mph speed limit on the unnamed project access road. Before construction begins, the project will post at least two (2) 10mph speed limit signs: once to inform eastbound drivers entering the access road from Alderpoint Rd. and once to inform westbound drivers leaving the Multi-Use Building and returning to the Alderpoint Rd. intersection. The speed limit signs will be posted at a height of five (5) feet above the ground and clearly visible to oncoming traffic. The project speed limit will be enforced by the project proponents as dust reduction is critical for cannabis plant health. Humboldt County Planning and Building, Cannabis Services Division will ensure that the speed limits have been posted as described.

<u>Mitigation Measure- Biological 5</u>: To mitigate for potential impacts to **migratory birds**, 3 consecutive preconstruction surveys for these species should take place no more the one week prior the planting (and associated mowing and other disturbances) and construction planned for Phase I of the project. The survey area will include the six (6) acres where cultivation is proposed on Sherman Flat and the footprint of the propagation greenhouses, proposed rainwater catchment tank and pond locations, and burned down barn (Multi-Use Building). The footprint of the disturbance areas and a 300-foot buffer will be surveyed. Should any nests be found, a 100-foot no-work buffer around the nest will be established and CDFW will be consulted for additional going forward, such as buffer modifications or the delaying of work until nestlings have fledged. Alternatively, if ground disturbance begins in August (or later in the season), these species will have completed breeding for the season and no surveys are necessary.

<u>Mitigation Measure- Biological 6:</u> To ensure that the sensitive species found in the seasonal depressional wetland in the southeast portion of the Study Area, *Lasthenia glaberrima* Herbaceous Alliance, and *Navarretia leucocephala ssp. bakeri*, are adequately protected, an additional 50-feet of riparian setback is to be added to the standard 100-foot setback (SWRCB, 2019) around the seasonal depressional wetland in the southeast portion of the Study Area (Figure 12). This buffer increase is recommended as a site specific mitigation to better protect the documented sensitive natural community and special status plant species from potential project impacts.

<u>Mitigation Measure- Biological 7</u>: To ensure that impacts to *Danthonia californica* prairie are not significant or cumulatively significant, the project will implement a Sensitive Natural Community Mitigation and Monitoring Plan. This plan, found in Appendix O outlines the onsite location and procedures and success criteria that will result in the creation of 0.70 acres (30,492 square feet) of high-quality California oatgrass prairie (30% or greater relative cover of *Danthonia californica*) to mitigate for impacts to high quality California oatgrass prairie at a 1:1 ratio.

Cultural Resources & Tribal Cultural Resources

As described in the Cultural Resources section of this document (section 4.5), a cultural resource area was identified during project planning stages (Appendix F). The boundary of the Environmentally Sensitive Area (ESA) was identified, and the area protected with a no-development buffer. The conditions of the archeologist's ESA Action Plan are expressed in **Mitigation Measure- Cultural Resources 1.** The no-development buffer, incorporated into the project design, and the additional prohibitions in the ESA Action Plan will adequately protect the ESA. The site, hosting one already identified cultural resources, requires additional safeguards in case of accidental discoveries. **Mitigation Measure – Cultural Resources 2** establishes guidelines that will be presented to all employees (construction and project) that will be involved in breaking ground.

See details of the two (2) Cultural Resources Mitigations below.

<u>Mitigation Measure - Cultural Resources 1:</u> To ensure that the identified cultural resources are not adversely affected by the proposed project, the Archeology Report provides the following mitigation:

Avoidance of Cultural Resources

This Environmentally Sensitive Area (ESA) Action Plan provides guidance to ensure that Site 40-1 is not inadvertently affected by construction or cultivation activities. The ESA calls for no ground disturbing activities to occur within the limits of Site 40-1. No staging, equipment parking, or laydown of materials shall occur within the ESA. Within the ESA all vehicle traffic will be confined to within existing roadways.

The ESA shall consist of colored stakes placed every 30 feet along the perimeter of the recorded site limits to ensure that no ground disturbing activities associated with the project are allowed into this area without appropriate archaeological and Native American monitors. The ESA boundaries will allow traffic and equipment to move through the ESAs and will provide personnel with clearly defined limits where ground disturbance can take place. Ground disturbing construction activities, however, will be allowed to take place within an ESA only in the presence of archaeological and Native American monitors. The ESA

stakes will be erected as a first order of work and prior to any construction/cultivation activities under the direction of a qualified professional archaeologist.

<u>Mitigation Measure - Cultural Resources 2:</u> To ensure that accidentally discovered cultural resources or human remains are not adversely affected by the proposed project, all project employees that will be breaking ground (project construction, tilling, etc.) will be appraised of the accidental discovery protocols, described below. The project proponent will deliver the protocols as an oral presentation or in writing. All employees will acknowledge that they have heard/read the protocols by signing their names. The project proponent will deliver the signed document to the Humboldt County Planning and Building Department.

Unanticipated Discovery of Cultural Resources

If previously unidentified cultural resources are encountered during project implementation, avoid altering the materials and their stratigraphic context. A qualified professional archaeologist should be contacted to evaluate the situation. Project personnel should not collect cultural resources. Prehistoric resources include, but are not limited to, chert or obsidian flakes, projectile points, mortars, pestles, and dark friable soil containing shell and bone dietary debris, heat-affected rock, or human burials. Historic resources include stone or abode foundations or walls; structures and remains with square nails; and refuse deposits or bottle dumps, often located in old wells or privies.

Inadvertent Discovery of Human Remains

If human remains are discovered during project construction, work will stop at the discovery location, within 20 meters (66 feet), and any nearby area reasonably suspected to overlie adjacent to human remains (Public Resources Code, Section 7050.5). The Humboldt County coroner will be contacted to determine if the cause of death must be investigated. If the coroner determines that the remains are of Native American origin, it is necessary to comply with state laws relating to the disposition of Native American burials, which fall within the jurisdiction of the NAHC (Public Resources Code, Section 5097). The coroner will contact the NAHC. The descendants or most likely descendants of the deceased will be contacted, and work will not resume until they have made a recommendation to the landowner or the person responsible for the excavation work for means of treatment and disposition, with appropriate dignity, of the human remains and any associated grave goods, as provided in Public Resources Code, Section 5097.98.

Transportation

The Phase II/III increase from one to two (1-2) new acres of cultivation to a maximum of six (6) new acres of cultivation brings an increase in farm labor (from 6 to 20/25 employees) that would conflict with Humboldt County Proposed Resolution: *Vehicle Miles Traveled (VMT) Screening Criteria and Thresholds of Significance* (2020; PLN-2020-16529). This proposed resolution, addressing California Senate Bill 743 (SB743, 2013), would adopt the new metric for CEQA as Vehicle Miles Traveled (VMT) and establish screening criteria and thresholds for significance as applied to Humboldt County. The Transportation section (4.17) discusses existing metrics by which the project vehicle trips would not be significant (CA office of Planning and Research), but concedes that Humboldt County's draft resolution is the most relevant metric for analyzing new transportation impacts. The project, therefore, proposes to reduce potential transportation impacts by implementing a vanpool (**Mitigation Measure** –

Transportation 1). The vanpool will be effective when the total number of project employees reaches or exceeds eight (8); this number is described by the PLN-2020-16529 as meeting the screening requirements beyond which a cannabis project's transportation impacts would be considered significant.

See details of the one (1) Transportation Mitigation below.

<u>Mitigation Measure - Transportation 1</u>: Beginning in the second season of cultivation (Phase II), when the project intends to hire a number above eight (8) employees, the project will provide one or more passenger vans such that the daily number of employee -generated round trips is less than eight (8). The project proponent will provide to, the Humboldt County Planning and Building Department (HCPBD), Cannabis Services Division, by Dec 31st of the year, with evidence of van use (lease/purchase agreement, contract, or equivalent) beginning the second season of cultivation after permitting (Phase II) and annually until directed otherwise by the HCPBD.

b) Cumulatively Considerable Impacts

The project's individual impacts would not add appreciably to existing or foreseeable future significant cumulative impacts. In each section of this document, Aesthetics, Agricultural and Forest Resources, Air Quality, Biological Resources, Cultural Resources, Geology and Soils, Greenhouse Gas Emissions, Hazards and Hazardous Materials, Hydrology and Water Quality, Noise, Population and Housing, Public Services, Recreation, Transportation, Tribal Cultural Resources, Utilities, and Wildfire, cumulative impacts are evaluated. Due to the large size of the parcel and the localized impacts of the project, the project is determined to have **Less Than Significant** cumulatively considerable impacts.

c) Substantial Adverse Effects on Humans

The project's proposed changes to the environment and effects on humans are analyzed throughout this document in the following sections: Aesthetics, Agricultural and Forest Resources, Air Quality, Biological Resources, Cultural Resources, Geology and Soils, Greenhouse Gas Emissions, Hazards and Hazardous Materials, Hydrology and Water Quality, Noise, Population and Housing, Public Services, Recreation, Transportation, Tribal Cultural Resources, Utilities, And Wildfire. In each section, the analysis concludes that project changes will not result in substantial adverse effect on humans. Therefore, potential project impacts to humans would be **Less Than Significant**.

5. Mitigation Monitoring and Reporting Program

The Initial Study / Mitigated Negative Declaration (IS/MND) for Blocksburg Family Farms, LLC has evaluated the potential environmental impacts associated with the expansion of cannabis cultivation and activities on Humboldt County APN 217-471-001. As a result of this evaluation, ten (10) mitigation measures were identified that, if carried out as planned, will reduce potential environmental impacts from potentially significant to less than significant levels.

State Assembly Bill AB 3180 was enacted by the California State Legislature in 1988 to provide a mechanism to ensure that mitigation measures adopted through the CEQA process are implemented in a timely manner and in accordance with the terms of project approval.)s are required to adopt a monitoring or reporting program designed to ensure compliance during project implementation.

To ensure that these mitigation measures are implemented as approved and in a timely manner, a Mitigation Monitoring and Reporting Program (MMRP) has been developed. Compliance with the MMRP was legislated with California Assembly Bill 3180 in 1988 and is represented in CEQA section 21081.6. The MMRP is meant to provide a concise and organized method for the lead agency, other public agencies, and the community to determine compliance. The MMRP also, importantly, serves as a valuable tool for the project proponent as they work to fulfill their obligations to the community and the environment.

Mitigation Measure	This column provides the text of the mitigation measure
Timing	This column identifies the time frame in which the mitigation will be implemented
Responsible for Implementation	This column identifies the person or person's that will carry out the mitigation.
Responsible for Verification	This column identifies the entity that assumes the overall responsibility for confirming compliance with each specific mitigation.
Form of Verification	This column identifies the method in which compliance with the mitigation will be communicated to the responsible party.
Verification	This column is to be dated and signed by the person/s identified at 'Responsible for Verification' to indicate that the requirements of the mitigation measure have been met.

In the MMRP below, the following components are identified:

Mitigation Monitoring and Reporting Program (MMRP) for Blocksburg Family Farms, LLC					
Mitigation Measure	Timing	Implementation	Verification	Form of Verification	Verified
Biological Resources – Western Pond Turtle		•			
Biological 1: If construction takes place during the nesting season for Western Pond	Before Construction	Qualified Biologist	Humboldt County	Qualified Biologist	
<i>Turtles</i> preconstruction surveys by a qualified biologist will be conducted. If turtles are			Planning and Building	will prepare	
found in the construction area, they will be left in place (not handled) and construction	1 time -if during nesting		Department	Preconstruction	
activities will stop in the vicinity of the turtle until it leaves the area. If nests are found, a	season (typically March to			Survey Report	
200-foot no-work buffer will be established. Often CDFW considers specific local factors	August)		In consultation with		
when making buffer size decisions and will be consulted if nests are found. Nest buffers			CDFW		
will remain in place until turtles have hatched and left the nest. If work takes place	0 times – if outside of				
outside of the nesting season, no surveys are necessary.	nesting season				
Biological 2: As an additional protection for western pond turtles, if the construction	Before Construction	Qualified Biologist	Humboldt County	Qualified Biologist	
takes place during nesting season, the qualified biologist onsite will provide a short		-	Planning and Building	will prepare	
onsite training to construction employees that will be working in the area and may	1 time -if during nesting		Department	Preconstruction	
encounter turtles after the preconstruction survey. The training will be successful if	season (typically March to			Survey Report	
after the training, the employees will be able to (1) identify by sight, a Western Pond	August)		In consultation with		
Turtle, (2) know the appropriate activity buffer to provide the turtle, and (3) know	0 times – if outside of		CDFW		
when to resume construction work in the area where the turtle was found.	nesting season				
Biological 3: The project will install permanent, all-season signs that describe wetland	Before Construction	Qualified Biologist	Humboldt County	Qualified Biologist	
and pond setback areas as an Environmentally Sensitive Area (ESA). Signs will have a		Project Proponent/	Planning and Building	will prepare	
clear mandate for 'no entry.' Because the proposed six (6) acres of cultivation area will		Project Proponent's	Department	Preconstruction	
be fenced, the west side of the wetlands and pond will not be directly exposed to		Manger or Designee		Survey Report	
intrusion by humans. The east side of the pond and wetlands faces the proposed Multi-		with direction from		, ,	
Use Building, a future construction site and hub of project activity; the eastern side of		qualified biologist			
the wetland/pond is therefore more likely to see increased human and vehicle					
intrusion. On this eastern side, the project will install a minimum of six (6) signs that					
demarcate the riparian area setbacks. The signs will be installed prior to construction at					
which point they will be flagged to ensure that they are seen by construction crews.					
Signs will be placed along road borders and/or wetland setback boundaries in such a					
way that the potential for wetland damage is prevented. Alternatively, the project can					
choose to install split rail fencing (or an equivalent natural material barrier) in 6 to 10-					
foot lengths to deter human intrusion into the sensitive area. Sign or fence length					
locations will be identified by a qualified biologist prior to project construction. The					
qualified biologist will have the authority to require additional signs.					
· · · · ·					
Biological 4: To ensure that western pond turtles are not adversely impacted by	Before Construction	Project Proponent/	Humboldt County	Evidence of sign	
vehicle traffic, the project will enforce a 10mph speed limit on the unnamed project	& ongoing	Project Proponent's	Planning and Building	installation (photos)	
access road. Before construction begins, the project will post at least two (2) 10mph		Manger or Designee	Department	will be presented to	
speed limit signs: once to inform eastbound drivers entering the access road from				the Humboldt County	
Alderpoint Rd. and once to inform westbound drivers leaving the Multi-Use Building				Planning and Building	
and returning to the Alderpoint Rd. intersection. The speed limit signs will be posted				Department.	
at a height of five (5) feet above the ground and clearly visible to oncoming traffic.					
The project speed limit will be enforced by the project proponents as dust reduction				County will observe	
s critical for cannabis plant health. Humboldt County Planning and Building, Cannabis				vehicle speeds during	
Services Division will ensure that the speed limits have been posted as described.				site visits.	
Biological Resources - Migratory Birds					
Biological 5: To mitigate for potential impacts to migratory birds, 3 consecutive	Before Construction	Qualified Biologist	Humboldt County	Qualified Biologist	
preconstruction surveys for these species should take place no more the one week prior			Planning and Building	will prepare	
he planting (and associated mowing and other disturbances) and construction planned			Department in	Preconstruction	
for Phase I of the project. The survey area will include the six (6) acres where cultivation			consultation with CDFW	Survey Report	

Initial Study, Blocksburg Family Farms, LLC.

Humboldt County APN: 217-471-001

PLN-12265-CUP

Mitigation Monitoring and Reporting Program (MMRP) for Blocksburg Family Farms, LLC

Mitigation Measure	Timing	Responsible for Implementation	Responsible for Verification	Form of Verification	Verified
Biological Resources – Migratory Birds Continued					
Is proposed on Sherman Flat and the footprint of the propagation greenhouses, proposed rainwater catchment tank and pond locations and burned down barn (Multi-Use Building). The footprint of the disturbance areas and a 300-foot buffer will be surveyed. Should any nests be found, a 100-foot no-work buffer around the nest will be established and CDFW will be consulted for additional going forward, such as buffer modifications or the delaying of work until nestlings have fledged. Alternatively, if ground disturbance begins in August (or later in the season), these species will have completed breeding for the season and no surveys are necessary					
Biological Resources – Sensitive Botanical Species <u>Biological 6:</u> To ensure that the sensitive species found in the seasonal depressional wetland in the southeast portion of the Study Area, <i>Lasthenia glaberrima</i> Herbaceous Alliance, and <i>Navarretia leucocephala ssp. bakeri</i> , are adequately protected, an additional 50-feet of riparian setback is to be added to the standard 100-foot setback (SWRCB, 2019) around the seasonal depressional wetland in the southeast portion of the Study Area (Figure 12). This buffer increase is recommended as a site specific mitigation to better protect the documented sensitive natural community and special status plant species from potential project impacts.	Before Construction	Qualified Biologist or a person under the direction of a qualified biologist.	Humboldt County Planning and Building Department	Qualified Biologist will provide a Compliance Report.	
<u>Mitigation Measure- Biological 7:</u> To ensure that impacts to <i>Danthonia californica</i> prairie are not significant or cumulatively significant, the project will implement a Sensitive Natural Community Mitigation and Monitoring Plan. This plan, found in Appendix O_ outlines the onsite location and procedures and success criteria that will result in the creation of 0.70 acres (30,492 square feet) of high-quality California oatgrass prairie (30% or greater relative cover of <i>Danthonia californica</i>) to mitigate for impacts to high quality California oatgrass prairie at a 1:1 ratio.	Begin 1 st fall after project approval. See Appendix O section 3.3 Work Plan for details.	Qualified Biologist	Humboldt County Planning and Building Department	Qualified Biologist will provide 4 Reports: 1 initial Installation Report followed by once annual (by Dec 31 st) Monitoring Reports.	
Cultural Resources					
Cultural Resources 1: To ensure that the identified cultural resources are not adversely affected by the proposed project, the Archeology Report provides the following mitigation: Avoidance of Cultural Resources This Environmentally Sensitive Area (ESA) Action Plan provides guidance to ensure that Site 40-1 is not inadvertently affected by construction or cultivation activities. The ESA calls for no ground disturbing activities to occur within the limits of Site 40-1. No staging, equipment parking, or laydown of materials shall occur within the ESA. Within the ESA all vehicle traffic will be confined to within existing roadways.	Before Construction	A qualified professional archaeologist or a person under the direction of a qualified professional archaeologist.	Humboldt County Planning and Building Department	The Qualified Archeologist will prepare a Compliance Report.	
The ESA shall consist of colored stakes placed every 30 feet along the perimeter of the recorded site limits to ensure that no ground disturbing activities associated with the project are allowed into this area without appropriate archaeological and Native American monitors. The ESA boundaries will allow traffic and equipment to move through the ESAs and will provide personnel with clearly defined limits where ground disturbance can take place. Ground disturbing construction activities, however, will be allowed to take place within an ESA only in the presence of archaeological and Native American monitors. The ESA stakes will be erected as a first order of work and prior to any construction/cultivation activities under the direction of a qualified professional archaeologist.					

Mitigation Monitoring and Reporting Program (MMRP) for Blocksburg Family Farm	s, LLC	
---	--------	--

Mitigation Measure	Timing	Responsible for Implementation	Responsible for Verification	Form of Verification	Verified
Cultural Resources - Continued	-	-			
<u>Cultural Resources 2:</u> To ensure that accidentally discovered cultural resources or human remains are not adversely affected by the proposed project, all project employees that will be breaking ground (project construction, tilling, etc.) will be appraised of the accidental discovery protocols, described below. The project proponent will deliver the protocols as an oral presentation or in writing. All employees will acknowledge that they have heard/read the protocols by signing their names. The project proponent will deliver the signed document to the Humboldt County Planning and Building Department. If previously unidentified cultural resources are encountered during project implementation, avoid altering the materials and their stratigraphic context. A qualified professional archaeologist should be contacted to evaluate the situation. Project personnel should not collect cultural resources. Prehistoric resources include, but are not limited to, chert or obsidian flakes, projectile points, mortars, pestles, and dark friable soil containing shell and bone dietary debris, heat- affected rock, or human burials. Historic resources include stone or abode foundations or walls; structures and remains with square nails; and refuse deposits or bottle dumps, often located in old wells or privies.	Before Construction	Project Proponent	Humboldt County Planning and Building Department	The project proponent/ project proponent's designee will deliver the signed inadvertent discovery protocols document to the Humboldt County Planning and Building Department	
Inadvertent Discovery of Human Remains If human remains are discovered during project construction, work will stop at the discovery location, within 20 meters (66 feet), and any nearby area reasonably suspected to overlie adjacent to human remains (Public Resources Code, Section 7050.5). The Humboldt County coroner will be contacted to determine if the cause of death must be investigated. If the coroner determines that the remains are of Native American origin, it is necessary to comply with state laws relating to the disposition of Native American burials, which fall within the jurisdiction of the NAHC (Public Resources Code, Section 5097). The coroner will contact the NAHC. The descendants or most likely descendants of the deceased will be contacted, and work will not resume until they have made a recommendation to the landowner or the person responsible for the excavation work for means of treatment and disposition, with appropriate dignity, of the human remains and any associated grave goods, as provided in Public Resources Code, Section 5097.98.					
Transportation <u>Transportation 1</u> : Beginning in the second season of cultivation (Phase II), when the project intends to hire a number above eight (8) employees, the project will provide one or more passenger vans such that the daily number of employee -generated round trips is less than eight (8). The project proponent will provide to, the Humboldt County Planning and Building Department (HCPBD), Cannabis Services Division, by Dec 31 st of the year, with evidence of van use (lease/purchase agreement, contract, or equivalent) beginning the second season of cultivation after permitting (Phase II) and annually until directed otherwise by the HCPBD.	At such time as the project employs eight (8) or more site based employees	Project proponent	Humboldt County Planning and Building Department	Evidence of van use (lease/ purchase agreement or equivalent). Annual verification until directed otherwise	

6. List of Document Preparers

Lead Agency

Humboldt County Planning and Building Department Cannabis Services Division 3015 H St. Eureka, CA 95501 Phone: (707) 445-754

- Cliff Johnson, Supervising Planner
- Desmond Johnston, Senior Planner
- Keenan Hilton, Planner II

IS/MND Preparation

Natural Resources Management Corporation (NRM) 1434 Third St. Eureka, CA 95501 Phone: (707) 707-269-1367

- Breeanna Kalson, Environmental Planner
- Prairie Moore, President, President & Environmental Services Director

Agencies

California Department of Fish and Wildlife (CDFW)

- Scott Bauer, Senior Environmental Scientist Supervisor
- Greg O'Connell, Environmental Scientist

North Coast Regional Water Quality and Control Board (NCRWQCB)

- Adona White, PE, Water Resource Control Engineer
- Connor Macintee, Environmental Scientist

Technical Documents

Mapping/Consulting Services

 Green Road Consulting Kaylie Saxon, Senior Environmental Planner

Energy System

Six Rivers Solar
 Norm Elrich, Mechanical Engineer

Biological Resources

• NRM

Michelle McKenzie, Wildlife Biologist Claire Brown, Botanist Jenell Jackson, Botanist Davin Peterson, Watershed & Road Specialist

Cultural Resources

- Alta Archeological Consulting
 Alex DeGeorgey, Registered Professional Archeologist
- Archeological Research and Supply Company Nick Angeloff, MA; Cydney Lanthier, BA, and technicians.

Geology and Soils/ Roads

- Lindberg Geological Consulting
 David Lindberg, Certified Engineering Geologist
- Omsberg & Preston
 Stephen Nesvold, Registered Professional Engineer
- Compost TeaLab

Grading and Erosion Control Plan

• A.M.Baird Engineering and Surveying, Inc Allan M. Baird, RCE

<u>Hydrology</u>

Bushnell Well Drilling
 Jacob Bushnell

7. REFERENCES

Acoustical Consultants Inc (ACI). n.d. Acoustic Primer. Available at https://www.aciacoustical.com

- Anderson, D. E., et. at. 2003. Technical Review of the Status of Northern Goshawks in the Western United States FINAL REPORT. Submitted to: The Raptor Research Foundation, Inc. and The Wildlife Society by The Joint Raptor Research Foundation, Inc., and The Wildlife Society Technical Committee on the Status of Northern Goshawks in the Western US.
- American Society for Civil Engineers (ASCE). 2014. Infrastructure Report Card for Humboldt County. Available at https://www.infrastructurereportcard.org
- Bay Area Air Quality Management District (BAAQMD). May 2017. CEQA Air Quality Guidelines. Available at www.baaqmd.gov
- Bock, C.E., V.A. Saab, T.D. Rich, and D.S. Dobkin. 1993. Effects of livestock grazing on Neotropical migratory landbirds in Western North America. In D.M. Finch and P.W. Stangel, eds., Status and Management of Neotropical Migratory Birds, U.S. Forest Service General Technical Report RM–229, p. 296–309.
- Boone, C.; Bond, C; Cross, A.; Jenkins, J. 2017. Sulfur General Fact Sheet: National Pesticide Information Center, Oregon State University Extension Services. Npic.orst.edu/ factsheets/sulfurgen.html.
- Bosakowski, T., R. Speiser, D. G. Smith, And L. J. Niles. 1993. Loss of Cooper's hawk nesting habitat to suburban development: inadequate protection for a state-endangered species. J. Raptor Res. 27:26-30.
- Boston University. 1999. Interference of Waves: Graphic. Boston University Physics Lecture Demos. Available at http://physics.bu.edu/~duffy/py105/WaveInterference.html. Accessed January 2020.
- Bureau of land Management (BLM). 2016. Best Management Practices for Fugitive Dust Control. Appendix P. Available at https://eplanning.blm.gov/epl- front-office/projects/nepa/58344/71852/ 78881/ Appendix_P_Best_Management_Practices_for_Fugitive_Dust_Control.pdf
- California Air Pollution Control Officers Association (CAPCOA). 2009. Health Risk Assessments for Proposed Land Use Projects. Available at http://www.capcoa.org/wp-content/uploads/ downloads /2010/05/CAPCOA_HRA_LU_Guidelines_8-6-09.pdf. Accessed August 2019.
- California Air Resources Board (CARB). 2018. Final Regulation Order Airborne Toxic Control Measure for Diesel Particulate Matter from Portable Engines Rated at 50 Horsepower And Greater.
- California Air Resources Board (CARB). 2019. 2000-2017 GHG Emissions Trends Report. Available at ww3.arb.ca.gov/cc/inventory/data/data.htm. Accessed August 28, 2019.

- California Building Energy Efficiency Standards. 2019. Title 24, Part 6. Available at https://ww2. energy.ca.gov/2018publications/CEC-400-2018-020/CEC-400-2018-020-CMF.pdf. Accessed August 2019.
- California Department of Conservation. 2000. Guidelines for Classification and Designation of Mineral Lands; CA Special Pub 51.
- California Department of Conservation. 2018. Division of Mines and Geology, Special Publication 42. Earthquake Fault Zones.
- California Department of Conservation. 2019. Earthquake Zones of Required Investigation [interactive map]. Available at https://maps.conservation.ca.gov/cgs/EQZApp/app/. Accessed April 2020.
- California Department of Fish and Wildlife (CDFW). 1997. Stream Inventory Report: McMahon S.
- California Department of Fish and Wildlife (CDFW). 2000. Life History: California Wildlife Habitat Relationships System California Interagency Wildlife Task Group.
- California Department of Fish and Wildlife (CDFW). 2018. A review of the potential impacts of cannabis cultivation on fish and wildlife resources. Habitat Conservation Planning Branch, Sacramento, CA.
- California Department of Fish and Wildlife (CDFW). 2018a. California Sensitive Natural Communities. https://www.wildlife.ca.gov/Data/VegCAMP/Natural-Communities. Accessed August 27, 2019.
- California Department of Fish and Wildlife (CDFW). 2019. California Natural Community Conservation Plans [map]. Available at www.wildlife.ca.gov/Conservation/Planning/NCCP.
- California Department of Forestry and Fire Protection (CAL FIRE). 2007. Fact Sheet: California's Fire Hazard Severity Zones. Accessed January 2020 from: www.sccgov.org.
- California Department of Forestry and Fire Protection (CAL FIRE). 2007a. Fact Sheet: Fire Hazard Severity Zone Model A Non-technical Primer. Available at www.sccgov.org/sites/dpd/ DocsForms/Documents/ FIreHazardZone NonTechnical Primer.pdf
- California Department Of Forestry And Fire Protection (Cal Fire). 2018. Re: Basic Project Review Input on All Development Projects; Ref: 7100.
- California Department of Forestry and Fire Protection (CAL FIRE). 2019. One Less Spark. Available at https://www.readyforwildfire.org/prevent-wildfire/vehicle-use/

California Department of Forestry and Fire Protection (CAL FIRE). 2020. Forest Practice Watershed

Mapper. Accessed from https://egis.fire.ca.gov/watershed_mapper

- California Department of Transportation (DOT). n.d. Functional Classifications. Available at www.dot. ny.gov/divisions/engineering /applications /traffic-data-viewer/tdv-definitions/Functional-Classifications.htm.
- California Department of Transportation (DOT). 2011. California Scenic Highway Mapping System. Available at www.dot.ca.gov/hq/Land Arch/16_livability/scenic_highways/. Accessed May 2020.
- California Department of Transportation (DOT). 2014. 2014 Traffic Volumes on The California State Highway System. Available at https://dot.ca.gov/programs/traffic-operations/census.
- California Department of Water Resources (DWR). nd. SGMA Data Viewer. Available at sgma.water.ca/gov/webgis. Accessed September 2019.
- California Employment Development Department. 2017. County Unemployment Rates, 2017 Annual Average [map]. Available at https://www.labormarketinfo.edd.ca.gov/file/Maps/County_ UR_2017BM2017.pdf. Accessed May 2019.
- California Geological Survey. 2018.; Map Sheet 52: Aggregate Sustainability in California. Available at https://www.conservation.ca.gov/cgs/Documents/MS_052_California_Aggregates_Map_20180 7.pdf.
- California Natural Diversity Database (CNDDB). 2020. Rare Find 5 [Internet]. California Department of Fish and Wildlife [Version 5.2.14].
- California Natural Diversity Database (CNDDB). 2020. Quick View tool. CNDDB BIOS. California Department of Fish and Wildlife.
- California Office of Planning and Research. 2018. CEQA and Climate Change Advisory (Discussion Draft). Available at http://opr.ca.gov/docs/20181228-discussion_Draft_Climate_Change Adivsory.pdf.
- California Office of Planning and Research. 2019. Technical Advisory on Evaluating Transportation Impacts in CEQA. Available at http://opr.ca.gov/docs/20190122-743_Technical_Advisory.pdf.
- Christensen-Dalsgaard, J. et. al. 2012. Specialization for underwear hearing by the tympanic middle ear of the turtle, *Trachemys scrita elegans*. The Royal B Society, V279:1739. Available at https://royalsocietypublishing.org/doi/full/10.1098/rspb.2012.0290. Accessed December 2020.
- Chiang, S. N., P. H. Bloom, A. M. Bartuszevige, and S. E. Thomas. 2012. Home range and habitat use of Cooper's Hawks in urban and natural areas. in C. A. Lepczyk and P. S. Warren (editors). Urban bird ecology and conservation. Studies in Avian Biology (no. 45), University of California Press, Berkeley, CA. Available at www.ucpress.edu/go/sab.

- Chinnici, Sal, HRC; D. Dill, SRNF; D. Bigger; D. Early and L. Diller GDRC. 2012. PowerPoint Presentation: Golden Eagle Surveys, Habitat Characteristics, and Nest Monitoring in Del Norte and Humboldt Counties, CA.
- Council on Environmental Quality. 2010. Draft NEPA Guidance on Consideration of the Effects of Climate Change and Greenhouse Gas Emissions. Available at https://ceq.doe.gov/docs/ceq-regulations-and-guidance/20100218-nepa-consideration-effects-ghg-draft-guidance.pdf. Accessed August 2019.
- Countess, Richard; et al. 2001, April. Methodology for Estimating Fugitive Windblown and Mechanically Resuspended Road Dust Emissions Applicable for Regional Air Quality Modeling. Accessed November 2019 from: www3.epa.gov/ttnchie1/conference/ei10/ fugdust/countess
- Cornell Lab. 2019. Northern Goshawk/Coopers Hawk. Available at www.allaboutbirds.org.
- Dark Sky International. 2011. Lighting Zone Standards. https://www.darksky.org/our-work/lighting/ public-policy/model-lighting-laws-policy/ recommended-lighting-zones/. Accessed March 18, 2019.
- DeGeorgey, A. Sept 11, 2017. Archeological Survey Report: Blocksburg Family Farms, Commercial Cannabis Cultivation Projects Blocksburg, Humboldt County, Ca APN 217-215-001Permit Application #12265. Alta Archaeological Consulting.
- DeGeorgey, A. January 30, 2019. Archeological Survey Report: Blocksburg Family Farms, Commercial Cannabis Cultivation Projects Blocksburg, Humboldt County, Ca APN 217-216-001 Permit Application #10815. Alta Archaeological Consulting.
- Driscoll, D.E. 2010. Protocol for golden eagle occupancy, reproduction, and prey population assessment. American Eagle Research Institute, AZ. 55pp
- Engineering ToolBox, 2003. Adding Decibels. Available at https://www.engineeringtoolbox.com/adding-decibel-d 63.html. Accessed April 2020.
- Environmental Protection Agency (EPA). 1991. Sulfur: Reregistration Eligibility Document (R.E.D.). Available at https://archive.epa.gov/pesticides/reregistration/web. Accessed March 2021.
- Environmental Protection Agency (EPA). 1995. AP 42, Fifth Edition Compilation of Air Pollutant Emissions Factors, Volume 1: Stationary Point and Area Sources – Chapter 13.2 (Miscellaneous Sources; Fugitive Dust Sources). Available at www3.epa.gov/ttn/chief/ap42/ch13/final / c13s02.pdf. Accessed February 2020.
- Environmental Protection Agency (EPA). 2015. Registration Review Interim Decisions; Notice of Availability. Docket identification number: EPA-HQ-OPP-2015-0393. Available

at federalregister.gov. Accessed March 2021.

- Environmental Protection Agency (EPA). 2018. Emission Factors for Greenhouse Gas Inventories. https://www.epa.gov/sites/production/files/2018-03/documents/emission-factors_mar_2018_0.pdf. Accessed May 2020.
- Environmental Protection Agency (EPA). 2018b. Greenhouse Gas Emissions from a Typical Passenger Vehicle; EPA-420-F-18-008. Available at https://nepis.epa.gov.
- Environmental Protection Agency (EPA). 2018c. Biomass Policy Statement: EPA's Treatment of Biogenic Carbon Dioxide (CO2) Emissions from Stationary Sources that Use Forest Biomass for Energy Production. Available at https://www.epa.gov/sites/production/files/ 2018-04/documents/biomass_policy_statement_2018_04_23.pdf. Accessed February 2021.
- Environmental Protection Agency (EPA). 2019. Inventory of U.S. Greenhouse Gas Emissions and Sinks, 1990-2017. Available at https://www.c2es.org/content/u-s-emissions/. Accessed August 2019.
- Enel X North America. 2019. JuiceBlog: *How Long Does it Take to Charge a Tesla*? Available at https://evcharging.enelx.com/resources/blog/577-how-long-does-it-take-to-charge-a-tesla. Accessed February 2021.
- Federal Highway Administration. No date. Construction Noise Handbook. https://www.fhwa.dot.gov/ Environment/noise/construction_noise/handbook/handbook09.cfm.
- Federal Highway Administration. 2006. Multi-Pollutant Emissions Benefits of Transportation Strategies; Final Report: FHWA-HEP-07-004.
- Federal Highway Administration. 2004. Synthesis of Noise Effects on Wildlife Populations; Publication No. FHWA-HEP-06-016.
- Grubb, T. G. 2010. Golden Eagle Indifference to Heli-Skiing and Military Helicopters in Northern Utah. Journal of Wildlife Management 74(6):1275–1285; 2010; DOI: 10.2193/2009-337. Available at https://www.fs.fed.us/rm/pubs_other/rmrs_2010_grubb_t001.pdf
- Hennessy, Stephen P., "Ecological Relationships of Accipiters in Northern Utah With Special Emphasis on the Effects of Human Disturbance" (1978). Available at https://digitalcommons. usu.edu.
- Holland, R.F. Unpublished report 1986. *Preliminary Descriptions of the Terrestrial Plant Communities of California*. State of California, The Resources Agency, Department of Fish and Game, Natural Heritage Division, Sacramento, CA.
- Humboldt County. 1984. Framework Plan. Available at https://humboldtgov.org/DocumentCenter /View/4363/Framework-Plan-Volume-1-PDF.

Humboldt County. 2010. Humboldt County Public Works, County Road Log.

- Humboldt County. 2014. Humboldt County Zoning Regulations, Title III, Division 1. Available at https://humboldtgov.org/
- Humboldt County. 2015. Emergency Operations Plan. Available at https://humboldtgov.org/ DocumentCenter/View/51861/Humboldt-County-Emergency-Operations-Plan-2015. Accessed April 2019.
- Humboldt County. 2015a. Mitigated Negative Declaration for the Humboldt County Commercial Medical Marijuana Land Use Ordinance, 2559.
- Humboldt County. 2015b. Ordinance 2540: Fire Safe Regulations. Humboldt County Code, Title III Division 11. Available at humboldtgov.org/DocumentCenter/View/278/Fire-Safe-Regulations-Ord-No 2540-PDF. Accessed April 2020.
- Humboldt County. 2016. Ordinance 2559: Commercial Cultivation, Processing, Manufacturing and Distribution of Cannabis for Medical Use Inland Land Use Regulation. Humboldt County Code: 314-55.4
- Humboldt County. 2016a. Revised Guidelines for Agricultural Preserves Resolution No.16-144. Available at https://humboldtgov.org/DocumentCenter/View/57195/Certified-resolution-16-144.
- Humboldt County. 2017. Draft EIR for the Amendments to Humboldt County Code Regulating Commercial Cannabis Activities. SCH# 2017042022.
- Humboldt County. 2017a. General Plan; adopted October 23, 2017.
- Humboldt County. 2017b. Onsite Wastewater Treatment System (OWTS) Regulations and Technical Manual.
- Humboldt County. 2017c. Revised Draft EIR for the Humboldt County General Plan. Chapter 3, Geology and Soils. Available at https://humboldtgov.org/DocumentCenter/View/58851/Revised-Draft-Environmental-Impact-Report---Complete-Document-PDF. Accessed April 2019.
- Humboldt County. 2017d. Humboldt County Fire Chiefs' Association Annual Report. Available at https://humboldtgov.org/DocumentCenter/View/83577/2017-Humboldt-County-Fire-Chiefs-Association-Annual-Report-Supervisorial-District-2-PDF
- Humboldt County. 2018. Onsite Wastewater Local Agency Management Program. Available at https://www.waterboards.ca.gov/northcoast/board info/board meetings/02 2018/pdf/5/Hum boldt%20County%20LAMP.pdf. Accessed April 30, 2019.

Humboldt County. 2018a. Ordinance 2599: Commercial Cultivation, Processing, Manufacturing, Distribution, Testing, and Sale of Cannabis for Medicinal or Adult Use for the Areas Outside the Initial Study, Blocksburg Family Farms, LLC. Humboldt County APN: 217-471-001 PLN-12265-CUP

Coastal Zone. Humboldt County Code: 314-55.4

- Humboldt County. 2019. Eel Planning Unit Action Plan. Humboldt County Community Wildfire Protection Plan. Available at https://humboldtgov.org
- Humboldt County. 2019. Samoa Peninsula Wastewater Project, Draft Environmental Impact Report. Available at https://humboldtgov.org/
- Humboldt County. 2019. Streamside Management Areas and Wetlands Ordinance. Humboldt County Code, 314-61.1.
- Humboldt County. 2019. Web GIS. http://webgis.co.humboldt.ca.us/HCEGIS2.0/. Accessed April 2020.
- Keller, E. A. Groundwater Systems Diagram. Environmental Geology, 8th Edition, 2000, Pearson Publishing.
- Lanthier, C., and Angeloff, N. July 2021. A Cultural Resources Investigation of the Nunez Property, Blocksburg, Humboldt County, CA. Archeological Research and Supply Company.
- Lincoln, Kelly. 2019, November 11. Late Last Week, 470 Humboldt Landowners got, 'We See You're-Growing' Letters. Redheaded Blackbelt. Accessed December 2019 from: https://kymkemp.com/ Lewis, 2009)),
- Marijuana Business Daily. 2018, August 6. California County Sends Hundreds of Cease and Desist Letters to Unlicensed Cannabis Farms. Accessed December 2019 from: https://mjbizdaily.com/
- Marzluff, J. M., Et Al. 1997. Spatial Use and Habitat Selection of Golden Eagles in Southwestern Idaho. The Auk 114(4):673-687.
- McLaughlin, R.J., et. al. 2000. Geology of the Cape Mendocino, Eureka, Garberville, and Southwestern Part of the Hayfork 30 x 60 Minute Quadrangles and Adjacent Offshore Area, Northern California. Available at https://pubs.usgs.gov/mf/2000/2336/. Accessed May 13, 2021.
- Moore, M. & Seigel, R., 2006. No place to nest or bask: Effects of human disturbance on the nesting and basking habits of yellow-blotched map turtles (*Graptemys flavimaculata*). Biological Conservation. 130:3, pp386-393. Available at www.sciencedirect.com/science/article/abs/pii/S0006320706000085. Accessed December 2020.
- National Cooperative Soil Survey Soil (NCSS). 2021. Characterization Database. Available at http://ncsslabdatamart.sc.egov.usda.gov/. Accessed Thursday, May 13, 2021
- National Cooperative Soil Survey (NCSS). 2016. Keys to Soil Taxonomy, 12th Edition: Highyork Series. Available at https://soilseries.sc.egov.usda.gov/OSD_Docs/H/HIGHYORK.html. Accessed May 13, 2021.

- National Park Service. 2017. Martin and Fisher. Available at www.nps.gov/redw/learn/nature/fisher and-humboldt-marten.htm.
- National Ready Mix Concrete Association. 2012. Fleet Benchmarking and Costs Survey. Available at www.nrmca.org/operations/Documents/2012FleetSurveyFinalRepot.pdf. Accessed August 2019.
- North Coast Regional Water Quality and Control Board (NCRWQCB). 2016. Waiver of Waste Discharge, Order R1-2015-0023.
- North Coast Unified Air Quality Management District. 1995. Particulate Matter (PM10) Attainment Plan. http://www.ncuaqmd.org/files/NCUAQMD%20Attainment%20Plan%205-95.pdf. Accessed May 2019.
- North Coast Unified Air Quality Management District 2015. Rule 104-Prohibitions. Available at www.ncuaqmd.org/files/rules/reg%201/ Rule %20104.pdf. Accessed May 2019.
- North Coast Unified Air Quality Management District. 2015a. Rule 111-Federal Permitting Requirements for Sources of Greenhouse Gases. Available at www.ncuaqmd.org/files/ rules/reg%201 /Rule% 20111.pdf. Accessed May 2019.
- North Coast Unified Air Quality Management District. 2015b. Rule 110- New Source Review (NSR) and Prevention of Significant Deterioration (PSD). Available at https://ncuaqmd.org/files/rules/ reg%201/Rule%20110.pdf. Accessed November 2, 2021.
- National Resources Conservation Service (NRCS). 2020. Web Soil Survey: Humboldt County, South Part (CA601). Available at https://websoilsurvey.sc.egov.usda.gov/App/WebSoilSurvey.aspx. Accessed May 2021.
- Occupational Safety and Health Administration. No date. Typical sound levels. Available at https://www.osha.gov/SLTC/noisehearingconservation/loud.html. Accessed May 2019.
- Pagel, J.E., D.M. Whittington, and G.T. Allen. 2010. Interim Golden Eagle Technical Guidance: inventory and monitoring protocols; and other recommendations in support of eagle management and permit issuance. Division of Migratory Bird Management, US Fish and Wildlife Service. 26pp.
- Palmer, K., et. al. (2018). Performance Analysis of a Biomass Gasifier Genset at Varying Operating Conditions. Applied Engineering in Agriculture. 34. 135-143. 10.13031/aea.12414.
- Powell, R. A., Buskirk, S. W. and Zielinski, W. J. 2003. Fishers and Martens. In Wild Mammals of North America: Biology, Management, and Conservation. Editors: G.A. Feldhamer, B.C. Thompson and J. A. Chapman. The John Hopkins University Press.

Reese, D. A., Welsh, H. H. 1998. Habitat use by western pond turtles in the Trinity River, California. Journal of Wildlife Management 62(3): 842-853)

Rosenberg, et. al. 2009. Conservation Assessment of the Western Pond Turtle in Oregon.

- Schneider, Ruth. 2019. Humboldt County unemployment up by nearly 9% in July. *Times Standard*. Accessed December 2019 from: https://www.times-standard.com/2019/08/16/humboldt-countyunemployment-up-by-nearly-9-in-july/
- Shuford, W. D., and Gardali, T., (Editors). 2008. California Bird Species of Special Concern: A ranked assessment of species, subspecies, and distinct populations of birds of immediate conservation concern in California. Studies of Western Birds 1. Western Field Ornithologists, Camarillo, California, and California Department of Fish and Game, Sacramento.
- State Water Resources Control Board (SWRCB). 2015. General Waste Discharge Requirements for Composting Operations (WQ 2015-0121-DWQ). Available at www.waterboards.ca.gov.
- State Water Resources Control Board (SWRCB. 2019. General Waste Discharge Requirements and Waiver of Waste Discharge Requirements for Discharges of Waste Associated with Cannabis Cultivation Activities (WQ- 2019-0001-DWQ). Available at https://www.waterboards.ca.gov/
- Stone, Katharine R. 2013. Accipiter gentilis. In: Fire Effects Information System, [Online]. U.S. Department of Agriculture, Forest Service, Rocky Mountain Research Station, Fire Sciences Laboratory. Available: www.fs.fed.us/database/feis/animals/bird/acge/all.html
- Thelander, C. G. 1974. Nesting territory utilization by golden eagles (Aquila chrysaetos) in California during 1974. Calif. Dept. Fish and Game, Sacramento
- United States Census Bureau. 2010. Quick Facts: Humboldt County California. Available at https://www.census.gov/quickfacts/humboldtcountycalifornia. Accessed May 2019.
- United States Department of Agriculture (USDA). 2006. Migratory Bird Responses to Grazing. Wetlands Reserve Program Grassland Workgroup Report. Available at https://directives .sc.egov.usda.gov/OpenNonWebContent.aspx?content=18514.wba
- United States Department of Agriculture, Forest Service (USDA FS). 2018. Wildfire Hazard Potential for the conterminous United States. Rocky Mountain Research Lab. Available at www.firelab.org /project/wildfire-hazard-potential
- United State Department of Energy. December 2018. Average Fuel Economy of Major Vehicle Categories. https://afdc.energy.gov/data/10310. Accessed Aug 29, 2019

United State Department of Energy. 2020. Federal Water Use Indices. Available at www.energy. Initial Study, Blocksburg Family Farms, LLC. Humboldt County APN: 217-471-001 PLN-12265-CUP gov/eere/femp/federal-water-use-indices. Accessed March 2020.

- United States Department of Housing and Urban Development. (2009). Noise Guidebook. Available at www.hudexchange.info/resource/313/hud-noise-guidebook/
- United States Department of Transportation. 2017. Construction Noise Handbook. Available at https://www.fhwa.dot.gov/Environment/noise/construction_noise/handbook/handbook09.cfm Accessed 12/10/18
- United States Department of Transportation. 2000. Road Function classification. Available at https://safety.fhwa.dot.gov/speedmgt/data_facts/docs/rd_func_class_1_42.pdf
- United States Fish and Wildlife Service (USFWS). 2006. Estimating the Effects of Auditory and Visual Disturbance to Northern Spotted Owls and Marbled Murrelets in Northwestern California. https://www.fws.gov
- United States Fish and Wildlife Service (USFWS). 2010. Interim Golden Eagle Inventory and Monitoring Protocols; and Other Recommendations.
- United States Fish and Wildlife Service (USFWS). (Revised) 2012. Protocol for Surveying Proposed Management Activities That May Impact Northern Spotted Owls.
- United States Geological Society. 2019. Earthquakes Hazards Program [interactive map]. Available at https://earthquake.usgs.gov/earthquakes/search/. Accessed May 2020.
- United States Geological Society. 2019a. Soil Type and Shaking Hazard in the San Francisco Bay Area. Available at https://earthquake.usgs.gov/hazards/urban/sfbay/soiltype/. Accessed April 2019.
- USA.com. 2020. Blocksburg Weather: Monthly Average Temperature. Available at http://www.usa.com /blocksburg-ca-weather.htm. Accessed June 2020.
- Xerces Society. Oct 2018. A Petition to the State of California Fish and Game Commission to List: the crotch bumble bee, franklin's bumble bee, suckley cuckoo bumble bee, and western bumble bee as endangered under the California endangered species act.
- Yonkofski, C. M. R. 2018 Water Application for Dust Control in the Central Plateau: Impacts, Alternatives, and Work Strategies. Pacific Northwest national Laboratory. Prepared for the U.S. Department of Energy.

8. Appendices