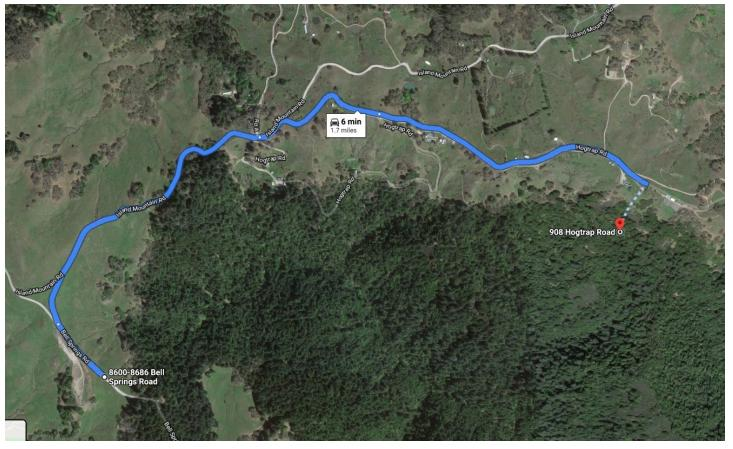
## DocuSign Envelope ID: 11981901-F7FB-409E-B407-5ADB37F1F256 HUIVIBULDI CUUNIY DEPARTMENT OF PUBLIC WORKS ROAD EVALUATION REPORT

PART A: Part A may be completed by the applicant		
Applicant Nam	HOGTRAP FARMS AP	<sub>N:</sub> 218-071-003
Planning & Building Department Case/File No.: 13336		
Road Name: HOG TRAP ROAD (complete a separate form for each road)		
From Road (Cross street): ISLAND MOUNTAIN ROAD - STATE ROAD #8A020		
To Road (Cro	ss street): SUBJECT PARCEL	
Length of roa	d segment: 0.9	Date Inspected: 7/12/20
Road is maintained by: County Other PRIVATE		
(State, Forest Service, National Park, State Park, BLM, Private, Tribal, etc) Check one of the following:		
Box 1	The entire road segment is developed to Category 4 road standards (20 feet wide) or better. If checked, then the road is adequate for the proposed use without further review by the applicant.	
Box 2 🗸	The entire road segment is developed to the equivalent of a road category 4 standard. If checked, then the road is adequate for the proposed use without further review by the applicant.	
	An equivalent road category 4 standard is defined as a roadway that is generally 20 feet in width, but has pinch points which narrow the road. Pinch points include, but are not limited to, one-lane bridges, trees, large rock outcroppings, culverts, etc. Pinch points must provide visibility where a driver can see oncoming vehicles through the pinch point which allows the oncoming vehicle to stop and wait in a 20 foot wide section of the road for the other vehicle to pass.	
Box 3	The entire road segment is not developed to the equivalent of road category 4 or better. The road may or may not be able to accommodate the proposed use and further evaluation is necessary. Part B is to be completed by a Civil Engineer licensed by the State of California.	
	ts in PART A are true and correct and have been made be road. A map showing the location and limits of the road by	
	JOSEPH CIPPLANO	7/17/2020
Signature	E82D371514194C8	Date
JOSEPH	I CIPRIANO	
Name Printed		

Important: Read the instructions before using this form. If you have questions, please call the Dept. of Public Works Land Use Division at 707.445.7205.

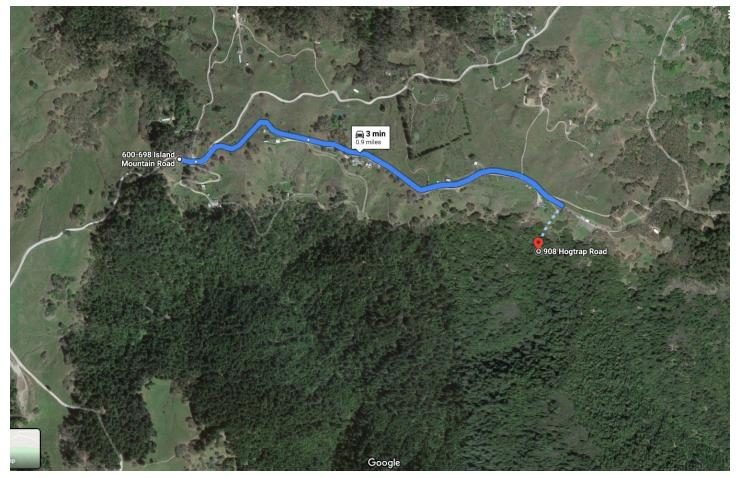
CRIMEA 218-071-003

Project Parcel is accessed via Bell Springs Road (County maintained) to Island Mountain Road (County Maintained) to Hogtrap Road (private) - approx 0.9 miles along private road to project site




Access route overview from Bell Springs Road


## CRIMEA 218-071-003




Private road segment - Hog Trap Road approx 0.9 miles



HOGTRAP ROAD X ISLAND MOUNTAIN



APPROX 0.5 MI DOWN HOGTRAP ROAD



AT PARCEL ENTRY