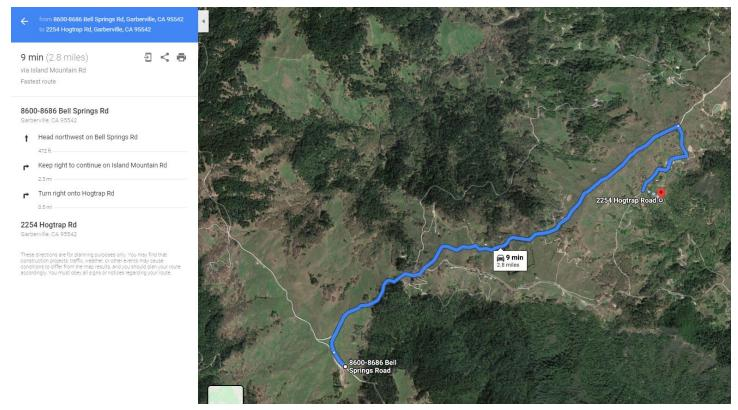
DocuSign Envelope ID: 32B33915-692D-4C18-948D-41BD4EF1D71B HUIVIBULDI CUUNIY DEPARTMENT OF PUBLIC WORKS ROAD EVALUATION REPORT

PART A: Part A may be completed by the applicant		
Applicant Nar	ne: FINMARK	APN: 218-081-006
Planning & E	Building Department Case/File No.: 133	367
Road Name:	HOG TRAP ROAD	(complete a separate form for each road)
From Road (Cross street): ISLAND MOUNTAIN ROAD -	STATE ROAD #8A020
To Road (Cro	oss street): SUBJECT PARC	CEL
Length of roa	ad segment: 0.5	miles Date Inspected: 7/12/20
Road is main	mained by. County Voller	IVATE
Check one of	(State, Forest Servior f the following:	ce, National Park, State Park, BLM, Private, Tribal, etc)
Box 1 🗌	The entire road segment is developed to Category 4 road standards (20 feet wide) or better. If checked, then the road is adequate for the proposed use without further review by the applicant.	
Box 2 🔽	The entire road segment is developed to the equivalent of a road category 4 standard. If chec then the road is adequate for the proposed use without further review by the applicant.	
	An equivalent road category 4 standard is defined as a roadway that is generally 20 feet in width, but has pinch points which narrow the road. Pinch points include, but are not limited to one-lane bridges, trees, large rock outcroppings, culverts, etc. Pinch points must provide visibility where a driver can see oncoming vehicles through the pinch point which allows the oncoming vehicle to stop and wait in a 20 foot wide section of the road for the other vehicle to pass.	
Box 3	The entire road segment is not developed to the equivalent of road category 4 or better. The roamay or may not be able to accommodate the proposed use and further evaluation is necessary. Part B is to be completed by a Civil Engineer licensed by the State of California.	
		e been made by me after personally inspecting and its of the road being evaluated in PART A is attached.
	DocuSigned by:	7/17/2020
Signature MARK F	Mark Fintey A26C972E38E842C	Date
Name Printed		

Important: Read the instructions before using this form. If you have questions, please call the Dept. of Public Works Land Use Division at 707.445.7205.

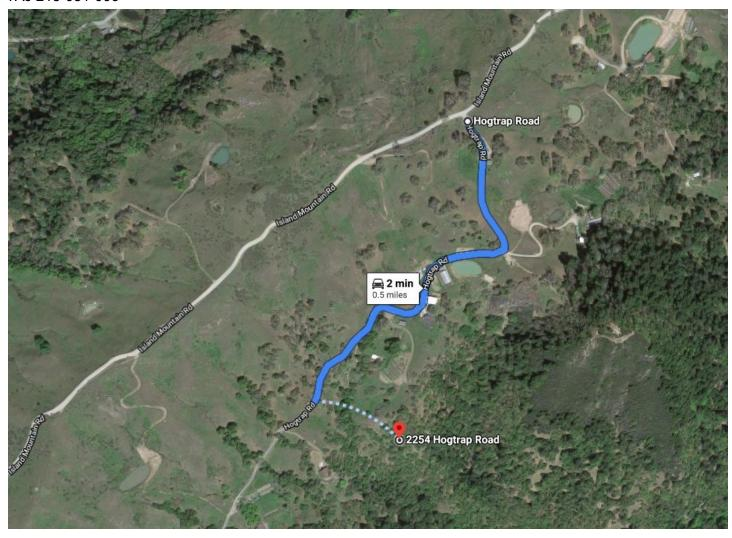
TAJ 218-081-006

Project Parcel is accessed via Bell Springs Road (County maintained) to Island Mountain Road (County Maintained) to Hogtrap Road (private) - approx 0.5 miles along private road to project site




Access route overview from Bell Springs Road


TAJ 218-081-006




Private road segment - Hog Trap Road approx 0.5 miles



ENTRY AT INTERSECTION HOGTRAP ROAD X ISLAND MOUNTAIN ROAD



APPROX 0.3 MI ALONG ACCESS ROAD



AT PARCEL ENTRY